







Key Intersections
Paul Bunyan Dr. and 1st St.

Sledding Area

Open Water/Cleared Ice

Trucks/Cars Roads
Snowmobile Roads

Pedestrian Crossing

**Analysis Map** 

Paul Bunyan Dr. and 2nd St.
Exit for the waterfront and Paul and Babe

Paul Bunyan Dr. and 5th St.
Entry to the North waterfront

### Continuation of Paul Bunyan Bike Trail

Library Park. Use materials of existing bike path to create a continuous path

Connection to the Lake and River

Missing close/direct pedestrian access Create connection to Mississippi River by events. Add/Improve the docks near Paul and

Food Booths, Open Space, Lake Access

Stage/Pavilion, Vegetation

**Special Events** 

Move to incorporate into the final design. Turn Pamida into the Science Center.

**Shoreline Stabilization** Scale for Seating. Protects against Ice Heave

**Ground Cover Shoreline** 

Keep Geese out of the park. Protects against Ice heave

Winter Event Lake Use

Boot Hockey, Broomball

Entry to the waterfront and Paul and Babe

Woody Plant Shoreline
Already in place in areas of the site

### **Use in Every Season**

Expand for winter use. Lake/Special event Viewing in


spring and summer

Snowball Park

Special Interest Buildings

Program
















## References

lmage 1, 4, 11, 18, 20, 21, 28, 29, 30, 31, 32, 33, 34, 35, 36, 37, 38, 39, 40, 41, 42, 43, 44, 45, 46, 47, 48, 49, 50, 53, 54, 55, 56, 57, 58, 59, 60, 61, 62, 63, 64, 65, 66, 70, 71, 72, 73, 74, 75: Megann Long Voelkner

Image 2, 3: Based off information from Google Earth

Image 5, 6, 7, 8, 9, 10, 12, 13, 14, 15, 23, 24, 25, 26, 27: Photographs by Megann Long Voelkner

Image 16: www.brianandkellyschultz.com

Image 17: www.bcac.wordpress.com

Image 19: Information from http://www.climate-charts.com/USA-Stations/MN/MR210643.php

Image 22: www. gsetasmania2012.blogspot.com

Image 51: www.stampedconcretebuffalony.com

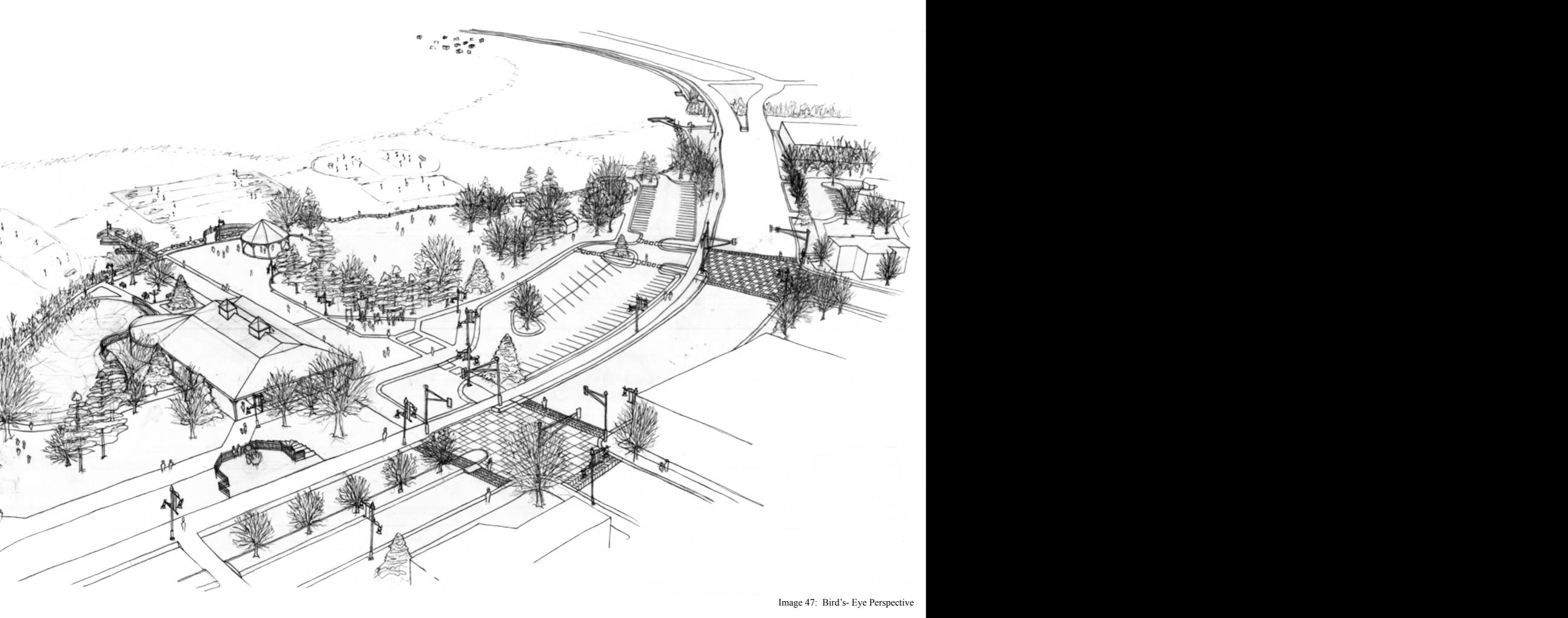
Image 52: www.paragonpavers.tripod.com

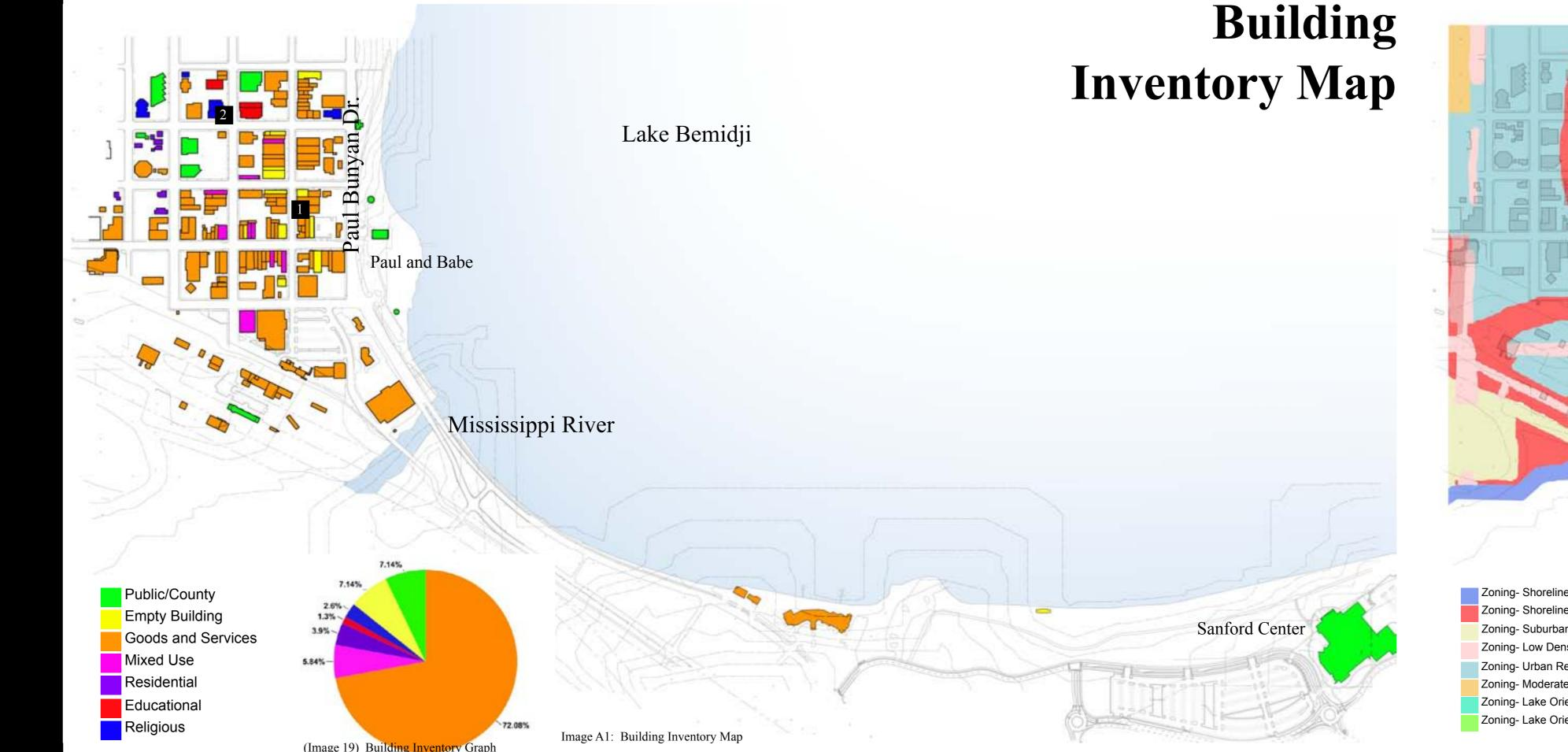
Image 67: www.royoled.en.made-in-china.com

Image 68: www.tootoo.com

Image 69: www.santatheclaus.com

Image 76: All the Plant images have the website referenced directly beneath the plant's name







# **Areas of Interest** Inventory Map Lake Bemidji Landmarks in Bemidji Sculpture Walk Buildings of Interest

Image A5: Pamida and Parking Lot

## Pamida

Ground

disrespectf

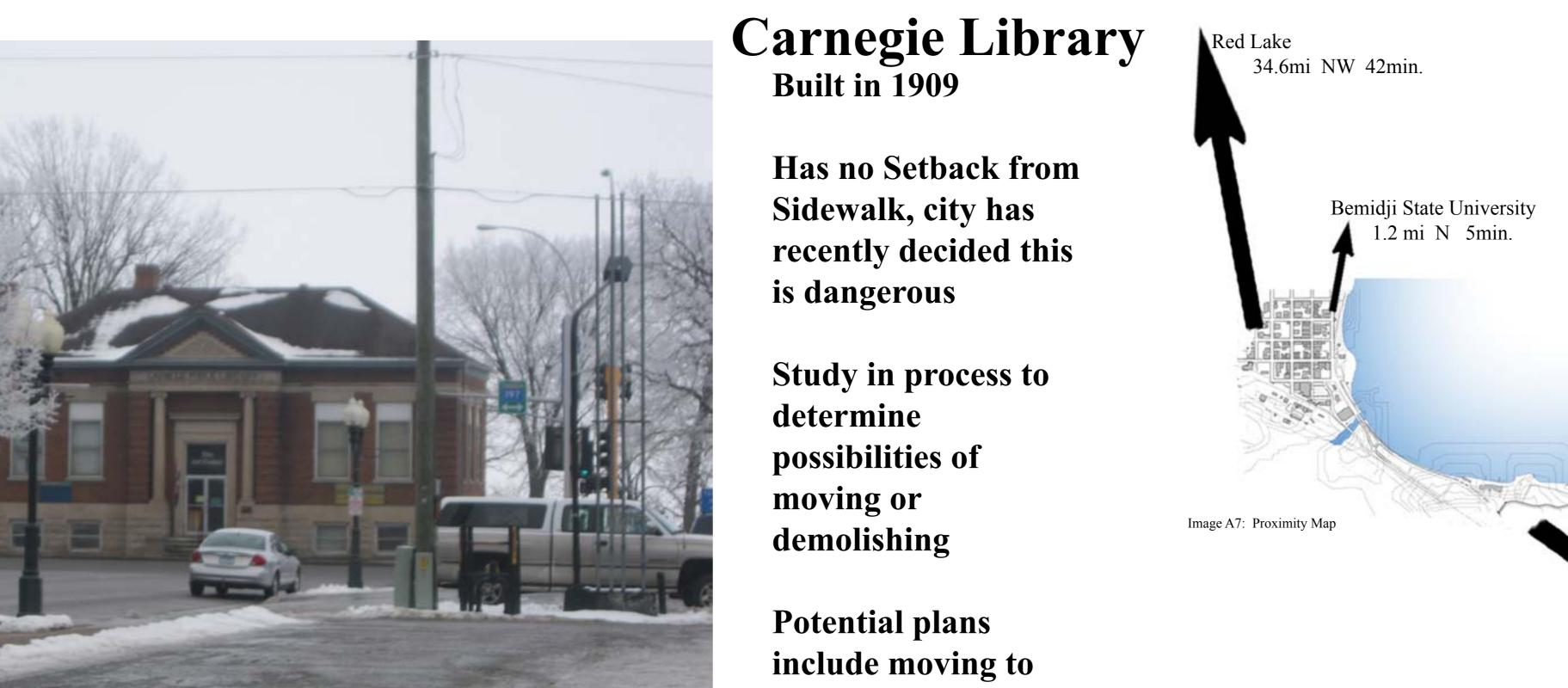
**Built on an Indian** and Settlers Burial

**Exact Location of** original trading post

Controversy over

Image A6: Carnegie Library

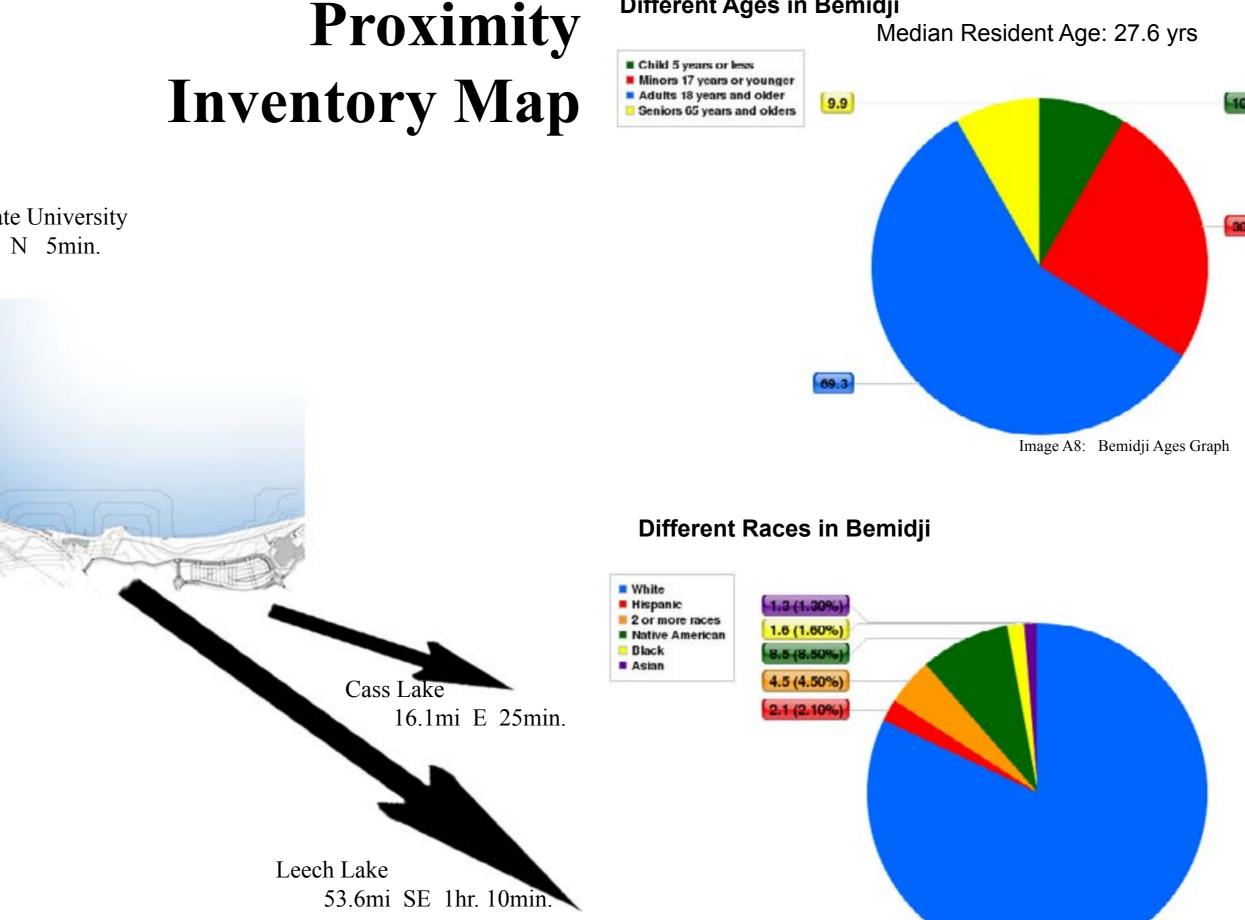
Science Center wants to use and create an path under the bridge to connect to



Bunyan Dr.

Image A7: Proximity Map

end of library park or changing Paul





Open

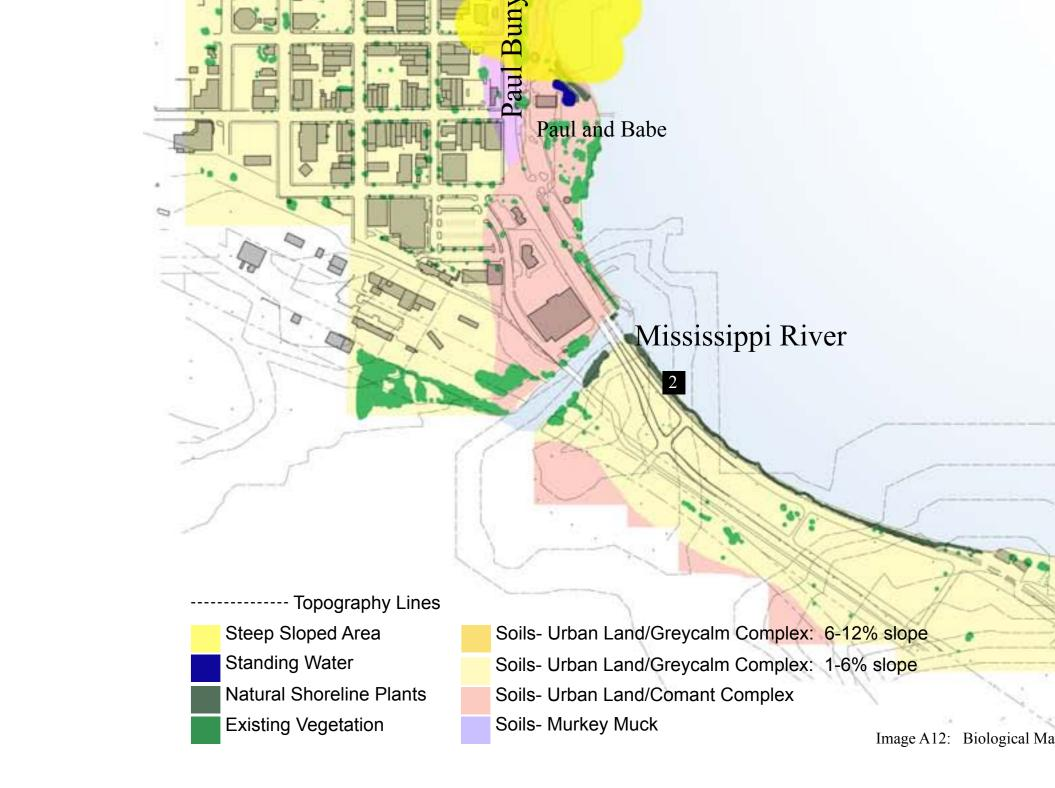
Baakaakosin

'dditional Parking on the Lake

**Connection to Native** 

# Culture

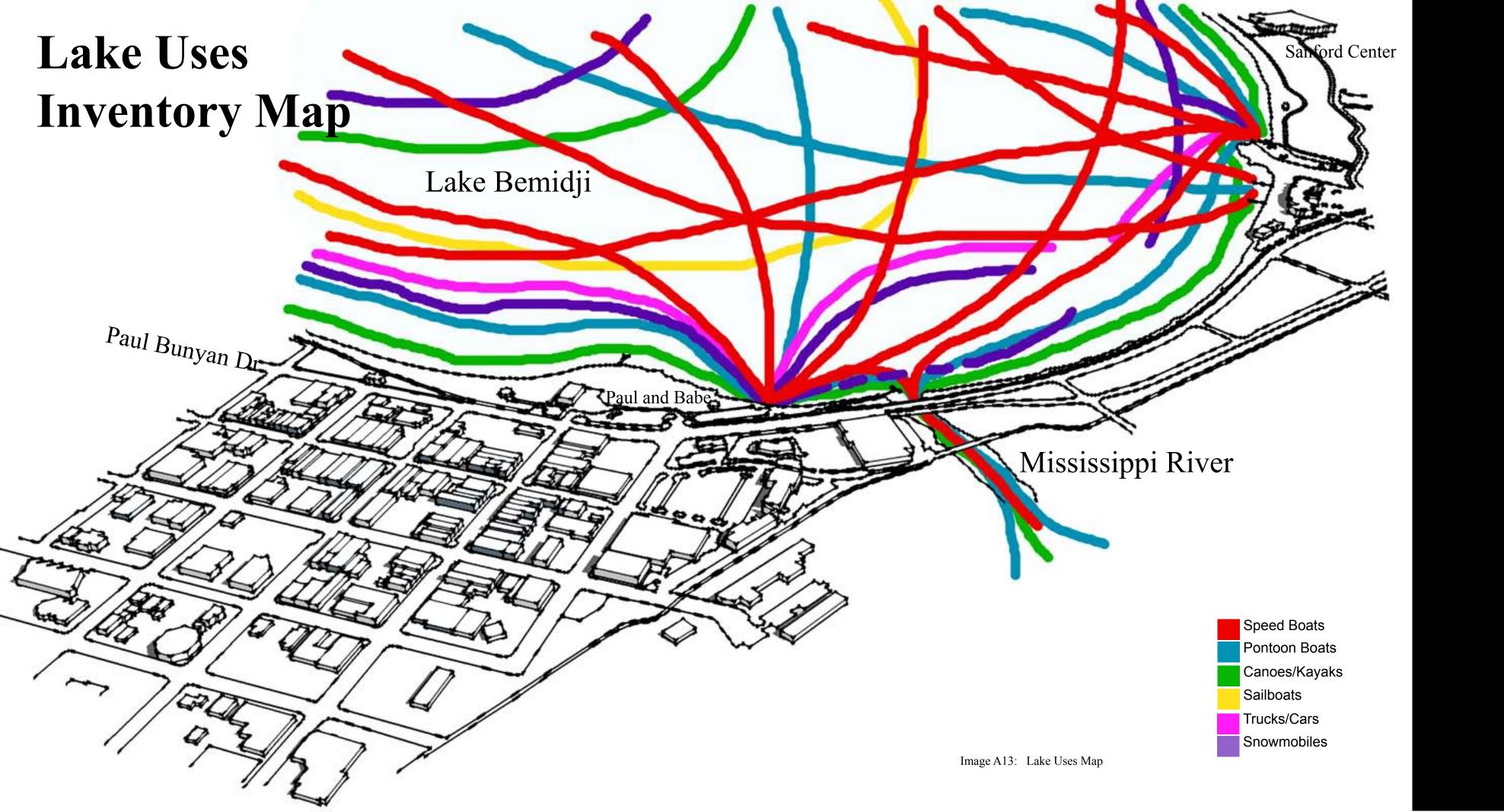
Dual language signs in Ojibwe to celebrate the culture and support a dying language



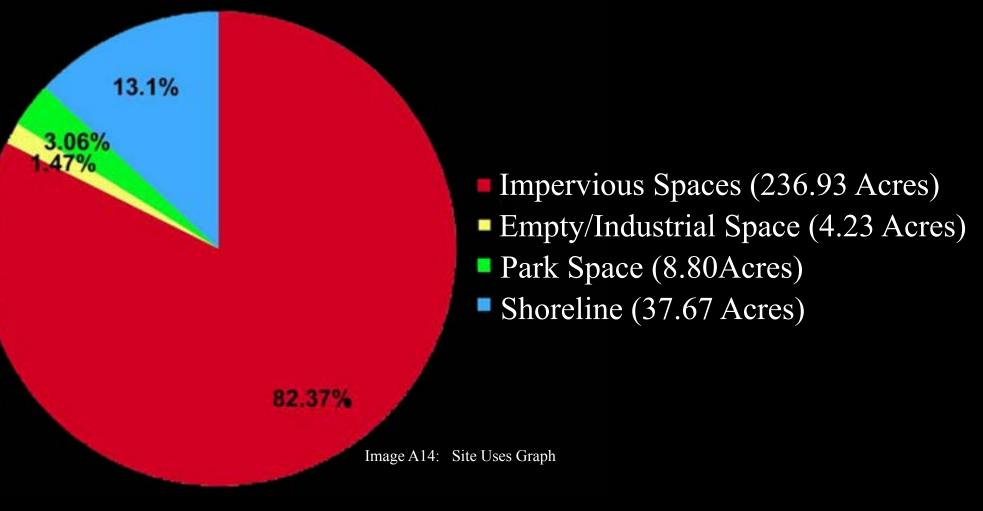
Lake Bemidji

Biological

Inventory Map



## 287.63 Acres



4.84 Miles of Road

2.34 Miles of Trails

1.90 Miles of Lakeshore

# Appendix References

Image A 1, 2, 4, 12, 13, 14: Created by Megann Long Voelkner. Based off of maps and experiences

Image A3: Based off Information from the City Of Bemidji

Image A 5, 6, 10, 11: Photographs by Megann Long Voelkner

Image A7: Based off of Google Maps

Image A8: Information from http://www.city-data.com/city/Bemidji-Minnesota.html

Image A9: Information from http://www.city-data.com/city/Bemidji-Minnesota.html