

# Fargo-Moorhead Flood Risk Management Project Final Supplemental Environmental Impact Statement

11/12/2018

Volume 1 (of 2) EIS and Figures

Page Intentionally Left Blank November 2018

#### COVER SHEET

Final Supplemental Environmental Impact Statement Fargo-Moorhead Flood Risk Management Project

The Minnesota Department of Natural Resources (DNR) has prepared the Final Supplemental Environmental Impact Statement (FSEIS) to evaluate a new alternative to the previously-proposed Project in accordance with the Minnesota Environmental Policy Act, Minnesota Statutes 2008, section 116D.

#### **Abstract:**

The previously-proposed Fargo-Moorhead Flood Risk Management Project was denied in October 2016. The proposer has developed a new alternative, called Plan B, which was not evaluated in the Final EIS and therefore requires by state law the preparation of a Supplemental Environmental Impact Statement (SEIS).

The Project is located in four counties: Cass and Richland Counties, North Dakota, and Clay and Wilkin Counties, Minnesota. The FSEIS evaluates and discloses potential environmental and socioeconomic impacts and proposed mitigations for Plan B and the No Action Alternative (with Emergency Measures). Examples of information on topics contained in the EIS includes, among others, aquatic resources, Project hydrology, wetlands, cultural resources, agricultural impacts, land use, and Federal Emergency Management Agency (FEMA) regulations associated with the Project. The EIS also includes a cumulative potential effects analysis for impacts of the Project plus other area projects, a comparison of alternatives, and additional recommended mitigation. Intended as a full-disclosure document, the EIS does not recommend a final decision or alternative, but does provide valuable information to decision-makers for permitting and land use. Decisions about whether to proceed with the Project can only be made following completion of an EIS and, for the State of Minnesota, will involve a decision for a dam safety and work in public waters permit.

#### **Public comment submittal:**

Public comments will be accepted on the adequacy of the Final SEIS starting November 14, 2018 and ending November 29, 2018 at 4:30 PM. Comments submitted on the Final SEIS will become part of the official record and as such, may be made available to the public. Comments and submittals will not be edited to remove any identifying or contact information; therefore, the DNR cautions against using any information that should not be publicly disclosed. Both mailed and emailed submittals will be accepted.

Email submittals should be directed to <a href="mailto:environmentalrev.dnr@state.mn.us">environmentalrev.dnr@state.mn.us</a> and should include "Fargo-Moorhead" in the subject line. Please include a full name and post/e-mail address.

Mailed or faxed submittals should be directed to:

Jill Townley
EIS Project Manager
DNR Division of Ecological and Water Resources
Environmental Review Unit
500 Lafayette Road, Box 25
St. Paul, MN 55155-4025

Fax: 651-296-1811

#### For additional information:

#### Responsible Government Unit (RGU):

Minnesota Department of Natural Resources (DNR)

#### **Project Proposer:**

Fargo-Moorhead Diversion Authority (Diversion Authority) 211 Ninth Street South Box 2806 Fargo, ND 58108-2806

#### **DNR Contact:**

Jill Townley
EIS Project Manager
DNR Division of Ecological and Water Resources
Environmental Review Unit
500 Lafayette Road, Box 25
St. Paul, MN 55155-4025
651-259-5168
Jill.Townley@state.mn.us

#### **Diversion Authority Contact:**

Robert A. Zimmerman, Ph.D., P.E.
City Engineer
City of Moorhead
PO Box 779
Moorhead, MN 56561-0779
218-299-5383
bob.zimmerman@ci.moorhead.mn.us

#### Approved for issuance:

November 12, 2018
Date

Jill Townley

EIS Project Manager

Minnesota Department of Natural Resources

## **NOTES TO READERS**

Final Supplemental Environmental Impact Statement (SEIS)
Fargo-Moorhead Flood Risk Management Project

Thank you for taking time to review the Fargo-Moorhead Flood Risk Management Project Final SEIS. We acknowledge the complexity of the Project and length and vastness of information contained within this document and the companion information found in the 2016 Final EIS. To help you in your review of the Final SEIS, we have included information below about major changes made to the SEIS since the Draft SEIS was released in August 2018 as well as any new additional information that should be noted. Major changes were made primarily in response to Draft SEIS public comments received and to meet the requirements of Minnesota Rules for environmental review. This is not an exhaustive list that identifies all changes made to the SEIS. The DNR encourages reviewers to review sections of interest in the Final EIS for revised or added text.

#### **Major Changes**

- Executive Summary and FSEIS: Updated the "Issues and Areas of Controversy" in accordance with Minnesota Rules part 4410.2300 that identifies minimum EIS content requirements. DNR identified areas of controversy and issues based on public comments received in EIS Scoping, the 2016 Final EIS, SEIS Scoping and the Draft SEIS.
- Executive Summary was updated, as applicable, based on the below changes to the main document.
- Chapter 1—no changes.
- Chapter 2—Updated to include a revised description of proposed project operations.
- Chapter 3, Sections 3.1 and 3.2—no changes.
- Chapter 3, Section 3.3—FEMA Regulations; includes a slightly clarified description of the USACE Zone 5
  Takings Analysis.
- Chapter 3, Section 3.4—Wetlands; includes corrected wetland impact acreages and data sources.
- Chapter 3, Section 3.5—Aquatic and Terrestrial Resources; includes additional and expanded
  descriptions of anticipated impacts due to construction and operation, as well as new considerations
  and recommendations for mitigation and monitoring.
- Chapter 3, Section 3.6—Cultural; no changes.
- Chapter 3, Section 3.7—Infrastructure; includes an expanded description of staging area drainage.
- Chapter 3, Section 3.8—Land Use Plans and Regulations; includes many updates based on comments
  received during the Draft SEIS comment period; particularly from the City of Horace, Buffalo-Red River
  Water District and Wilkin County, as well as considerations regarding the North Dakota State Water
  Commission's authority.
- Chapter 3, Section-3.9—Dam Safety and Public Waters Regulations; includes updated floodplain acreages.
- Chapter 3, Section 3.10—Socioeconomics, includes additional potential impacts to the City of Horace and St. Benedict's Church, and a slightly clarified description of the USACE Zone 5 Takings Analysis.
- Chapter 4—Cumulative Potential Effects; no changes.
- Chapter 5—Comparison of Alternatives, includes updates to reflect changes made in Chapter 3.

- Chapter 6 Proposed and Recommended Mitigation, includes the updated recommendation to include Wolverton Creek in monitoring efforts. A new written section was added at the end of the chapter that discusses recommended environmental and land use mitigations.
- Chapter 7—Consultation and Coordination, updated to reflect Draft EIS public comment period.
- Chapter 8—no changes.
- Appendix A was replaced with Responses to Comments Received on the Draft SEIS. Some commenters are instructed to reference the updated Appendix B (Alternatives Screening Report)
- Appendix B (Alternatives Screening Report); includes a new section at the end that discusses reconsideration of Alternatives 30 and 31.
- Appendices C-H; no changes.

#### **Other Information**

 Project cost estimates are constantly being updated; therefore, the cost estimates listed in this SEIS do not reflect the most recent cost estimates announced by the USACE and Diversion Authority in April 2016.

## **Issues and Areas of Controversy**

In consideration of factors that led to DNR denial of the permit application for the previously proposed project, revisions to the project contained in Plan B, and public comments received on the Draft SEIS, DNR has identified the following issues and areas of controversy:

- Environmental Mitigation
- Land Use Regulation and Plan Compatibility
- Flood Risk Transfer
- Project Purpose
- Takings Analysis

The DNR will consider how these areas of controversy relate to Minnesota Laws and Rules for applications to construct a high hazard dam and work in public waters. Each of these areas are summarized below.

#### **Environmental Mitigation**

The DNR, Diversion Authority (DA) and the U.S. Army Corps of Engineers (USACE) disagree on the extent of Plan B impact on the Red River stream ecology. The USACE perspective appears to be an accounting of individual impacts or measurements that can be translated into potential impacts. These impacts are categorized as follows:

- Wetland
- Floodplain
- Riparian Forest
- Aquatic habitat footprint loss
- Fish passage at high velocities at control structures and culvert during project operations
- Potential geomorphological impacts

Current mitigation proposed by the Diversion Authority/USACE includes replacement of wetland and riparian forest as well as mitigation from aquatic habitat footprint loss. Potential geomorphological impacts are proposed to be monitored as part of the Adaptive Management and Monitoring Plan (AMMP) and mitigated if monitoring determines a need. Mitigation of fish passage and biological connectivity is the subject of ongoing conversations about the level of impact and needed mitigation. There are no proposals to address the loss of floodplain.

The DNR is concerned that construction of the southern embankment, control structures, and project operations would result in significant impacts to the Red River ecosystem that are not fully accounted for when only considering the individual impacts. River ecology systems are complex interrelationships that depend on each other to provide for a properly operating system. Footprint Construction and component footprint impacts combined with loss of floodplain, floodplain resources (e.g., nutrients, vegetation, etc.), impediments to fish passage and potential geomorphological impacts would combine to create a river ecosystem impact that is larger than the sum of the individual impacts. The DNR acknowledges that the ability to predict the actual extent of these impacts is limited and that a full understanding can only be attained through post-project monitoring.

Project mitigation needs to account for the uncertainty associated with the impact predictions. Mitigation for wetland impacts from the project would occur through independent authorities and would not be specifically required as part of the DNR dam safety/public water works permit. The remaining impacts to the Red River and Wolverton Creek ecosystem would require mitigation under DNR's dam safety/public water works permit. The mitigation package that DNR believes is appropriate consists of a river restoration project on the Lower Otter

Tail River and construction of a rock ramp at Drayton Dam to allow fish passage. The Diversion Authority/USACE assert that constructing fish passage at Drayton Dam would allow for much more fish passage than the Project would likely prevent, and thus; requiring Drayton Dam fish passage would be more mitigation than is needed. The extent of the difference in fish passage impact to mitigation provided by Drayton Dam is undetermined. DNR asserts that the additional mitigation that may be provided by Drayton Dam fish passage is warranted to address both the larger ecological system impact of the proposed project (including loss of floodplain) and the uncertainty associated with biological connectivity impacts.

To mitigate for aquatic footprint impacts, the DA/USACE have proposed using creating aquatic habitat within the channels constructed through the control structures. Due to the limited ability of these constructed channels to recreate natural processes, and the up and downstream impacts associated with them, DNR disagrees that this is an appropriate mitigation proposal. DNR recommends off-site mitigation for aquatic footprint impacts.

There have been many environmental mitigation options discussed and considered, but the USACE's current version of the Adaptive Management and Monitoring Plan (Appendix G) for Plan B does not contain sufficient mitigation commitments that would address potentially significant impacts from the Project.

#### Land Use Regulation and Plan Compatibility

Several local governmental units have identified issues with Plan B that have the potential to be inconsistent with ordinances and/or land use and water plans. The issues identified by these jurisdictions include regulation of large surface water impoundments, flood stage increases, loss of agricultural land, loss of economic development opportunity, water quality, floodplain management, project development, and education/outreach. See FSEIS Section 3.8 for more information on these topics.

The Diversion Authority advocates that the issues identified by local government units have been improved under Plan B as opposed to the previously proposed project that was denied by DNR. The Diversion Authority also advocates that Plan B has overriding benefits to the region that should allow state and federal government units to supersede local regulations.

The DNR will consider these potential incompatibilities while reviewing the dam safety/public water works application. In addition to specific requirements for local plan consistency, the DNR also must consider what is in the public's greatest interest as part of a decision on the application.

#### Flood Risk Transfer

Flood risk transfer is a general term that is used as part of project evaluation to identify the reduction of flood risk that is proposed for the Fargo-Moorhead area and the associated flood risk increases that would occur outside the Fargo-Moorhead area. This risk transfer would be most significant south of Fargo. The area south of Fargo, which does not currently have development, or is sparsely developed, would experience a reduction of flood risk, whereas the staging area upstream of the proposed southern embankment. The, much of which does not currently flood, would experience increases of flood risk. However, there are significant areas within the staging area that have existing flood risk that would see increased depth and duration of inundation because of project operation. That said, the transfer of flood risk to areas that previously had no flood risk is viewed, by many individuals and communities, as an unfair trade-off and the most egregious aspect of the Project.

#### **Project Purpose**

There has been significant controversy around the project purpose of Plan B. Federal environmental review documents have not contained a consistent project purpose. Additionally, DNR's evaluation and screening of project alternatives has been criticized for relying on a project purpose that is too narrow and exclusive. In

response to this criticism, DNR assessed alternatives based their ability to provide Federal Emergency Management Association (FEMA) accreditation for the 100-year flood event to the Fargo-Moorhead area. This is only one of three project purpose components provided by the Diversion Authority. Receiving 100-year flood accreditation would relieve the protected area from National Flood Insurance Program (NFIP) requirements, thus, significantly reducing insurance costs for existing and future development. DNR received many public comments in response to the Draft SEIS that supported the Project or encouraged DNR approval of the Project based on the significant economic relief that the Project would provide to development required to have flood insurance. Many of these public comments were submitted by realtors or other development interests whose mission or business would likely benefit from reduced insurance costs. The criticism of this support advocates that individual developments should account for flood insurance costs rather than using public taxes to support those developments.

#### **Takings Analysis**

Plan B structure mitigation identifies that structures outside the revision reach, but within the upstream mitigation area would only receive mitigation if the USACE takings analysis identified an impact. The federal takings analysis proposed by the USACE does not comply with Minnesota's takings law. Because Plan B is not a federal project, the local sponsor's would be required to comply with Minnesota's takings law for those structures within Minnesota.

## **Table of Contents Summary**

#### **VOLUME 1**

**Cover Sheet** 

Notes to Reader and Major Changes

Issues and Areas of Controversy

**Table of Contents** 

List of Tables

List of Illustrations

List of Figures

List of Appendices

Acronyms

Definitions

**Executive Summary** 

- 1.0 Introduction
- 2.0 Plan B and Alternatives
- 3.0 Affected Environment and Environmental Consequences
- 4.0 Cumulative Potential Effects
- 5.0 Comparison of Alternatives
- 6.0 Proposed and Recommended Mitigation and Monitoring
- 7.0 Consultation and Coordination
- 8.0 List of Preparers
- 9.0 References

**Figures** 

#### **VOLUME 2**

ADA Disclaimer

Appendices A-H

## **Table of Contents**

| DEFI | NITIONS | FOR TERM  | IS AS USED    | IN THIS ENVIRONMENTAL IMPACT STATEMENT                | XI      |      |
|------|---------|-----------|---------------|---|---------|------|
| 1.0  | INTRO   | DUCTION   |               |   | 1-1     |      |
|      | 1.1     | Project   | background    | d   | 1-1     |      |
|      | 1.2     | Need F    | or a State of | f Minnesota Supplemental Environmental Impact Statem  | ent1-2  |      |
|      | 1.3     | SEIS pro  | ocess, scope  | e and timeline  | 1-4     |      |
|      |         | 1.3.1     | Process       |   | 1-4     |      |
|      |         | 1.3.2     | Scope         |   | 1-5     |      |
|      |         | 1.3.3     | Timeline.     |   | 1-6     |      |
|      | 1.4     |           |               |   |         |      |
|      | 1.5     | Govern    | ment Appro    | ovals and Federal Regulatory Program and Law Requirem | ents1-7 |      |
| 2.0  | PLAN I  | B AND ALT | TERNATIVES    |   | 2-1     |      |
|      | 2.1     | Plan B (  | Overview      |   | 2-1     |      |
|      |         | 2.1.1     | Detailed      | Project Description                                   | 2-2     |      |
|      |         |           | 2.1.1.1       | Dam   |         | 2-2  |
|      |         |           | 2.1.1.2       | Red River and Wild Rice River Control Structures      |         | 2-4  |
|      |         |           | 2.1.1.3       | Connecting Channel                                    |         | 2-4  |
|      |         |           | 2.1.1.4       | Diversion Inlet Control Structure                     |         | 2-4  |
|      |         |           | 2.1.1.5       | Staging Area  |         | 2-4  |
|      |         |           | 2.1.1.6       | Diversion Channel                                     |         | 2-5  |
|      |         |           | 2.1.1.7       | Maple River and Sheyenne River Aqueducts              |         | 2-5  |
|      |         |           | 2.1.1.8       | Lower Rush River and Rush River Rock Ramps            |         |      |
|      |         |           | 2.1.1.9       | Inlets, Ditches, and Smaller Control Structures       |         |      |
|      |         |           | 2.1.1.10      | Oxbow/Hickson/Bakke Ring Levee                        |         |      |
|      |         |           | 2.1.1.11      | Comstock Ring Levee                                   |         | 2-6  |
|      |         |           | 2.1.1.12      | Floodwalls and In-Town Levees                         |         |      |
|      |         |           | 2.1.1.13      | Transportation, Utility and Drainage Features         |         |      |
|      |         |           | 2.1.1.14      | Project Operation                                     |         |      |
|      |         |           | 2.1.1.15      | Non-structural Project Features                       |         |      |
|      |         |           | 2.1.1.16      | Recreation Features                                   |         | 2-10 |
|      | 2.2     |           |               |   |         |      |
|      |         | 2.2.1     | Alternativ    | ves Evaluation Summary                                |         |      |
|      |         |           | 2.2.1.1       | Alternative Screening Approach                        |         |      |
|      |         |           | 2.2.1.2       | Alternative Screening Process/Methodology             |         |      |
|      |         |           | 2.2.1.3       | Assumptions   |         |      |
|      |         |           | 2.2.1.4       | SEIS Alternatives Screening Results                   |         | 2-14 |
|      |         | 2.2.2     | -             | Iternatives Analyzed in the EIS                       |         |      |
|      |         |           | 2.2.2.1       | No Action Alternative (with Emergency Measures)       |         | 2-15 |

| 3.1 | Enviror                           | mental Effe        | ects That Are Similar Between the Previous Project and P   | lan B3-: | 1     |  |
|-----|-----------------------------------|--------------------|--|----------|-------|--|
|     | 3.1.1                             | Cold Wea           | ather Impacts on Aqueduct Function and Biota   | 3-1      |       |  |
|     | 3.1.2                             | Cover Types3-1     |  |          |       |  |
|     | 3.1.3                             | Potential          | Environmental Hazards  | 3-2      |       |  |
|     | 3.1.4                             | State-list         | ed and Special Status Species  | 3-2      |       |  |
|     | 3.1.5                             |                    | Species  |          |       |  |
| 3.2 | Hydrology and Hydraulics          |                    |  |          |       |  |
|     | 3.2.1                             | 3-3                |  |          |       |  |
|     |                                   | 3.2.1.1            | Hydrologic and Hydraulic Evaluation for Project Design   |          | 3-3   |  |
|     | 3.2.2                             | Environm           | nental Consequences  |          |       |  |
|     |                                   | 3.2.2.1            | Plan B   |          | 3-6   |  |
|     |                                   | 3.2.2.2            | No Action Alternative (with Emergency Measures)  |          | 3-13  |  |
|     | 3.2.3                             | Proposed           | Mitigation and Monitoring Measures   |          |       |  |
| 3.3 | FEMA F                            |                    |  |          |       |  |
|     | 3.3.1                             | -                  | Environment  |          |       |  |
|     |                                   | 3.3.1.1            |  |          | 3-14  |  |
|     |                                   | 3.3.1.2            | National Flood Insurance Program Map Revisions   |          |       |  |
|     | 3.3.2                             | Environm           | nental Consequences  |          |       |  |
|     |                                   | 3.3.2.1            | Plan B   |          | 3-15  |  |
|     |                                   | 3.3.2.2            | No Action Alternative (with Emergency Measures)  |          |       |  |
|     | 3.3.3                             |                    | Mitigation and Monitoring Measures   |          |       |  |
| 3.4 | Wetlan                            |                    |  |          |       |  |
|     | 3.4.1                             | Affected           | Environment  | 3-18     |       |  |
|     | 3.4.2                             |                    | nental Consequences  |          |       |  |
|     |                                   | 3.4.2.1            | •  |          | 3-18  |  |
|     |                                   | 3.4.2.2            | No Action Alternative (with Emergency Measures)  |          |       |  |
|     | 3.4.3                             |                    | Mitigation and Monitoring Measures   |          |       |  |
| 3.5 | Aguatic and Terrestrial Resources |                    |  |          |       |  |
|     | 3.5.1                             |                    | Environment  |          |       |  |
|     | 3.5.2                             |                    | nental Consequences  |          |       |  |
|     | 0.0                               | 3.5.2.1            | Plan B   |          | 3-22  |  |
|     |                                   | 3.5.2.2            | No Action with Emergency Measures  |          |       |  |
|     | 3.5.3                             |                    | Mitigation   |          | 20    |  |
| 3.6 |                                   | Cultural Resources |  |          |       |  |
| 0.0 | 3.6.1                             |                    |  |          |       |  |
|     | 3.6.2                             |                    | nental Consequences  |          |       |  |
|     | 3.0.2                             | 3.6.2.1            | Plan B   |          | 3-31  |  |
|     |                                   | 3.6.2.2            | No Action Alternatives (with Emergency Measures)   |          |       |  |
|     | 3.6.3                             |                    | Mitigation and Monitoring Measures   |          | 5 5 1 |  |
| 3.7 |                                   | •                  | white and women in the cost of |          |       |  |
| 5.7 | 3.7.1                             |                    |  |          |       |  |
|     | 3.7.1                             |                    | Environmentnental Consequences   |          |       |  |
|     | J.1.L                             | 3.7.2.1            | Plan B   |          | 3-35  |  |
|     |                                   | 3.7.2.2            | No Action Alternative (with Emergency Measures)  |          |       |  |
|     |                                   | 3.7.2.2            | 110 / 1011011 / 1110114 ( WITH LITTER CITE ) IVICUSUICS /  |          | 5 -0  |  |

|     |       | 3.7.3    | Proposed    | Mitigation and Monitoring Measures                    | 3-40 |      |
|-----|-------|----------|-------------|---|------|------|
|     |       |          | 3.7.3.1     | Roads and Bridges                                     |      | 3-40 |
|     |       |          | 3.7.3.2     | Railroads   |      | 3-40 |
|     |       |          | 3.7.3.3     | Drainage  |      | 3-41 |
|     |       |          | 3.7.3.4     | Water Treatment Facilities                            |      | 3-41 |
|     | 3.8   | Land Us  | e Plans and | Regulations   | 3-41 |      |
|     |       | 3.8.1    |             | Environment   |      |      |
|     |       | 3.8.2    | Environm    | ental Consequences                                    | 3-42 |      |
|     |       |          | 3.8.2.1     | Plan B  |      | 3-42 |
|     |       |          | 3.8.2.2     | No Action Alternative (with Emergency Measures)       |      | 3-48 |
|     |       | 3.8.3    | Proposed    | Mitigation and Monitoring Measures                    | 3-48 |      |
|     |       |          | 3.8.3.1     | Funding   |      | 3-48 |
|     |       |          | 3.8.3.2     | Debris Clean-Up of Public Property                    |      |      |
|     |       |          | 3.8.3.3     | Potential Permits Needed                              |      |      |
|     | 3.9   | Minneso  | ota Dam Saf | fety and Public Waters Regulations and Permitting     | 3-51 |      |
|     |       | 3.9.1    |             | Safety and Work in Public Waters Permitting Process a |      | it   |
|     |       | Decision |             |   |      |      |
|     |       |          | 3.9.1.1     | Dam Safety  |      | 3-52 |
|     |       |          | 3.9.1.2     | Public Waters   |      |      |
|     |       |          | 3.9.1.3     | Permit Approval or Denial                             |      |      |
|     |       | 3.9.2    | Affected I  | Environment   |      |      |
|     |       | 3.9.3    | Environm    | ental Consequences                                    | 3-54 |      |
|     |       |          | 3.9.3.1     | Plan B  |      | 3-56 |
|     |       |          | 3.9.3.2     | No Action Alternative (with Emergency Measures)       |      |      |
|     |       | 3.9.4    | Proposed    | Mitigation and Monitoring Measures                    |      |      |
|     | 3.10  | Socioeco | •           |   |      |      |
|     |       | 3.10.1   | Affected I  | Environment   | 3-65 |      |
|     |       | 3.10.2   | Environm    | ental Consequences                                    | 3-65 |      |
|     |       |          |             | Plan B  |      | 3-66 |
|     |       |          | 3.10.2.2    | No Action Alternative (with Emergency Measures)       |      | 3-71 |
|     |       | 3.10.3   |             | Mitigation and Monitoring Measures                    |      |      |
|     |       |          | •           | Terms, Definitions and Boundaries                     |      | 3-75 |
|     |       |          |             | Structure Mitigation                                  |      |      |
|     |       |          |             | Land Mitigation                                       |      |      |
|     |       |          | 3.10.3.4    | Cemetery and Church Mitigation                        |      |      |
|     |       |          | 3.10.3.5    | Organic Farm Mitigation                               |      |      |
|     |       |          | 3.10.3.6    | Flowage Easement Value                                |      |      |
|     |       |          |             |   |      |      |
| 4.0 | CUMUL | ATIVE PO | TENTIAL EF  | FECTS   | 4-87 |      |
|     | 4.1   | Cumulat  | ive Potenti | al Effects: Plan B Updates                            | 4-87 |      |
|     |       | 4.1.1    |             | Reasonably Foreseeable Projects                       |      |      |
|     |       |          | 4.1.1.1     | Wolverton Creek Restoration and Sediment Reduction    |      | 4-88 |
|     |       |          | 4.1.1.2     | J.D. No. 1 Improvement Project                        | -    |      |
|     |       |          | 4.1.1.3     | In-town Flood Risk Reduction Projects                 |      |      |
|     |       |          |             |   |      |      |

|        | 4.2       | Cumulative potential Effects  | 4-89                   |
|--------|-----------|---|------------------------|
|        |           | 4.2.1 Aquatic and Terrestrial Resources   | 4-90                   |
|        |           | 4.2.2 Hydrology and Hydraulics  | 4-91                   |
|        |           | 4.2.3 Wetlands  | 4-91                   |
|        |           | 4.2.4 Socioeconomics  | 4-91                   |
|        | 4.3       | Summary   | 4-91                   |
| 5.0    | COMP      | ARISON OF ALTERNATIVES  | 5-1                    |
|        | 5.1       | COMPARISON NOTE   | 5-2                    |
| 6.0    | PROPO     | OSED AND RECOMMENDED MITIGATION AND MONITORING  | 6-1                    |
|        | 6.1       | Recommended Mitigation  | 6-6                    |
|        |           | 6.1.1 Environmental Mitigation  | 6-6                    |
|        |           | 6.1.1.1 Realignment of the Eastern Tieback/Wolverton C  | Creek Crossing6-6      |
|        |           | 6.1.1.2 Aquatic Habitat Mitigation Project  | 6-6                    |
|        |           | 6.1.2 Land Use Mitigation   | 6-7                    |
| 7.0    | CONSU     | JLTATION AND COORDINATION   | 7-1                    |
|        | 7.1       | Coordination  | 7-1                    |
|        | 7.1       | 7.1.1 Minnesota Department of Natural Resources   |                        |
|        |           | 7.1.2 Diversion Authority   |                        |
|        |           | 7.1.3 United States Army Corps of Engineers   |                        |
|        | 7.2       | Public Involvement  |                        |
| 8.0    | LIST O    | F PREPARERS   | 8-3                    |
|        | 8.1       | Department of natural Resources   | 8-3                    |
|        | 8.2       | U.S. Army Corps of Engineers  |                        |
| 9.0    | REFERI    | ENCES   | 9-7                    |
| LIST ( | OF TABLI  | ES  |                        |
| Table  | . 1 1 Cum | amary of Parmits, Approvals, and Fodoral Regulatory Programs and Law  | us Balatad ta tha Blan |
| Table  |           | nmary of Permits, Approvals, and Federal Regulatory Programs and Law  |                        |
| Table  |           | n Component Length in Feet/Miles  |                        |
|        |           | k Flow and Stage Data - USGS Gage 05054000 Red River at Fargo, ND   |                        |
|        |           | coric Flood Events – USGS Gage 05054000 Red River at Fargo, ND  |                        |
|        |           | icture Mitigation Matrix Proposed by USACE or Fargo-Moorhead Divers   |                        |
| iabit  |           | A) (more information on Zones 1 and 2 can be found in SEIS section 3.1  |                        |
| Table  | •         | mated Direct Wetland Impacts by Wetland Type  | •                      |
|        |           | mated Direct Wetland Impacts by Wetland Typemated Direct Wetland Impacts Associated with Tieback Embankment in                            |                        |
|        |           | mate of Indirect Wetland Impacts Associated with Heback Embankment in mate of Indirect Wetland Impacts from New Inundation During the 100 |                        |
| IUDIC  |           | mate of mancet wettand impacts nomined introduction baring the 100  | VC41 1 10043 20        |

| Table 3-7 Local Government Permitting and Approvals That May Be Needed for Project Co  |                 |
|--|-----------------|
| Table 3-8 Summary of D*V Values for Populated Areas near Dam Alignment during 90,000   | cfs Event       |
| Table 3-9 Time Difference Between Dam Breach and Fargo Levee Overtopping for 90,000 Proposed Conditions Dam  | cfs Event Unde  |
| Table 3-10 Plan B: Number and Type of Structures Impacted under 20-year, 50-year, 100-year Floods within the Upstream Inundation Area  |                 |
| Table 3-11 Plan B: Number of Parcels Impacted under 20-year, 50-year, 100-year, and 500 within the Upstream Inundation Area  | •               |
| Table 3-12 Upstream Mitigation Area Cemetery Impacts, 100-year Flood, Plan B   |                 |
| Table 3-14 Plan B, 100-year flood, Total Acres Impacted and/or Protected in the Project Ar<br>Table 3-15 Number and Type of Structures Impacted under the No Action Alternative (wit | rea3-71         |
| Measures) at 20-year, 50-year, 100-year, and 500-year Floods within the Upstrear   | n Inundation    |
| Table 3-16 Number of Parcels Impacted under the No Action Alternative (with Emergency 20-year, 50-year, 100-year, and 500-year Floods within the Upstream Inundation                 | •               |
| Table 3-17 Upstream Mitigation Area Cemetery Impacts, 100-year Flood, No Action Altern Emergency Measures)   | •               |
| Table 3-18 Organic Farm Acreage By 100-Year Flood Event for Plan B   |                 |
| (FMDA)   | 3-80            |
| Table 3-20 Land Mitigation Matrix Proposed by USACE or Fargo-Moorhead Diversion Auth   | 3-81            |
| Table 3-21 Proposed Cemetery Mitigation for Inundation Under Plan B, 100-year flood  Table 4-1 Reasonably Foreseeable Projects   |                 |
| Table 5-1 Summary of Environmental and Socioeconomic Effects for Previously-proposed and No Action Alternative (with Emergency Measures)   | •               |
| Table 6-1 Mitigation and Monitoring; Major Differences Between the 2016 and 2018 Prop Recommendations  | osals, and SEIS |
| Table 8-1 List of Preparers  | 8-3             |

#### LIST OF ILLUSTRATIONS

| Illustration 1 Floodplain/Flow, Existing and with-Project F-M Area, 20-year (source:   | : Appendix C)3-8     |
|--|----------------------|
| Illustration 2 Floodplain/Flow, Existing and with-Project F-M Area, 100-year (source   | e: Appendix C)3-9    |
| Illustration 3 Floodplain/Flow, Existing and with-Project F-M Area, 500-year (source   | e: Appendix C)3-11   |
| Illustration 4 Tracts surveyed for cultural resources, indicated in black, equal 33,38 | 5 acres. (Source:    |
| USACE, 2018)   | 3-29                 |
| Illustration 5. Partial Plan B alignment with locations of previously surveyed cemet   | eries and viewshed   |
| buffer indicated in blue   | 3-32                 |
| Illustration 6 Overview of Road and Bridge Changes required with Plan B. (Source:      | Appendix D)3-35      |
| Illustration 7 Preliminary Plan for Ditches along Embankment, North Dakota, Plan E     | 3. (Source: Appendix |
| D)   | 3-37                 |
| Illustration 8 Preliminary Plan for Ditches along Embankment, Minnesota, Plan B. (     | Source: Appendix D   |
|  | 3-38                 |
| Illustration 9 Locations Evaluated in the Dam Breach Analysis. (Source: Appendix H     | )3-56                |
|  |                      |
| LIST OF EIGHDES  |                      |

| Figure 1  | Proposed Project Features  |
|-----------|--|
| Figure 2  | Plan B Inundation Area, 100-year Flood                               |
| Figure 3  | Wolverton Creek Crossing Plan and Profile                            |
| Figure 4  | Red River Structure Preliminary Plan                                 |
| Figure 5  | Red River Structure Preliminary Profile                              |
| Figure 6  | Wild Rice River Structure Preliminary Plan                           |
| Figure 7  | Wild Rice River Structure Preliminary Profile                        |
| Figure 8  | No Action Alternative (with Emergency Measures), 100-year Flood      |
| Figure 9  | Plan B Estimated Inundation Depths, 100-year Flood                   |
| Figure 10 | Plan B Estimated Inundation Duration, 100-year Flood                 |
| Figure 11 | Key Structure and Land Mitigation Boundaries                         |
| Figure 12 | Structures Impacted by Mitigation Category, 100-year Flood           |
| Figure 13 | Upstream Cemeteries, 100-year Flood                                  |
| Figure 14 | Plan B Impacted Structures, Upstream Inundation Area, 100-year flood |
| Figure 15 | Plan B Impacted Parcels, Upstream Inundation Area, 100-year flood    |
| Figure 16 | Plan B Impacted Organic Farms, 100-year flood                        |
| Figure 17 | Estimated Depth Difference, 100-year flood                           |
| Figure 18 | Estimated Duration Difference, 100-year flood                        |
| Figure 19 | Plan B Inundation, Probable Maximum Flood (PMF) Event                |
|           |  |

#### **LIST OF APPENDICES**

- A. Responses to Comments on the Draft SEIS (DNR) November 2018
- B. Supplemental EIS Alternatives Screening Summary (DNR) November 2018
- C. Hydrology and Hydraulics; Fargo-Moorhead Metropolitan Area Flood Risk Management Project; (USACE)—August 8, 2018
- D. FM Diversion Plan B Transportation Master Plan (Diversion Authority)—June 7, 2018
- E. Updated FEMA/USACE Coordination Plan (USACE) June 26, 2018
- F. Property Rights Acquisition and Mitigation Plan, version 4 (Diversion Authority)—August 13, 2018
- G. Adaptive Management and Monitoring Plan (USACE)—July 2018
- H. Plan B Dam Breach Assessment (USACE)—July 2018

### **Acronyms**

(°) degrees (EAW) Environmental Assessment Worksheet (ABA) Architectural Barriers Act (ECS) Ecological Classification System (ACMs) Potential Asbestos Containing Materials (EIS) Environmental Impact Statement (ADA) Americans with Disabilities Act (EMB) Excavated Material Berm (AEP) Annual Exceedance Probability (EOEP) Expert Opinion Elicitation Panel (AIS) Aquatic Invasive Species (ESA) Environmental Site Assessment (AMP) Adaptive Management Plan (EQB) Environmental Quality Board (AMMP) Adaptive Management and Monitoring Plan (F) Fahrenheit (FDR) Flood Damage Reduction (AMT) Adaptive Management Team (APE) Area of Potential Effect (FEMA) Federal Emergency Management Agency (APHIS) USDA Animal and Plant Health Inspection (FIRMs) Flood Insurance Rate Maps (FIS) Flood Insurance Study Service (ASTs) Aboveground Storage Tanks (FFREIS) Final Feasibility Report and Environmental (ATV) All-terrain Vehicles Impact Statement (AUAR) Alternative Urban Areawide Review (F-M) Fargo-Moorhead (FRP) Federally Recommended Plan (BFEs) Base Flood Elevations (BMPs) Best Management Practices (ft) feet (BNSF) Burlington Northern Santa Fe Rail Lines (ft<sup>2</sup>) foot squared (BRRWD) Buffalo-Red River Watershed District (GIS) Geographic Information System (Btu) British thermal unit (H and H) hydrologic and hydraulic (BWSR) Minnesota Board of Water and Soil (HEC-FDA) Hydrologic Engineering Center Flood Resources **Damage Reduction Analysis** (CCJWRD) Cass County Joint Water Resource District (HEC-HMS) Hydrologic Engineering Center (CEQ) Council on Environmental Quality Hydrologic Modeling System (cfs) cubic feet per second (HEC-RAS) Hydrologic Engineering Centers River (CLOMR) Conditional Letter of Map Revision **Analysis System** (CRREL) United States' Army Corps of Engineers' (hr) hour **Engineer Research and Development Center** (HUR) Halstad Upstream Retention Study (HTRW) Hazardous, Toxic, and Radioactive Wastes Cold Regions Research and Engineering Laboratory (I-29) Interstate Highway 29 (CUP) conditional use permits (I-94) Interstate Highway 94 (CWA) Clean Water Act (IBI) Index of Biotic Integrity (DELT) Deformities, Eroded Fins, Lesions, or Tumors (IMPLAN) IMpact Analysis for PLANning Model (DFIRM) Digital Flood Insurance Rate Maps (I-O) input-output analysis (DSA) Distributed Storage Alternative (IRT) Interagency Review Team (DIS) Diversion Inlet Structure (LBP) Lead Based Paint (DSC) Downstream Control (LGU) Local Government Unit (DU) Ducks Unlimited (LiDAR) Light Detection and Ranging

(LOL) Loss of Life

(EA) Environmental Assessment

(LOMR) Letter of Map Revision (QC) Quality Control (LPP) Locally Preferred Plan (QHEI) Qualitative Habitat Evaluation Index (MDA) Minnesota Department of Agriculture (RECs) Recognized Environmental Conditions (MEPA) Minnesota Environmental Policy Act (RG) River Gage (MN) Minnesota (RGU) Responsible Government Unit (DNR) Minnesota Department of Natural Resources (ROD) Record of Decision (MNRAM) Minnesota Routine Assessment (ROW) Right-of-Way Methodology for Evaluation of Wetland (RRJWD) Red River Joint Water Resource District **Functions** (RRWMB) Red River Watershed Management Board (MPCA) Minnesota Pollution Control Agency (RS) River Stage (NAA) Northern Alternative Alignment (RRS) Red River Structure (NAVD) North American Vertical Datum (SE) Socioeconomics (ND) North Dakota (SEAW) Scoping Environmental Assessment (NDDA) North Dakota Department of Agriculture Worksheet (NDDH) North Dakota Department of Health (SFHAs) Special Flood Hazard Areas (NDGF) North Dakota Game and Fish Department (SGCN) Species of Greatest Conservation Need (NDNHI) North Dakota Natural Heritage Inventory (SHPO) State Historic Preservation Office (NEPA) National Environmental Policy Act (SoCP) Species of Conservation Priority (NFIP) National Flood Insurance Program (SOW) Scope of Work (NHIS) Minnesota Natural Heritage Information (SSTS) Subsurface Sewage Treatment Systems System (STS) Storm Sewer (NHPA) National Historic Preservation Act (LS) Lift Station (NLCD) National Land Cover Dataset (SWAPS) State Wildlife Action Plans (NRCS) Natural Resources Conservation Service (T138 R48) Unnamed Tributary to the Red River (NRHP) National Register of Historic Places (TCPs) Traditional Cultural Properties (NWI) National Wetlands Inventory (URS) URS, Corporation (O&M) Operations & Maintenance (U.S.) United States (OHB) City of Oxbow, Village of Hickson, and Bakke (USACE) United States Army Corps of Engineers Subdivision (U.S.C.) United States Code (OHV) Off-Highway Vehicle (USDA) United States Department of Agriculture (OHWL) Ordinary High Water Level (USEPA) United States Environmental Protection (OMRR&R) Operations, Maintenance, Repair, Agency Rehabilitation, and Replacement (USFWS) United States Fish and Wildlife Service (OSE) Other Social Effects (USGS) United States Geological Survey

(USPS) United States Postal Service

(USTs) Underground Storage Tanks

(WCA) Wetland Conservation Act

(WD) Watershed Districts

(WRAPS) Minnesota Pollution Control Agency

Watershed Restoration and Protection Strategy

(WRRS) Wild Rice River Structure

(PAHs) Poly Aromatic Hydrocarbons (PCBs) Polychlorinated Biphenyls (PFSAA) FM Diversion Post-Feasibility Southern Alignment Analysis (HMG, 2012) (POC) Point of Contact (POR) Period of Record hydrology (PWI) Public Waters Inventory

(QA) Quality Assurance

## Definitions for Terms as Used in This Environmental Impact Statement

**0.2-percent chance flood**: A flood event that has the statistical average of occurring once every 500 years. See also 500-year flood.

**1-percent chance flood:** A flood event that has the statistical average of occurring once every 100 years. See also 100-year flood.

**5-percent chance flood:** A flood event that has the statistical average of occurring once every 20 years. See also 20-year flood.

**10-percent chance flood:** A flood event that has the statistical average of occurring once every 10 years. See also 10-year flood. This would result in an approximate flow of 13,000 or 12,900 cubic feet per second at the Fargo stream gage.

**10-year flood:** A flood event that has the statistical average of occurring once every 10 years or has a 10-percent chance of occurring or being exceeded in any given year. See also 10-percent chance flood.

**20-year flood:** A flood event that has the statistical average of occurring once every 20 years or has a 5-percent chance of occurring or being exceeded in any given year. See also 10-percent chance flood.

**100-year flood:** A flood event that has the statistical average of occurring once every 100 years or has a 1-percent chance of occurring or being exceeded in any given year. See also 1-percent chance flood.

**500-year flood:** A flood event that has the statistical average of occurring once every 500 years or has a 0.2-percent chance of occurring or being exceeded in any given year. See also 0.2-percent chance flood.

Accessibility: Refers to the ability to access a property from an adjacent roadway.

Accreditation: An accredited levee system is a system that Federal Emergency Management Agency (FEMA) has determined can be shown on a Flood Insurance Rate Map (FIRM) as providing a 100-year flood or greater level of flood protection. This determination is based on the submittal of data and documentation required by 44 CFR Section 65.10 which must be certified by a Professional Engineer. The area landward of an accredited levee system is shown as a moderate-risk area, labeled Zone X (shaded), on the DFIRM except for areas of residual flooding, such as ponding areas, which will be shown as high-risk areas, called Special Flood Hazard Areas (SFHAs). Flood insurance is not mandatory in Zone X (shaded) areas, but is mandatory in SFHAs. (http://www.fema.gov/media-library-data/20130726-1600-20490-4180/lv\_accredit\_checklist\_nov08.pdf)

**Action Threshold:** The point at which data and information indicate criteria have been met requiring steps to address impacts or potential impacts.

**Activity Hubs:** Key locations along the proposed trail system offering recreational amenities, such as trail access or interpretive signs.

**Activity Nodes:** Similar to activity hubs but provide less intensive site-specific activities and could serve as secondary access points to the trails.

**Adaptive Management:** A process wherein management actions can be changed in response to a monitored result or impact. An adaptive management plan proposes pre-construction and post-construction studies of biota and physical habitat for both impact sites and mitigation sites, including a framework for evaluation and response actions.

Adaptive Management Team/Adaptive Management and Monitoring Team: A decision-making body for the Adaptive Management and Monitoring Plan composed of local, state, and federal agency personnel working collaboratively to address adaptive management needs. The USACE would be the lead for the Adaptive Management Team (or the Adaptive Management and Monitoring Team as referred to in the Draft Adaptive Management and Monitoring Plan included as Appendix G to this document) until the Project would be turned over to the non-Federal sponsor at which time the non-Federal sponsor would be responsible to lead the team.

**Adverse Effect**: A harmful or undesired effect from the Proposed Project on the environment.

**Aggradation:** To raise the grade or level of (a river valley, a stream bed, etc.) by depositing detritus, sediment, or the like. (http://dictionary.reference.com/browse/aggradation)

Anthropogenic: Relating to or resulting from the influence of human beings on nature.

**Associated Facilities:** Components of the Project that are not primary, but are necessary for Project construction and operation. Associated facilities for the Project include, for example, utilities and access roads.

**Aqueduct:** Structures, resembling a bridge, that carry water over other features. For the Project, aqueducts would be used to carry the Maple River and Sheyenne River flows over the diversion channel during flood and non-flood events.

**Bankfull**: The elevation of the floodplain adjacent to the active channel.

**Bankfull Flow**: The discharge at channel capacity or the flow at which water fills the channel without over-topping the banks. On average, recurrence of bankfull is 1.5 years. But it ranges from 1.1 to 1.8 for streams in Minnesota.

**Base Flood Elevation (BFE)**: The elevation of surface water resulting from a flood that has a 1- percent (1%) chance of equaling or exceeding that level in any given year. The BFE is shown on the Flood Insurance Rate Map (FIRM) for zones AE, AH, A1–A30, AR, AR/A, AR/AE, AR/A1– A30, AR/AH, AR/AO, V1–V30 and VE. (https://www.fema.gov/national-flood-insurance-program/definitions)

**Base Flow (Q**<sub>Base</sub>): The component of streamflow not directly attributed to stormwater runoff. Base flow defines low flow conditions for maintaining viable habitat for stream organisms. While base flow does not transport large amounts of sediment it can be important in maintaining a low-flow channel needed by stream organisms when water levels drop in the summer and fall.

**Base No Action Alternative:** Project alternative that includes the potential flood risk reduction impact of already completed and currently funded projects such as levee construction and property buyouts.

**Benthic Biodiversity:** The variety or measure of many different kinds of organisms living on the bottom of a body of water, such as mussels or other bottom-dwelling species.

**Berms:** An artificial hill or wall of dirt or sand used as a barrier to separate two areas.

**Best Management Practices (BMPs)**: The schedule of activities, prohibition of practices, maintenance procedures, and other management practices to avoid or minimize pollution or habitat destruction to the environment. BMPs can also include treatment requirements, operating procedures and practices to control runoff, spillage or leaks, sludge or waste disposal, or drainage from raw material storage.

**Biological Assessment:** Biological assessments are evaluations of the condition of waterbodies using surveys and other direct measurements of resident biological organisms (macroinvertebrates, fish, and plants). Biological assessment results are used to answer the question of whether waterbodies support survival and reproduction of desirable fish, shellfish, and other aquatic species -- in other words, if the waterbodies meet their designated aquatic life uses.

**Biological Community**: All the interacting organisms living together in a specific habitat of varying sizes, larger biological communities may contain smaller communities.

Biota: Flora (plants) and fauna (animals) of a particular location

Biotic: Of, relating to, or caused by living organisms

**Biotic Community:** A group of interdependent organisms inhabiting the same region and interacting with each other.

**Biotic Connectivity:** The quality, state or capability of the flora and fauna (i.e., organisms) or biotic processes of a region being connected or being able to move unimpeded.

Blue Books: United States Fish and Wildlife Service habitat assessment models.

**Brush/Grassland:** Grassland areas dominated by graminoid or herbaceous vegetation and shrub/scrub areas dominated by shrubs less than five meters tall with shrub canopy typically greater than 20 percent of total vegetation, including true shrubs, young trees in an early successional stage, or trees stunted due to harsh environmental conditions. Includes those areas in the Eastern United States that commonly are called brush lands (Anderson et al., 1976).

**Buffalo-Red River Watershed District (BRRWD):** The Buffalo-Red River Watershed District is a political local government unit which issues permits for a wide variety of construction activities that affect the water resources of the District. Located in northwest Minnesota, the district covers approximately 1,785 square miles that is one of the ten major watersheds in the Red River Basin. (http://www.brrwd.org/).

**City of Oxbow, Village of Hickson, and Bakke Subdivision (OHB) Ring Levee:** A ring levee that encompasses the City of Oxbow, the Village of Hickson, and the Bakke Subdivision.

Class I Dam: A dam (defined in Minnesota Rules, part 6115) whose failure, misoperation, or other occurrences or conditions would probably result in any loss of life or serious hazard, or damage to health, main highways, high-value industrial or commercial properties, major public utilities, or serious direct or indirect, economic loss to the public. (https://www.revisor.mn.gov/rules/?id=6115.0340)

**Collector Roadway:** Provides a less highly developed level of service at a lower speed for shorter distances by collecting traffic from local roads and connecting them with high-capacity arterial roads. (http://www.fhwa.dot.gov/environment/publications/flexibility/ch03.cfm)

**Comstock Ring Levee:** A ring levee that would be constructed around the city of Comstock, Minnesota, to provide protection from flood inundation as a result of Project operation. Applies to the Project scenario only.

**Concrete Baffle:** A concrete portion of a water control structure that dissipates energy in the water flowing through the structure.

Conditional Letter of Map Revision (CLOMR): A CLOMR is the Federal Emergency Management Agency's (FEMA) comment on a proposed project that would, upon construction, affect the hydrologic or hydraulic characteristics of a flooding source and thus result in the modification of the existing regulatory floodway, the effective BFEs, or the Special Hazard Area (SFHA). The letter does not revise an effective National Flood Insurance Program (NFIP) map; it does indicate whether the project, if built as proposed, would be recognized by FEMA.

**Conditional Use Permit:** A conditional use permit is a document a regulatory unit of government issues to grant a conditional use when the general and specific ordinance standards have been met by the applicant. The use is allowed by the permit only if the special concerns are addressed as set forth in the zoning ordinance. Conditional use permits are authorized under state law.

(<a href="http://www.lmc.org/media/document/1/conditionalusepermits.pdf?inline=true">http://www.lmc.org/media/document/1/conditionalusepermits.pdf?inline=true</a>)

**Connecting Channel:** The connecting channel between the Red River of the North and the diversion inlet control structure.

**Construction Footprint:** Portions of the Project that would result in a direct impact from disturbance during Project construction, such as excavation, piling of earthen material, and equipment movement. In general, these areas include the diversion channel, connecting channel, excavated material berms, and embankments.

**Control Structure:** A structure in the water management system that conveys water, controls the direction or rate of flow, maintains a desired water surface elevation, or measures water.

**Cover Type:** A general term referring to the specific land cover of an area.

**Cropland:** Land used for growing crops, which are typically associated with cultivated, agricultural crops, such as corn and soybeans.

**Cubic Feet per Second (cfs)**: The rate of flow representing a volume of one cubic foot passing a given point in one second.

**Cumulative Potential Effects:** The effect on the environment that results from incremental effects of the Project in addition to other projects in the environmentally relevant area that might be reasonably expected to affect the same environmental resources. This includes planned future projects or for which a basis of expectation has been laid, regardless of what person undertakes the other projects or what jurisdictions have authority over the projects (Minnesota Rules part 4410.0200 subpart 11a).

**Cyprinids:** Any of numerous, often small, freshwater fishes of the family Cyprinidae, which includes the minnows, carps, and shiners.

**Dam:** Any artificial barrier, together with appurtenant works (required components), capable of impounding water, typically with a height greater than six feet and a storage capacity in excess of 15-acre feet (Minnesota Rules, part 6115.0320). Under the Project, the dam is considered the three control structures (structures designed to control flood waters), the Southern Embankment, and the Eastern and Western Tieback.

Dam Owner: The owner or lessee of the property to which the dam is attached, unless the dam is sponsored by a governmental agency which would be responsible for operation and maintenance of the dam, in which case that sponsoring agency shall be considered the owner (Minnesota Rules, part 6115.0320) (<a href="https://www.revisor.mn.gov/rules/?id=6115.0320">https://www.revisor.mn.gov/rules/?id=6115.0320</a>). For the Project, the Diversion Authority and/or non-Federal Sponsor would be the dam owner. The dam owner is responsible for all operation, maintenance, repair, rehabilitation and replacement of the dam. The non-Federal sponsor would apply for any applicable permits that are required for construction and would be responsible for implementing required mitigation.

**Degradation:** Erosion of the quality of natural environment caused, directly or indirectly, by human activities. (http://www.businessdictionary.com/definition/environmental-degradation.html)

**Detritivorous:** Of an organism (as an earthworm or a fungus) that feeds on dead and decomposing organic matter.

**Drain 14:** A drainage ditch which runs generally south to north from Davenport, North Dakota to the Maple River.

**Drayton Dam:** A dam on the Red River located near Drayton, North Dakota, approximately 125 miles downstream of the project area.

Easement: An interest in land owned by another that entitles its holder to a specific limited use.

**Ecological Classification System (ECS)**: Developed by the Minnesota Department of Natural Resources (DNR) and United States Forest Service, ecological land classifications are used to identify, describe, and map progressively smaller areas of land with increasingly uniform ecological features, including climate, geology, topography, soils, hydrology, and vegetation.

**Electronic Data Access (EDA)**: The Minnesota Pollution Control Agency's database system that allows users to view and download environmental data that is collected and stored by the agency and its partner organizations.

**Embankment:** A mound or earthen material, typically created from placement and compaction of soil, sand, clay and/or rock, to form a barrier to water seepage. Embankments can be used to form dams or created to form walls on the outside of man-made water channels. The Project would include the Western Tieback, Southern Embankment and Eastern Tieback to form the staging area.

**Endangered Species:** A species that is threatened with extinction throughout all or a significant portion of its range.

**Energy Dissipation Chambers:** A device constructed in a waterway to reduce the kinetic energy of fast flowing water. (Technical Manual: Outlet Works Energy Dissipaters: Best Practices for Design, Construction, Problem Identification and Evaluation, Inspection, Maintenance, Renovation, and Repair. FEMA P-679/June 2010.)

**Environmental Assessment Worksheet (EAW)**: Provides information about a project that may have the potential for significant environmental effects. The EAW is prepared by the Responsible Governmental Unit (RGU) or its agents to determine whether an Environmental Impact Statement should be prepared. If and EIS is to be prepared, the EAW serves as the basis to begin the scoping process for the EIS and becomes known then as the Scoping EAW. (https://www.revisor.leg.state.mn.us/rules/?id=4410.1000).

**Excavated Material Berms (EMB):** A small hill or mound of dirt or sand created from earthen material that was excavated for creation of the diversion channel.

**Exceptional Use Threshold:** High quality waters with fish and invertebrate communities at or near undisturbed conditions.

**Extirpation:** To destroy or remove completely, as a species from a particular area, region, or habitat. Compare to Extinction. (http://www.ecologydictionary.org/EXTIRPATION)

Fargo Gage: United States Geological Survey stream gage in Fargo, North Dakota.

**Fargo-Moorhead Metropolitan Area:** The urbanized and rural area within and surrounding the cities of Fargo and Moorhead specific to the United States Army Corps of Engineers' and Diversion Authorities' study and focus area for the Fargo-Moorhead Metro Flood Risk Management Feasibility Study. This area, which would include all of Cass and Clay counties, is larger area than the Fargo-Moorhead urban area.

**Fargo-Moorhead urban area (F-M urban area):** The urbanized area within and surrounding the cities of Fargo and Moorhead.

**Fee acquisition:** Purchase of land or of an interest of land for a monetary amount.

**Federal Emergency Management Agency (FEMA) Region V:** FEMA Region V is comprised of Illinois, Indiana, Michigan, Minnesota, Ohio, and Wisconsin. (<a href="https://www.fema.gov/region-v-il-mi-mn-oh-wi">https://www.fema.gov/region-v-il-mi-mn-oh-wi</a>)

**FEMA Region VIII:** FEMA Region VIII is comprised of Colorado, Montana, North Dakota, South Dakota, Utah, and Wyoming. (<a href="http://www.fema.gov/region-viii-co-mt-nd-sd-ut-wy">http://www.fema.gov/region-viii-co-mt-nd-sd-ut-wy</a>)

**Federally Recommended Plan (FRP):** The FRP (Supplemental Environmental Assessment, USACE 2013) is the Locally Preferred Plan (LPP) described in the Final Feasibility Report/Environmental Impact Statement (USACE 2011) that was further modified in the Supplemental Environmental Assessment (USACE 2013). The FRP is presented as the Project within this Environmental Impact Statement.

**Final Scoping Decision Document (FSDD)**: A companion to the Scoping EAW prepared for the Project. The purpose of a FSDD is to identify those project alternatives and environmental impact issues that would be addressed in the Environmental Impact Statement. The FSDD also presents a tentative schedule of the environmental review process. The State FSDD was completed on February 10, 2014.

**Flap Gates:** Gates that prevent water from backing up out of the diversion channel after the local peaks have passed.

**Flood**: A general and temporary condition of partial or complete inundation of two or more acres of normally dry land area or of two or more properties (at least one of which is the policyholder's property) from:

- Overflow of inland or tidal waters; or
- Unusual and rapid accumulation or runoff of surface waters from any source; or
- Mudflow. (https://www.fema.gov/national-flood-insurance-program/definitions)

**Flood Crest Elevation:** The highest stage or level of a flood as it passes a particular location. Gages along a river record the level of water, and the highest level record at each gage is the crest for that gage.

**Flood Risk:** The chance of an area to flood.

**Flood Stage:** An established gage height for a given location above which a rise in water surface level begins to create a hazard to lives, property, or commerce. The issuance of flood advisories or warnings is linked to flood stage. Not necessarily the same as bankfull stage.

Floodplain: Any land area susceptible to being inundated by flood waters from any source.

**Floodplain Forest:** A lowland forest deciduous habitat, included as a separate Type 1 wetland cover type.

**Floodproofing**: Any combination of structural and nonstructural additions, changes or adjustments to structures, which reduce or eliminate risk of flood damage to real estate or improved real property, water and sanitation facilities or structures with their contents.

Floodwalls: A wall built along a shore or bank to protect an area from floods.

**Floodway**: The floodway is the portion of the staging area that is required to mitigate downstream impacts from the Project. According to FEMA, a "Regulatory Floodway" means the channel of a river or other watercourse and the adjacent land areas that must be reserved in order to discharge the base flood without cumulatively increasing the water surface elevation more than a designated height.

**Flowage Easement:** A flowage easement provides the legal ability to inundate property as part of the operation of the Project. Value of a flowage easement on an individual property would follow the Federal/United States Army Corps of Engineers (USACE) process and would be determined by appraisal. Factors that would be considered are depth, duration, frequency of additional flooding, and the highest and best use of the property. USACE policy defines a flowage easement as a one-time payment made at the time that the easement is acquired.

**Fluvial Geomorphology:** The study of steam channels, substrate, bank stability, flow characteristics and features or events influential in altering the river and its floodplain.

**Formal Section 7 Consultation:** The Endangered Species Act directs all federal agencies to work to conserve endangered and threatened species and to use their authorities to further the purposes of the Act. Section 7 of the Act, called "Interagency Cooperation," is the mechanism by which Federal agencies ensure the actions they take, including those they fund or authorize, do not jeopardize the existence of any listed species. (http://www.fws.gov/midwest/endangered/section7/section7.html)

**Freeboard:** An additional amount of height above the Base Flood Elevation (BFE) used as a factor of safety (e.g., 2 feet above the Base Flood) in determining the level at which a structure's lowest floor

must be elevated or flood proofed to be in accordance with state or community floodplain management regulations.

**General Use Threshold:** Waters with good fish and invertebrate communities that meet or should meet minimum goals.

**Glochidia:** Larvae expelled from a female mussel, which find a host fish where they attach to fish gills or fins.

**Headcutting:** the process of a stream to create an erosional feature where an abrupt vertical drop occurs, which typically resembles a very short cliff or bluff. If left to natural processes, the headcut would likely migrate upstream.

Historic Building: Any building that is:

- Listed individually in the National Register of Historic places (a listing maintained by the Department of the Interior) or preliminarily determined by the Secretary of the Interior as meeting the requirements for individual listing on the National Register; or
- Certified or preliminarily determined by the Secretary of the Interior as contributing to the
  historical significance of a registered historic district or a district preliminarily determined by the
  Secretary of the Interior to qualify as a registered historic district; or--Individually listed in a state
  inventory of historic places in states with preservation programs that have been approved by the
  Secretary of the Interior; or--Individually listed on a local inventory of historic places in
  communities with historic preservation programs that have been certified either:
  - By an approved state program as determined by the Secretary of the Interior; or
  - o Directly by the Secretary of the Interior in states without approved programs.

**Historic Property:** Any prehistoric or historic district, site, building, structure, or object included in, or eligible for inclusion in, the National Register of Historic Places maintained by the Secretary of the Interior. This term includes artifacts, records, and remains that are related to and located within such properties. The term includes properties of traditional religious and cultural importance to an Indian tribe that meet the National Register criteria (36 CFR 800.16(I)(1)).

**Hydrology**: The science dealing with the origin, distribution, and circulation of waters of the earth such as rainfall, streamflow, infiltration, evaporation, and groundwater storage.

**Impact:** Any change to the environment, whether adverse or beneficial, resulting from an activity (can be direct or indirect).

**Impacted Areas:** A location that would experience change to the environment, whether adverse or beneficial, resulting from the Project.

**Impervious Surfaces:** Mainly artificial surfaces—such as pavements (roads, sidewalks, driveways and parking lots) that are covered by impenetrable materials such as asphalt, concrete, brick, and stone--and rooftops. (<a href="http://encyclopedia.thefreedictionary.com/Impervious+surface">http://encyclopedia.thefreedictionary.com/Impervious+surface</a>)

**In-Town Levees:** Floodwalls and levees located in the cities of Fargo, North Dakota and Moorhead, Minnesota.

**Index of Biotic Integrity (IBI)**: The stream IBI integrates information from individual, population, community, and ecosystem levels into a single ecologically based index of water resource quality (Karr, 1981). The IBI is a numerical index that is comprised of various measures of the biological community

(called metrics) that are assigned a score (typically 0-10) based on their deviation from reference and summed to provide an integrative expression of site condition. It has been used to express the condition of fish, macroinvertebrate, algal, and terrestrial assemblages throughout the U.S. and in each of five major continents. (http://www.pca.state.mn.us/index.php/view-document.html?gid=21164)

**Infrastructure:** The basic equipment and structures necessary for economic activity and development. Public infrastructure includes roads, power and water supplies, and other structures that provide utility, such as pipelines, bridges, and buildings.

**Inundation:** To flood, cover, or overspread with water. (<a href="http://www.merriam-webster.com/dictionary/inundation">http://www.merriam-webster.com/dictionary/inundation</a>)

**Inundation Area:** Applies to any flooded area, regardless of depth, under existing, Project or alternative conditions within the project area.

**Invasive Species:** A broad term used to define animal or aquatic plant species that is non-native and have been found to be invasive, under the federal definition or are regulated under invasive species law, to the ecosystem under consideration and whose introduction causes or is likely to cause economic or environmental harm or harm to human health (Executive Order 13112, Appendix 1, 1999) and encompasses all species, including plants and animals, terrestrial or aquatic.

Junk Vehicles: An abandoned, non-functional vehicle.

**Jurisdictional**: The United States Army Corps of Engineers (USACE) determines jurisdiction by documenting: connections of waters and wetlands to downstream navigable waters; interstate commerce connections; and adjacency of wetlands to other waters. Waters of the United States are protected under the Clean Water Act of 1972.

**Key Habitat:** Those habitats that are most important to Minnesota's Species of Greatest Conservation Need (SGCN) and are identified with discrete ecological boundaries. Specifically, those habitats 1) used by the greatest number of SGCN, 2) changed the most over the past 100 years, 3) having a high percentage of habitat specialist SGCN, or 4) having been identified as important stream segments by The Nature Conservancy. Key Habitats are equivalent to Landscape Components in North Dakota.

**Keystone Species:** A plant or animal species that plays a unique and crucial role in the way an ecosystem functions. Without keystone species, the ecosystem would be dramatically different or cease to exist altogether. (http://education.nationalgeographic.org/encyclopedia/keystone-species/)

**Lands and Damages, and Construction Costs:** Expenses related to land acquisitions, damage compensation, and construction of the Project and as applicable to Project alternatives.

**Landscape Component:** Areas in North Dakota that historically support Species of Conservation Priority and are identified with discrete ecological boundaries. Landscape Components are equivalent to Key Habitats in Minnesota.

**Left-Bank:** Left side of a stream channel when facing downstream.

**Less Than Significant Effect**: An effect that is predicted to be below an identified threshold and/or an effect that was determined by the lead agencies to not have a magnitude that is great based on the context and intensity of that effect.

**Letter of Map Revision (LOMR):** An official amendment to the currently effective Federal Emergency Management Agency (FEMA) map. It is issued by FEMA and changes flood zones, delineations and elevations. (https://www.fema.gov/letter-map-revision)

**Levee:** An embankment or structure used to prevent flood waters from affecting a specific location. (<a href="http://www.merriam-webster.com/dictionary/levee">http://www.merriam-webster.com/dictionary/levee</a>)

**Level I Species:** Species having a high level of conservation priority because of declining status either in North Dakota or across their range; or a high rate of occurrence in North Dakota constituting the core of the species' breeding range, but are at-risk range wide, and funding other than State Wildlife Grants is not readily available to them. (<a href="http://gf.nd.gov/magazines/north-dakota-species-conservation-priority/level-1">http://gf.nd.gov/magazines/north-dakota-species-conservation-priority/level-1</a>)

**LiDAR:** Light Detection and Ranging (LiDAR) is a remote sensing technology that collects 3-dimensional point clouds of the Earth's surface. The technology is used for a wide range of applications including high-resolution topographic mapping and 3-dimensional surface modeling as well as infrastructure and biomass studies. (https://lta.cr.usgs.gov/LIDAR)

**Lithophile:** Simple lithophilic spawners are fish that require clean coarse substrates for spawning. Their absence or low numbers indicates the quality of the substrates is degraded, likely due to siltation. (Konrad Schmidt and Philip Talmage. Minnesota Department of Natural Resources. Special Publication No. 156, Oct 2001. "Fish Community Surveys of Twin City Metropolitan Streams")

**Littoral Zone**: The portion of a lake that is less than 15 feet in depth (DNR/MPCA); extends from the shoreline of a lake and continues to depth where sufficient light for plant growth reaches the sediments and lake bottom (University of Minnesota Extension).

Locally Preferred Plan (LPP): The LPP is the plan that, in the opinion of the non-Federal sponsors, best met the needs of the local community. The LPP was presented as the ND20K Diversion in the Final Feasibility Report/Environmental Impact Statement (FFREIS) (USACE 2011) and became the USACE's Selected Plan during the development of the FFREIS. The Supplemental Environmental Assessment (USACE 2013) identified the LPP (the Selected Plan) as the Federally Recommended Plan (FRP) for the USACE which was modified and further evaluated in the Supplemental Environmental Assessment (USACE 2013) as the Southern Alignment Alternative. The Project has since has been further modified during the earlier development of the Minnesota environmental impact statement (EIS) and is presented as the Project in this EIS.

**Local Sponsor:** Synonymous with "non-Federal sponsor" or "non-Federal interest", the preferred term being "non-Federal sponsor" by the United States Army Corps of Engineers (USACE). The USACE defines the "non-Federal sponsor" as a 1) a legally constituted public body (including a federally-recognized Indian tribe); or 2) a nonprofit entity with the consent of the affected local government that has full authority and capability to perform the terms of its agreement and to pay damages, if necessary, in the event of failure to perform. As of the production of this EIS, the "non-Federal sponsors" are the City of Moorhead, City of Fargo, and Flood Diversion Board of Authority.

**Macroinvertebrate**: An animal without a backbone living in one stage of its life cycle, usually the nymph or larval stage, that can be seen with the naked eye.

**Map Revision**: A change in the Flood Hazard Boundary Map (FHBM) or Flood Insurance Rate Map (FIRM) for a community which reflects revised zone, base flood or other information. (Federal Emergency Management Agency)

Meander: Turn or winding of a stream. (http://www.merriam-webster.com/dictionary/meander)

Mobility: The ability to move or be moved freely and easily.

Minnesota Pollution Control Agency Index of Biotic Integrity (IBI) Metric: multiple measures of a biological community which reflect aspects of the structure, function, or some other measurable characteristic of the biotic community that responds in a predictable manner to stressors (<a href="http://www.pca.state.mn.us/index.php/view-document.html?gid=6882">http://www.pca.state.mn.us/index.php/view-document.html?gid=6882</a>) (Fausch, K.D., J. Lyons, J.R. Karr, and P.L. Angermeier. 1990. Fish communities as indicators of environmental degradation. American Fisheries Society Symposium 8:123-144)

Mortality: Death as a result of construction or operation of the Project.

National American Vertical Datum (NAVD) of 1988: A vertical datum is the starting point for measuring elevations. Datums help determine the height differences between points in the ground. There are five different vertical datums at various bench marks across the earth—NAVD88 is one of the five bench marks datums and stands for the North American Vertical Datum of 1988. (National Oceanic and Atmospheric Administration and Federal Emergency Management Agency)

**National Flood Insurance Program (NFIP)**: The program of flood insurance coverage and floodplain management administered under the Act and applicable federal regulations promulgated in Title 44 of the Code of Federal Regulations, Subchapter B. (Federal Emergency Management Agency)

**National Geodetic Vertical Datum (NGVD) of 1929**: National standard reference datum for elevations, formerly referred to as Mean Sea Level (MSL) of 1929. NGVD 1929 may be used as the reference datum on some Flood Insurance Rate Maps (FIRMs). (Federal Emergency Management Agency)

**National Heritage Database:** A database containing information on rare plants, animals, native plant communities, and other rare features. (http://www.dnr.state.mn.us/nhnrp/nhis.html)

National Pollutant Discharge Elimination System /State Disposal System (NPDES/SDS) Permit: An NPDES/SDS Permit is a document that establishes the terms and conditions that must be met when a facility discharges wastewater to surface or groundwater of the state. The permit is jointly issued under two programs. The NPDES is a federal program established under the Clean Water Act, aimed at protecting the nation's waterways from point and nonpoint sources. In Minnesota, it is administered by the Minnesota Pollution Control Agency (MPCA) under a delegation from the United States Environmental Protection Agency (USEPA). The SDS is a state program established under Minnesota Statutes 2008, section 115. In Minnesota, when both permits are required they are combined into one NPDES/SDS Permit administered by the state. The permits are issued to permittees discharging to a surface water of the state.

**Natural Levees:** A deposit of sand or mud built up along, and sloping away from, either side of the floodplain of a river or stream. (http://dictionary.reference.com/browse/natural+levee)

**Newly Inundated:** Applies to areas that do not flood under existing conditions, but are predicted to flood under Project conditions.

**No Action Alternative (with Emergency Measures)**: Similar to the Base No Action Alternative, but also assumes that emergency measures currently being pursued in the project area would continue to be

implemented as necessary due to flooding. Emergency measures, include, but are not limited to, sandbagging, temporary levees, and floodwall closures

**Non-Federal Sponsor:** The United States Army Corps of Engineers (USACE) defines the "non-Federal sponsor" as a 1) a legally constituted public body (including a federally recognized Indian tribe); or 2) a nonprofit entity with the consent of the affected local government that has full authority and capability to perform the terms of its agreement and to pay damages, if necessary, in the event of failure to perform. As of the production of the environmental impact statement, the "non-Federal sponsors" are the City of Moorhead, City of Fargo, and Flood Diversion Board of Authority.

Non-Residential Building (including hotel/motel): This is a commercial or non-habitational building or a mixed-use building that does not qualify as a residential building. This category includes but is not limited to: small businesses, churches, schools, farm buildings (including grain bins and silos), garages, pool houses, clubhouses, recreational buildings, mercantile buildings, agricultural and industrial buildings, warehouses, nursing homes, licensed bed and breakfasts and hotels and motels with normal room rentals for less than six months. (Federal Emergency Management Agency)

**Non-Structural Features:** Features or measures used to reduce flood risk or provide mitigation, such as buyout, relocation, or raising individual structures. Non-structural features modify the structures being impacted by floods rather than modifying the flooding itself.

**Non-Degradation Standards**: Minnesota water quality standards (Minnesota Rules, part 7050) include four general components: beneficial uses; numeric standards; narrative standards; and nondegradation. The nondegradation standards provide extra protection for high quality or unique waters and outstanding resource value waters (ORVW) to keep them from being degraded.

**Noxious weed:** A specific regulatory definition applied to invasive plant species. Noxious weeds refer to invasive/non-native terrestrial plant species regulated by local and state noxious weed laws.

OHB Ring Levee: See City of Oxbow, Village of Hickson, and Bakke Subdivision (OHB) Levee.

**Operation and Maintenance (O&M) Plan:** Activities performed in accordance with the Operation, Maintenance, Repair, Rehabilitation, and Replacement (OMRR&R) Manual to operate, maintain and inspect all components of the Project.

Operation, Maintenance, Repair, Rehabilitation, and Replacement (OMRR&R) Manual: A document providing specific standards and requirements for operation, maintenance, repair, rehabilitation and replacement of the Project that would be developed by the United States Army Corps of Engineers (USACE) prior to Project operation. This manual would be followed by the non-Federal sponsor for the life of the Project.

**Orifice**: an opening in a wall or dam through which flow occurs. Orifices may be used to measure or control rates of flow.

**Outfall**: The discharge point of a waste stream into a body of water; alternatively, it may be the outlet of a river, drain or a sewer where it discharges into a lake or other body of water.

**Oxbow:** A place where a river curves in the shape of a "U." (<a href="http://www.merriam-webster.com/dictionary/oxbow">http://www.merriam-webster.com/dictionary/oxbow</a>)

**Oxbow Basin:** A place where a river curved in the shape of a "U" and then was cut off from the current river channel, forming a U-shaped depression.

**Passage:** The ability for fish and other aquatic organisms to migrate upstream or downstream, on rivers and tributaries.

**Phase I Cultural Resources Survey**: An archaeological survey conducted to locate and identify all archaeological sites within a survey area, estimate size and boundaries of identified sites, evaluate potential site significance and recommend treatment of identified sites.

**Phase II Cultural Resources Evaluation**: Further investigates a specific site identified in the Phase I survey, including site-specific archival research, intensive surface survey, site mapping and possibly excavation of test units for the purpose of evaluating that site's eligibility to the National Register of Historic Places.

**Phase III Cultural Resources Mitigation**: Typically involves data recovery of a National Register of Historic Places (NRHP) eligible site or other archaeologically important site that would be adversely impacted by a project. For NRHP-eligible architectural properties (buildings and structures), mitigation typically involves scaled drawings (elevations, plan views, cross-sections), large-format photographs (four inch by five inch negatives), and a detailed history of the building or structure.

**Phase I Environmental Site Assessment (ESA):** An investigation of a parcel of land and its associated structures for potential environmental issues.

**Phase II Environmental Site Assessment (ESA):** Provides a more detailed investigation, which involves chemical analysis of soil and groundwater to detect the presence of hazardous substances and/or petroleum hydrocarbons.

Piscivorous: Feeding on fishes. (http://www.merriam-webster.com/dictionary/piscivorous)

**Planform:** The outline of an object when viewed from above.

**Pool-Riffle System:** Deep and shallow portions of an undulating stream bed. Pools are most easily seen in a meandering stream where the outer edge of each meander loop is deep and undercut; riffles form in the shallow water of the short, straight, wide reaches between adjacent loops. The pools and riffles form sequences spaced at a repeating distance of about five to seven widths of the channel and often appear in stream development long before the stream produces visible meanders. These patterns are thought to be associated with a form of wave phenomenon and may be initiated by a single gravel patch in a channel; the first channel deviation requires an overcompensation of counter-deviation and sets off a chain reaction type of development. Pools and riffles are present in nearly all perennial channels where the size of the bed material is greater than coarse sand, and they are relatively stable in their position along the channel. At low water stages, the pools generally have a smooth surface while the riffles may show white water. Rapids, similar formations that show white water at all stages of flow, are common in bedrock channels, are generally composed of boulders, and are more random in distribution along channel. (http://www.britannica.com/science/pool-and-riffle)

**Preferred Alternative:** The United States Army Corps of Engineers (USACE) and Diversion Authority's desired project (discussed as the Project in this Environmental Impact Statement (EIS) that meets the purpose and need, is feasible, and gives consideration of the effects to the environment. The Federal Council of Environmental Quality regulations require federal agencies to identify an agency-preferred

alternative in the federal environmental review process. The Minnesota State EIS process does not identify a preferred alternative, but rather includes a proposed project, and applicable project alternatives for evaluation. This term is used in the federal environmental review process. The Minnesota State environmental impact statement does not identify a preferred alternative, but rather includes the Proposed Project and applicable Project alternatives.

**Project:** The Fargo-Moorhead Metropolitan Area Flood Risk Management Project, as currently designed at the time of the State EIS publication, includes the Project footprint and associated components, and the staging area.

**Project Footprint:** Comprised of the diversion channel, Southern Embankment, excavated material berms, shallow drainage ditches outside of the berms, tieback embankments, control structures in the Red and Wild Rice Rivers, and aqueducts structures in the Maple and Sheyenne Rivers.

**Propagules:** A vegetative structure (e.g., a bud, sucker, or spore) that can become detached from a plant and give rise to a new plant (i.e., reproductive material).

**Property Right Area**: The Property Rights Area is defined by using the probable maximum flood (i.e., the maximum elevation of the spillway, which is expected to be no higher than 923.5 feet (NAV88)).

**Protected Area:** The area within which flood risk is reduced, such as downstream of the tieback embankment (the F-M urban area) or within the Oxbow/Hickson/Bakke (OHB) ring levee.

**Recognized Environmental Condition (REC):** The presence or likely presence of any hazardous substances or petroleum products in, on, or at a property that have the potential to release into the environment, and therefore, pose a threat due to the potential for contamination of soil, groundwater, or surface water. (American Society for Testing and Materials (ASTM) 2013)

**Red River Basin Commission (RRBC):** An organization whose mission is to develop a Red River Basin integrated natural resources framework plan; to achieve commitment to implement the framework plan; and to work toward a unified voice for the Red River Basin. The RRBC has offices in Moorhead, Minnesota, and Winnipeg, Manitoba. The RRBC is not a local government unit. (http://www.redriverbasincommission.org/index.html)

**Residual Risk:** Exposure to loss that remains after structural or non-structural flood management measures have been countered, factored in. (http://www.businessdictionary.com/definition/residual-risk.html)

**Return Period:** The average number of years between floods of a certain size is the recurrence interval or return period. The actual number of years between floods of any given size varies a lot because of natural variability. (https://water.usgs.gov/edu/100yearflood.html)

**Right Bank:** Right side of stream channel when facing downstream.

**Ring Levee:** An embankment that is designed to surround a feature or specific area for preventing flooding to a given area. (<a href="http://www.merriam-webster.com/dictionary/levee">http://www.merriam-webster.com/dictionary/levee</a>)

**Riparian Floodplain:** A bottomland, deciduous or deciduous-conifer forest community occupying low-lying areas adjacent to streams and rivers of third order or greater, and subject to periodic over-the-bank flooding and cycles of erosion and deposition (i.e., floodplain forest).

**Rock-ramps:** A passage for surplus water to run over or around an obstruction (as a dam) created with rocks.

**Rosgen Level II:** A classification described as a morphological description of Stream types A1-A6 to G1-G6 developed by Dave Rosgen. (<a href="http://www.fgmorph.com/fg\_4\_21.php">http://www.fgmorph.com/fg\_4\_21.php</a>)

**Rosgen Level III:** A classification described as a Stream State or condition for Stream Types earlier characterized in Level 2 as developed by Dave Rosgen. (<a href="http://www.fgmorph.com/fg">http://www.fgmorph.com/fg</a> 4 22.php)

**Schumm Stream Classification:** Nine subclasses of river channels defined on the basis of channel stability and the dominant mode of sediment transport developed by S.A Schumm. (http://pubs.usgs.gov/circ/1963/0477/report.pdf)

**Sensitive Species:** Those species which are often the first to decline in environments that experience anthropogenic disturbance and associated environmental stressors (Sandberg, 2014).

**Shear Stress:** The force applied by flowing water parallel to the stream bed (or bank). (<a href="http://www.phillywatersheds.org/what\_were\_doing/waterways-assessment/FGM">http://www.phillywatersheds.org/what\_were\_doing/waterways-assessment/FGM</a>)

**Sheyenne River Diversion:** A system of two existing diversion channels that divert the Sheyenne River around Horace and West Fargo, North Dakota. (<a href="http://www.westfargond.gov/Home/Departments/PublicWorks/FloodInformation/SheyenneDiversion">http://www.westfargond.gov/Home/Departments/PublicWorks/FloodInformation/SheyenneDiversion</a>.

<u>(nttp://www.westrargond.gov/Home/Departments/Publicworks/Floodinformation/SneyenneDiversion.</u>

**Significant effect**: An effect that is predicted to be above an identified threshold and/or an effect that was determined by the lead agencies to have a magnitude that is great based on the context and intensity of that effect.

Significant Nexus: A connection affecting the biological integrity of an adjacent federal navigable water.

**Sinuous:** A stream pattern that appears to meander back and forth along its corridor in a wavy form. (http://www.merriam-webster.com/dictionary/sinuous)

**Southern Embankment:** The embankment constructed between the diversion inlet control structure and the Clay/Wilkin county line.

**Special Flood Hazard Area (SFHA)**: An area having special flood, mudflow or flood-related erosion hazards and shown on a Flood Hazard Boundary Map (FHBM) or a Flood Insurance Rate Map (FIRM) Zone A, AO, A1-A30, AE, A99, AH, AR, AR/A, AR/AE, AR/AH, AR/AO, AR/A1-A30, V1-V30, VE or V. For the purpose of determining Community Rating System (CRS) premium discounts, all AR and A99 zones are treated as non-SFHAs. (FEMA)

**Species of Special Concern**: Although the species is not categorized as endangered or threatened, it is extremely uncommon in Minnesota, or has unique or highly specific habitat requirements and deserves careful monitoring of its status. May include species that were once threatened or endangered but now have increasing or protected, stable populations.

**Spoil Piles:** excavated materials consisting of topsoil or subsoils that have been removed and temporarily stored during the construction activity. (<a href="https://www.michigan.gov/documents/deq/deq-wb-nps-sp">https://www.michigan.gov/documents/deq/deq-wb-nps-sp</a> 250905 7.pdf)

**Staging Area:** The staging area is a Project component that is being used as a management tool for land use/development and application of mitigation by the United States Army Corps of Engineers (USACE), such as property acquisition. Zone 1 and Zone 2 comprise the area formerly known as the staging area. These areas will be used to define the federal requirements for land mitigation. The USACE would impose use and development limitations on lands where Project impacts produce more than 1 foot of stage for either the 100-year or the 500-year flood event. Zone 1 is a more restrictive inner area, while Zone 2 is a less restrictive outer area.

Taxa: Species.

**Temporal Loss:** The time it takes to re-establish vegetation, such as floodplain, that was lost due to disturbance. Temporal loss is greater the longer it takes to re-establish previously established vegetation.

**Threatened Species:** Those likely to become endangered in the foreseeable future throughout all or a significant portion of its range within Minnesota.

**Tieback Embankment:** The embankment constructed between the diversion inlet control structure and high ground in North Dakota, as well as the embankment constructed east-west along the Clay/Wilkin County line that ties into high ground in Minnesota.

**Tolerant:** Species that can withstand a broader range of diversity conditions in comparison to a sensitive species. (http://www.epa.gov/caddis/pecbo\_intro4.html)

**Turbidity:** The measure of the relative clarity of a liquid. (<a href="https://water.usgs.gov/edu/turbidity.html">https://water.usgs.gov/edu/turbidity.html</a>)

**Uncontrolled Inlets:** Inlets without flap gates.

Wadeable Stream: Streams, creeks and small rivers that are shallow enough to be sampled using methods that involve wading into the water. They typically include waters classified as 1st through 4th order (and sometimes 5th) in the Strahler Stream Order classification system (based on the number of tributaries upstream). (http://water.epa.gov/type/rsl/monitoring/streamsurvey/web qa 06.cfm#1)

Waters of the State: Waters of the State for Minnesota regulatory agencies are defined in Minnesota Statute 2008, section 115.01, subdivision 22 as "all streams, lakes, ponds, marshes, watercourses, …and all other bodies or accumulations of water…which are within…the state or any portion thereof.." also referred to as Public Waters.

**Watershed**: A geographic area from which water is drained by a river and its tributaries to a common outlet. A ridge or drainage divide separates a watershed from adjacent watersheds.

**Weir**: A low wall or dam built across a stream or river to raise the level of the water or to change the direction of its flow.

**Wetlands:** Lands transitional between terrestrial and aquatic systems where the water table is usually at or near the surface or the land is covered by shallow water.

Page Intentionally Left Blank

# 1.0 Introduction

#### 1.1 PROJECT BACKGROUND

The previously proposed Fargo-Moorhead (FM) Flood Risk Management Project was a dam and diversion channel system flood control project designed to divert flood waters around the cities of Fargo, Moorhead, and surrounding metropolitan areas. The FM Project called for the dam and associated staging area not be used until flood levels reached or exceeded the 10-year flood. Project components included, but were not limited to: a system of excavated channels; a channel inlet control structure; dam and tieback embankments; a non-gated culvert structure on Wolverton Creek; river control structures on the Red and Wild Rice Rivers; an upstream floodwater staging area (staging area); aqueducts and inlet structures on tributaries; levees and floodwalls in the FM metropolitan area; community ring levee; non-structural features (such as buy-outs, relocations, or raising individual, existing structures); recreational features (such as multipurpose trails and pedestrian bridges); and environmental mitigation projects located inside and outside the Project area.

The Minnesota Department of Natural Resources (DNR) prepared a state Environmental Impact Statement (EIS) for the Project. The EIS was completed in accordance with the provisions of the Minnesota Environmental Policy Act (MEPA; Minn. Stat. Ch. 116D) and concluded in June 2016 with DNR's EIS adequacy determination.

On February 18, 2016, prior to completion of the state environmental review process, the DNR received an application for a Dam Safety and Public Waters Work permit (2018-0386) for the FM Project, listing the Flood Diversion Board of Authority (the Diversion Authority) as the applicant. Based on the October 2016 Findings of Fact for the Dam Safety and Public Water Work Permit Application, the DNR denied the permit application for the proposed FM Project.

In early 2017, the Diversion Authority informally coordinated with DNR staff regarding the permit denial by engaging in work sessions aimed at addressing DNR's concerns and discussing potential options moving forward. Later in 2017, North Dakota Governor Doug Burgum and Minnesota Governor Mark Dayton created a joint task force to discuss flood control options and make recommendations. The task force created a technical advisory group that included engineers and staff from the Diversion Authority and DNR, among others. The technical advisory group presented the task force with engineering options to address concerns about project impacts.

The key variables discussed and decisions reached included:

- Level of Protection: Consensus on 100-year protection at 33,000 cubic-feet/second (cfs).
- Western Tieback: Consensus to shift the alignment to the west.
- Eastern portion of Southern Embankment: Recommendation to shift the Minnesota-side of the embankment at an angle so that it is relatively parallel to Wolverton Creek.
- Flows Through Town: Recommendation to design for a river stage of 37 feet through town.

- Northern Staging Area: Design feature that would move the northwest segment of the diversion channel closer to the metropolitan area in order to stage additional water in the northwest portion of the project area. The task force did not make recommendation for the alignment of the diversion.
- Southern Embankment: For the purpose of identifying a potential alignment recommendation, the technical advisory group considered three different options for the dam alignment. The task force did not make recommendation for the alignment of the embankment.

On March 16, 2018, after considering the recommendations of the task force and technical advisory group, and engaging in additional discussions with the DNR, U.S. Army Corps of Engineers (USACE), and Richland-Wilkin Joint Powers Authority, the Diversion Authority submitted a permit application for a revised FM Project, known as "Plan B". The Plan B project changes the alignments of the Southern Embankment alignment, the Eastern Tieback, and the Western Tieback. Plan B also allows more flows through town. These component changes result in a different inundation and staging area that was not analyzed in the 2016 EIS, and also result in modifications to, and elimination of, some project structures, such as the Comstock Ring Levee.

#### 1.2 NEED FOR A STATE OF MINNESOTA SUPPLEMENTAL ENVIRONMENTAL IMPACT STATEMENT

On June 29, 2016 the DNR issued an Adequacy Decision for the Fargo-Moorhead Flood Risk Management Project Final Environmental Impact Statement (EIS). This decision marked the completion of the environmental review process for the previously proposed project. On October 3, 2016 the DNR denied the Dam Safety and Public Water Works permits for the previously proposed project. As discussed above in Section 1.1, the Diversion Authority submitted a new Dam Safety application on March 16, 2018 for the newly-proposed Plan B Project. DNR compared the proposed changes to the Project elements that were evaluated in the 2016 EIS to the current Project proposal. The changes to the Project include:

- Approximately four miles of earth embankment associated with the Western Tieback alignment
  of the Dam/Southern Embankment was shifted about 45 degrees to the west to be oriented
  northeast to southwest to tie into high ground. Portions of this realignment are relocated over
  two miles from the previous configuration. This shift also changed the location of the Limited
  Service Spillway that is proposed as part of the embankment.
- Over five miles of earthen embankment in Minnesota has been relocated by 90 degrees to be
  oriented in a mainly north-south alignment just east of the Red River and west of Wolverton
  Creek. The length of the embankment in Minnesota has been increased by about two miles. This
  relocation changes the site of the proposed Red River Control Structure. Under the revised
  Project proposal, a non-gated culvert structure would allow Wolverton Creek to pass through
  the Eastern Tieback Embankment. Based on this relocation of the embankment in Minnesota,
  the City of Comstock ring levee has been removed from the Plan B proposed Project.
- The Dam/Southern Embankment has been modified in several areas. In the area around the Wild Rice River, the Embankment reaches south into what was previously the Staging Area, which also changes the location of the Wild Rice River Control Structure. In the area between the Wild Rice River and the Diversion Inlet Control Structure, the alignment has been shifted north into what was previously the protected area. The elevation of the top of the Dam/Southern Embankment has been reduced from 930.1 to 929.0 feet MSL NAVD 1988 and the associated 100-year flood event staging area elevation would be reduced from 922.2 to

921.0 feet MSL NAVD 1988. All of these changes would result in between a two and five mile upstream shift of the area that would be inundated by the proposed Project.

- The previous project proposed to begin operation at 17,000 cfs. The Plan B Project proposal indicates that operations would not begin until the combined flow at the Abercrombie and Enloe gages is 21,000 cfs, thus increasing the flow through town by 4,000 cfs under the Plan B Project proposal. Flow through town will be maintained at 37 feet measured at the USGS Fargo stream gage. Additional in-town flood protection measures would be needed to accommodate this flow through town.
- The Diversion Authority is currently proposing that the Project be evaluated using a 100-year flood event that is calculated with the full period of record (POR) hydrology. This flood event is approximately 33,000 cfs with a 41.3-foot river stage under existing conditions. The previous evaluation in the 2016 Final EIS used a 100-year flood event that was calculated with a wet period identified by an expert opinion elicitation panel (EOEP) that was approximately 34,700 cfs with a 42.1-foot river stage.

Minnesota Rules, part 4410.3000 Subpart 3A identifies the situations that require a Responsible Governmental Unit (RGU) to prepare a Supplemental EIS. The specific situations that are relevant to the 2018 permit application are:

Substantial changes have been made in the proposed project that affect the potential significant adverse environmental effects of the project; or

There is substantial new information or new circumstances that significantly affect the potential environmental effects from the proposed project that have not been considered in the final EIS or that significantly affect the availability of prudent and feasible alternatives with lesser environmental effects

The relocation of the Dam/Southern Embankment and associated change in locations of the Red River and Wild Rice River Control Structures would result in a different inundation area and construction footprints within the rivers than what was evaluated in the 2016 EIS.

Relocation of the Eastern and Western Tieback Embankments also result in approximately 25 square miles of different inundation area that were not evaluated in the 2016 EIS. These relocations also change approximately ten miles of embankment construction footprint area.

The change in operations from 17,000 cfs to over 21,000 cfs would require additional in-town flood protection measures that were not evaluated in the 2016 EIS.

Using the full period of record for determining the 100-year flood event is not a project change. However, this is a lower 100-year event than what was used to evaluate the Project in the 2016 EIS. Given that one of the articulated Project purposes was for 100-year flood accreditation for substantial portions of the Fargo-Moorhead Metropolitan Area, this change could potentially change how the Project (or project alternatives) would achieve one of the stated project purposes. As such, it could affect the availability of prudent and feasible alternatives.

The environmental review rules and guidance provided by the Environmental Quality Board do not define or attempt to describe what constitutes a "substantial" change. The 1988 Statement of Need and

Reasonableness for the revisions of the environmental review rules describes the intent of Minnesota Rules, part 4410.3100 Subpart 3A:

"Subparagraph one establishes the two situations in which a supplemental EIS may be necessary. In the first situation a project may be altered in scope such that the potential for significant adverse effects may be changed to a degree that it may cause a governmental unit with jurisdiction to reassess a revocable decision or to require additional information prior to making a decision yet outstanding..."

While the DNR denial of the 2016 permit application is not a revocable decision, the 2018 revision and resubmittal of the Plan B permit application is a clear indication that the Diversion Authority would like DNR to reconsider the 2016 application denial in light of these proposed Project changes.

These project revisions have changed the nature and location of certain Project features. Based on the above information, the DNR as RGU for this project has determined that these changes in location of potentially significant environmental effects, combined with the change in circumstance for evaluating the 100-year flood event, should be interpreted as "substantial and may affect the potential significant adverse environmental effects of the Project" (Minnesota Rules, part 4410.3000, subpart 3, item A(1)), and therefore warrant preparation of a Supplement Environmental Impact Statement (SEIS).

#### 1.3 SEIS PROCESS, SCOPE AND TIMELINE

The SEIS process, scope and timeline are established in Minnesota Rules parts 4410.3000, subpart 5; 4410.1500; 4410.2300 items D-J; 4410.2400; 4410.2500; and 4410.2600, subparts 2-10, 4410.2700 and 4410.2800. The rules dictate that the RGU shall prepare, distribute, and review the SEIS as described below.

#### 1.3.1 Process

- 1. Developing and sharing the topics and information to be studied:
  - a. The RGU will develop and adopt a scope for the SEIS document that is limited to information not addressed, or determined inadequately addressed, in the 2016 EIS, which could include impacts, alternatives, and mitigation measures.
  - b. Upon adopting a scope, the RGU distributes a notice of preparation of the SEIS for a 20-calendar day public comment period. This notice of preparation contains the following:
    - The title of the EIS being supplemented, the proposed time schedule for preparation, and its approximate date of completion;
    - The reason for needing the SEIS, including how changes in the proposed project may affect the potential significant environmental effects from the project or the availability of prudent and feasible alternatives; and
    - The scope of the SEIS including issues to be analyzed, alternatives to be examined, and studies to be undertaken.

Distribution of the preparation notice is required to be sent to all persons who received the 2016 final EIS, to all individuals or organizations on the EAW distribution list under Minn. R. part 4410.1500, and to any person who requested that a supplement be prepared under Minn. R. 4410.3000, subpart 4. The Minnesota Environmental Quality Board (EQB) shall publish a summary of the preparation notice in the EQB Monitor.

Minnesota Rules directs the RGU to give due consideration to written comments received within the 20-day publication period of the SEIS preparation notice. Written comments and a response shall be included in the draft SEIS (DSEIS).

2. Draft SEIS development and distribution:

Minnesota Rules direct the RGU to prepare and distribute a DSEIS for the purposes of receiving public comment.

- a. The RGU must hold a public, informational meeting not less than ten days after publication of notice in the EQB Monitor.
- 3. The RGU shall prepare and distribute a final supplement to an EIS in accordance with part 4410.2700.
- 4. Adequacy determination:
  - The RGU must determine the adequacy of the final EIS 120 days after publishing the Supplement EIS preparation notice is published in the EQB Monitor.
  - Interested persons may submit written comments on the adequacy of the final EIS
    to the RGU, during a ten business-day comment period after the final EIS is
    published in the EQB Monitor. The notice of availability of the final EIS shall indicate
    length of the comment period and when it expires.
  - An EIS shall be determined adequate if it:
    - A. addresses the potentially significant issues and alternatives raised in scoping so that all significant issues for which information can be reasonably obtained have been analyzed in conformance with Minnesota Rules part 4410.2300, items G and H;
    - B. provides responses to the substantive comments received during the draft EIS review concerning issues raised in scoping; and
    - C. was prepared in compliance with the procedures of the act and Minnesota Rules parts 4410.0200 to 4410.6500.
  - If the RGU determines that the EIS is inadequate, the RGU shall have 60 days in which to prepare an adequate SEIS. The revised SEIS shall be circulated in the same manner as accord with part 4410.2700, subpart 3.
  - The RGU then distributes within five days its adequacy decision to all persons who received copies of the final EIS. The decision is also published in the *EQB Monitor*.

#### 1.3.2 Scope

In accordance with Minnesota Rules 4410.3000 subpart 5A, the information presented in the SEIS focuses on the proposed Fargo-Moorhead Flood Risk Management Diversion Plan B Project.

Alternatives considered for inclusion must pass a multi-part test assessing first whether the alternative would meet the basic need for or purpose of the Project, and secondly whether the alternative is feasible. The third test determines if the alternative is potentially environmentally superior or similar to the Project and fourth, whether the economic, employment, or

sociological impacts of the alternative would be substantially superior. A detailed discussion of the SEIS alternative screening is located in Section 2.2.

On May 22, 2018, the DNR published the SEIS Preparation Notice in the EQB Monitor to identify potentially significant environmental effects and request a 20-day public comment period. The comment period extended from May 22, 2018 through June 11, 2018. A total of 46 comments were received and are categorized and included in Appendix A. DNR considered these comments in revising the issues identified in the Preparation Notice for evaluation in the SEIS.

#### 1.3.3 Timeline

Minnesota Rules part 4410.3000, subpart 6 establishes that a determination of adequacy must be made within 120 calendar days of the order for preparation of the supplement, unless an extension is consented to by the proposer and RGU or directed by the governor for good cause. The SEIS process began on May 22, 2018 with the Preparation Notice publication.

#### 1.4 PURPOSE AND NEED

The Red River basin in eastern North Dakota and along the western Minnesota border has a long history of flooding due to the unique hydrology of the area. This unique hydrology includes an expansive floodplain that serves as an important natural resource for water conveyance and water storage. Three large rivers; the Red River, the Wild Rice River, and the Sheyenne River; converge in the F-M area and contribute to extensive flooding. This prompted studies, analysis, and engineering design to develop a plan to manage the flood risk in the F-M area, known as the Fargo-Moorhead Flood Risk Management Project.

The Fargo-Moorhead area is a major health, education, cultural, and commercial center for the region, and the Project will reduce flood risk for hospitals, schools, businesses, and government infrastructure. The Project will reduce flood risk for the lives and property of people within the Fargo-Moorhead metropolitan area, as well as reduce the frequency of the disruptions and risks associated with emergency flood fights.

The proposer has not changed the purpose and need statement from the 2016 EIS. When assessing the viability of various alternatives to include in the SEIS, the DNR considered the fundamental need for the Project in addition to the environmental and socioeconomic merits of each alternative.

The following purpose and need statements were developed by the Diversion Authority to meet the needs of the state environmental review process and are not the same as those used in the Final Feasibility Report and Environmental Impact Statement (FFREIS).

The purpose of the Project is to reduce flood risk, flood damages, and flood protection costs related to flooding in the F-M metropolitan area. To the extent technically and fiscally feasible, the Project will:

- Reduce flood risk potential associated with a long history of frequent flooding on local streams including the Red River, Sheyenne, Wild Rice, Maple, Rush and Lower Rush Rivers passing through or into the F-M metropolitan area,
- Qualify substantial portions of the F-M metropolitan area for 100-year flood accreditation (i.e., meets the standard to be shown on Flood Insurance Rate Maps as providing protection) by

- the Federal Emergency Management Agency (FEMA) under the National Flood Insurance Program; and
- Reduce flood risk for floods exceeding the 100-year flood or greater, given the importance of the F-M metropolitan area to the region and recent frequencies of potentially catastrophic flood events.

#### 1.5 GOVERNMENT APPROVALS AND FEDERAL REGULATORY PROGRAM AND LAW REQUIREMENTS

The EIS provides information and evaluation on potential environmental impacts resulting from the Project, as well as identifies the possible need for additional mitigation measures. The EIS is not a decision-making document, but is to be used by governmental units as information and a guide for the permitting process (Minnesota Rules, part 4410.0300: Authority, Scope, Purpose, and Objectives). All Minnesota local and state government bodies identified in an environmental impact statement with permitting authority shall consider the report in making any decision to authorize the project according to Minnesota Rules, part 4410.7055. Also, if an EIS is required for a governmental action (defined by Minnesota Rules, part 4410.0200, subpart 33); no permits or approvals may be granted, nor can a project begin until environmental review is completed, including an EIS Determination of Adequacy by the DNR, according to Minnesota Rules, part 4410.3100.

Although the EIS provides information for use in permit issuance or denial, it is not required to gather or present all necessary permit-related information. Additional information may be required as part of the various permitting processes depending on the permit and the permitting authority. A Determination of Adequacy does not mean a permit will be granted.

The permits and approvals required or potentially required for the Plan B Project are listed in Table 1-1 and includes the same required permits as the Project design assessed by the 2016 EIS. Prior to Project implementation, the non-Federal sponsors are required to comply with all applicable federal and state laws and regulations (USACE, 2011b). The USACE has indicated regulations would be followed as required by federal law, and that they would continue to work with state and local entities for Project implementation.

Table 1-1 Summary of Federal, State and Local Permits, Approvals, and Federal Regulatory Programs and Laws Related to Plan B

| -           |      |        |       |
|-------------|------|--------|-------|
| $-\Delta d$ | lora | l Ager | CIDC  |
| ıcu         | ıcıa | 1 7251 | いししこう |

| Permit/Approval/Compliance    | Governing Agency                | Responsibility             |
|-------------------------------|---------------------------------|----------------------------|
| Clean Water Act – Section 404 | USACE                           | Non-Federal Sponsor if     |
|                               |                                 | constructed by Non-Federal |
|                               |                                 | Sponsor1                   |
| Section 7 of the Endangered   | United States Fish and Wildlife | USACE                      |
| Species Act Coordination      | Service (USFWS)                 |                            |
| Executive Order 11988:        | USACE                           | USACE                      |
| Floodplain Management         |                                 |                            |
| Rivers and Harbors Act of     | USACE                           | Non-Federal Sponsor if     |
| 1899 – Sections 9 and 10      |                                 | constructed by Non-Federal |
|                               |                                 | Sponsors                   |

| Permit/Approval/Compliance | Governing Agency               | Responsibility       |
|----------------------------|--------------------------------|----------------------|
| Conditional Letter of Map  | FEMA                           | Non-Federal Sponsors |
| Revision (CLOMR)           |                                |                      |
| Letter of Map Revision     | FEMA                           | Non-Federal Sponsors |
| (LOMR)                     |                                |                      |
| Prime and Unique Farmlands | Natural Resources Conservation | USACE                |
|                            | Service                        |                      |

State Agencies: North Dakota

| Permit/Approval/Compliance  | Governing Agency   | Responsibility       |
|---|--|----------------------|
| Clean Water Act – Section 401<br>Certification, Water Quality -<br>ND | North Dakota Department of<br>Health (NDDH)  | USACE                |
| Dewatering Permit   | NDDH   | Contractor           |
| NPDES Stormwater Permit   | NDDH   | Contractor/Owner     |
| Aquatic Nuisance Species Rule   | North Dakota Game and Fish Dept.   | Contractor           |
| Memorandum of Understanding   | North Dakota Department of Transportation (NDDOT)  | Non-Federal Sponsors |
| Permit(s) for work in right-of-<br>way                                | NDDOT  | Non-Federal Sponsors |
| Section 106 Consultation  | Archaeology and Historic<br>Preservation Division, State<br>Historical Society of North Dakota | USACE                |
| Waters Drain Permit   | North Dakota State Water<br>Commission (ND State Water<br>Commission)                          | Non-Federal Sponsors |
| Construction Permit   | North Dakota Office of State<br>Engineer   | Non-Federal Sponsors |
| Sovereign Lands Permit  | North Dakota Office of State<br>Engineer   | Non-Federal Sponsors |
| Surface Drain Permit  | North Dakota Office of the State<br>Engineer   | Non-Federal Sponsors |

State Agencies: Minnesota

| Permit/Approval/Compliance   | Governing Agency                | Responsibility |
|------------------------------|---------------------------------|----------------|
| Dam Safety Permit            | Minnesota Department of Natural | Non-Federal    |
|                              | Resources (DNR)                 | Sponsors       |
| Water Appropriations Permit  | DNR                             | Non-Federal    |
|                              |                                 | Sponsors       |
| Work in Public Waters Permit | DNR                             | Non-Federal    |
|                              |                                 | Sponsors       |
| Burning Permit               | DNR                             | Non-Federal    |
|                              |                                 | Sponsors       |

| Permit/Approval/Compliance           | Governing Agency             | Responsibility |
|--------------------------------------|------------------------------|----------------|
| Infested Waters Permit               | DNR                          | Non-Federal    |
|                                      |                              | Sponsors       |
| Prohibited Invasive Species Permit   | DNR                          | Non-Federal    |
|                                      |                              | Sponsors       |
| Cooperative Construction Agreement   | Minnesota Department of      | Non-Federal    |
|                                      | Transportation (MNDOT)       | Sponsors       |
| Clean Water Act (CWA) – Section 401  | Minnesota Pollution Control  | USACE          |
| Certification, Water Quality – MN    | Agency (MPCA)                |                |
| NPDES Stormwater Construction Permit | MPCA                         | Contractor/O   |
|                                      |                              | wner           |
| Section 106 Consultation             | Minnesota State Preservation | USACE          |
|                                      | Historic Office              |                |

Counties: Minnesota

| Permit/Approval/Compliance  | Governing Agency                          | Responsibility       |
|-----------------------------|---|----------------------|
| Floodplain                  | Clay County, Minnesota                    | Non-Federal Sponsors |
| MN Wetland Conservation Act | Clay Soil and Water Conservation District | Non-Federal Sponsors |
| MN Wetland Conservation Act | Wilkin County, Minnesota                  | Non-Federal Sponsors |

Townships: North Dakota

| Permit/Approval/Compliance                        | Governing Agency         | Responsibility |
|---|--------------------------|----------------|
| Building Permit                                   | Harwood Township, North  | Non-Federal    |
|   | Dakota                   | Sponsors       |
| Floodplain Permit                                 | Harwood Township, North  | Non-Federal    |
|   | Dakota                   | Sponsors       |
| Conditional Use Permit -Site Approval for General | Mapleton Township,       | Non-Federal    |
| Ground Excavation                                 | North Dakota             | Sponsors       |
| Conditional Use Permit -Site Approval for General | Pleasant Township, North | Non-Federal    |
| Ground Excavation                                 | Dakota                   | Sponsors       |
| Conditional Use Permit -Site Approval for General | Warren Township, North   | Non-Federal    |
| Ground Excavation                                 | Dakota                   | Sponsors       |

Townships: Minnesota

| Permit/Approval/Compliance | Governing Agency      | Responsibility       |
|----------------------------|-----------------------|----------------------|
| Interim Zoning Ordinance   | Holy Cross, Minnesota | Non-Federal Sponsors |

Municipalities: North Dakota

| Permit/Approval/Compliance | Governing Agency               | Responsibility          |
|----------------------------|--------------------------------|-------------------------|
| Floodplain Permit          | City of Fargo, North<br>Dakota | Non-Federal<br>Sponsors |
| Stormwater Permit          | City of Fargo, North<br>Dakota | Non-Federal<br>Sponsors |

| Permit/Approval/Compliance                        | Governing Agency          | Responsibility |
|---|---------------------------|----------------|
| Conditional Use Permit -Site Approval for General | City of Horace, North     | Non-Federal    |
| Ground Excavation                                 | Dakota                    | Sponsors       |
| Conditional Use Permit                            | City of West Fargo, North | Non-Federal    |
|   | Dakota                    | Sponsors       |
| Conditional Use Permit -Site Approval for General | City of Argusville, North | Non-Federal    |
| Ground Excavation                                 | Dakota                    | Sponsors       |

# Municipalities: Minnesota

| Permit/Approval/Compliance | Governing Agency            | Responsibility       |
|----------------------------|-----------------------------|----------------------|
| Floodplain Permit          | City of Moorhead, Minnesota | Non-Federal Sponsors |
| Stormwater Permit          | City of Moorhead, Minnesota | Non-Federal Sponsors |

# Other Jurisdictions

| Permit/Approval/Compliance    | Governing Agency                                 | Responsibility |
|-------------------------------|--|----------------|
| Application to Drain          | Cass County Joint Water Resource District, North | Non-Federal    |
|                               | Dakota (Cass County Joint WRD)                   | Sponsors       |
| Construction/Floodplain       | Buffalo-Red River Watershed District, Minnesota  | Non-Federal    |
| Approval                      | (BRRWD)  | Sponsors       |
| Two Rivers Watershed District | Two Rivers WD, Minnesota                         | Non-Federal    |
| (WD) Application              |  | Sponsors       |

<sup>&</sup>lt;sup>1</sup>A section 404 permit would be required for construction of the Project if construction is completed by an entity other than the USACE as they are the governing agency. However, the USACE is required to adhere to Section 404 requirements for construction.

# 2.0 Plan B and Alternatives

The previously-proposed Project would primarily serve the Fargo-Moorhead (F-M) area as described in the 2016 Final EIS. This chapter provides updated descriptions and discussion on Plan B and alternatives considered. Section 2.2.1 provides an Alternatives Screening Summary to describe the alternatives and the criteria used to determine if a Supplemental EIS (SEIS) analysis was warranted.

#### 2.1 PLAN B OVERVIEW

The previously-proposed Project was described in detail in the 2016 Final EIS section 2.1.1. Many of the Plan B components are similar to those from the previously-proposed Project. The Plan B Project changes the alignment of the Southern Embankment, the Eastern Tieback and the Western Tieback (Figure 1). Plan B allows more flows through town. These component changes result in a new inundation area, and result in modifications to, and elimination of, some project structures.

Direct disturbance of approximately 9,200 acres would occur with construction of the Plan B components. Project operation would increase the depth and duration of existing flooded areas in portions of the project area. Any land that becomes flooded (including areas that are flooded without the Project), regardless of depth, during Project operation is referred to as inundation area(s) for this SEIS. A 1-percent chance flood (100-year flood), with construction and operation of the Project, has the potential to create an inundation area totaling approximately 123,954 acres, of which 111,905 acres would be inundated with or without the Project and 12,049 acres would be new inundation (see Figure 2).

Going east to west, the Eastern Tieback would extend from high ground in Minnesota along the Clay/Wilkin county line to near U.S. Highway 75 south of Comstock, Minnesota. The dam/Southern Embankment would extend from this point to the diversion inlet control structure. The Western Tieback would start at the Diversion Inlet Control Structure and head in a southwesterly direction along a high ridge. The Western Tieback, Eastern Tieback dam/Southern Embankment, and control structures would impound water in the inundation areas and would be designed to meet USACE dam safety standards. Also, the embankments, tiebacks and control structures collectively fall within the definition of a Class I dam under Minnesota Rules, part 6115.0340.

As proposed, Plan B would retain an approximate 30-mile long diversion channel on the North Dakota side of the F-M area. Plan B would also include about 20 miles of dam/southern embankment and Tieback Embankments. When operated, Plan B would divert a portion of the flows from the Red, Wild Rice, Sheyenne and Maple Rivers, intercept flow at the Lower Rush and Rush Rivers, and return it to the Red River downstream of the F-M urban area. Operation of the Red and Wild Rice River control structures would occur when it becomes known that a stage of 37.0 feet would be exceeded at the United States (U.S.) Geological Survey (USGS) gage in Fargo (Fargo gage). At this stage, the flow through Fargo would be approximately 21,000 cubic feet per second (cfs). A flow of 21,000 cfs at the Fargo gage is approximately a five-percent chance flood (i.e., 20-year flood). Operation begins by partially closing the gates at the Red River and Wild Rice River control structures. Once the gates are partially closed, water would begin to accumulate in the inundation areas.

The Project would remove large portions of existing floodplain downstream of County Road 16 and within the F-M area downstream of the tieback embankment. This would reduce flood damages and flood risk in the F-M urban area, but it would not completely eliminate flood risk. The Project would reduce flood stages on the Red River in the cities of Fargo and Moorhead and would also reduce stages on the Wild Rice, Sheyenne, Maple, Rush and Lower Rush Rivers between the Red River and the diversion channel. When the Project operates, the stage from a 100-year flood on the Red River would be reduced from approximately 41.3 feet (assuming emergency levees confine the flow) to 37.0 feet at the Fargo gage.

#### 2.1.1 Detailed Project Description

Components of Plan B are described below in terms of whether they changed from the previously-proposed Project. Many of the components can be viewed on the Project Component Map (Figure 1).

#### 2.1.1.1 Dam

A "dam" is an artificial barrier that may impound water, so the "dam" includes the control structures and tiebacks, and collectively fall within the definition of a Class I dam under Minnesota Rules, part 6115.0340. Regulated dams subject to existing dam safety rules are defined in Minnesota Rules, part 6115.0320, subpart 5, and typically include dams with a height of greater than six feet and an impoundment volume greater than 15 acre-feet. The control structures are gated structures that span the river and control the flow of water downstream and include the Red River control structure, the Wild Rice River control structure, and the diversion inlet control structure. The embankments are raised structures constructed of soil and include the dam/Southern Embankment and both the western and Eastern Tieback embankments.

#### Dam/Southern Embankment

The Southern Embankment was called the tieback embankment for the previously-proposed dam. The embankment formerly extended from the diversion inlet control structure east into Minnesota. Plan B adds a square-shaped jog cutout to the north in the alignment (what was previously described as Storage Area #1 in USACE alternative analyses). Starting near the diversion inlet control structure, the alignment travels east for about 0.6 miles, then the alignment jogs north for about 1.7 miles, then east for about 2.2 miles, then south for about 2.5 miles, before meeting up again very near the previously-proposed alignment just west of the Wild Rice River control structure. The purpose of this jog is to store additional water.

The Southern Embankment alignment in Minnesota previously extended easterly from the Red River control structure. The Plan B alignment of the Southern Embankment in Minnesota would extend in a southerly direction roughly parallel with Wolverton Creek and ending just north of the Clay/Wilkin county line. The crest of the embankment in Minnesota would have an elevation of 929.0 feet at the north end and would transition up to an elevation of 931.0 feet at the south end.

#### Western Tieback

The Western Tieback previously extended directly south. The Plan B Western Tieback would extend in a southwesterly direction towards the Sheyenne River, as shown in Figure 1. The previous location of the Western Tieback assumed that a portion of Cass County Road 17 would serve as a dam embankment, but this is no longer the case. The proposed alignment of the

Western Tieback would not follow an existing road. However, as proposed with the previous alignment, a portion of the Western Tieback would be constructed at the maximum pool elevation. The portion of the Western Tieback constructed at the maximum pool elevation would only be overtopped in the event of a significant gate failure at one of the control structures during greater than 0.2 percent ACE flood events.

Specifically, the Western Tieback crest profile would transition from 931.0 feet just southwest of the Diversion Inlet Control Structure down to the maximum pool elevation, which would be no greater than 924.0 feet. The crest would remain at an elevation no greater than 924.0 feet for approximately 3,800 feet in a southwesterly direction until a natural ridge is intersected. At the natural ridge the crest would rise to an elevation of 929.0 feet to again provide at least 5 feet of freeboard. The crest would remain at an elevation of 929.0 feet in a southwesterly direction until natural ground having an elevation of 929.0 feet is reached. This occurs approximately 1,200 feet west of County Road 36 (168th Avenue SE).

# Eastern Tieback and Wolverton Creek Structure

The Eastern Tieback runs east-west in Minnesota, as shown in Figure 1, and would be located approximately 500 feet north of the Wilkin/Clay County line. This section would begin as a transition from an elevation of approximately 931.0 feet to an elevation of 926.0 feet at Highway 75. This transition would not require a raise of the Highway 75 roadway profile. Between Highway 75 and the eastern edge of the Burlington Northern Santa Fe Rail Lines (BNSF) railroad embankment, the Eastern Tieback would be built to an elevation of 925.9 feet. The railroad embankment elevation would not need to be altered as part of this plan. Between the eastern edge of the railroad and natural high ground to the east of Wolverton Creek, the embankment would be built to an elevation of 924.3 feet. The eastern edge of this reach would tie-in to ground that is naturally at an elevation of 924.3 feet. Because the alignment would cross Wolverton Creek, a non-gated culvert structure would be installed at the Wolverton Creek crossing location. The culvert size was selected to ensure water surface elevations would not increase for the 100-year and 500-year flood events. Figure 3 displays the preliminary plan and profile drawings for the Wolverton Creek Crossing.

The Eastern Tieback embankment elevations were selected to allow flow to overtop during the Probable Maximum Flood (PMF) event. However, flows passing over the embankment and through the culverts during the PMF event would not be greater than the flows passing through this location under existing conditions, ensuring that PMF water surface elevations in Comstock would not increase.

The lengths of the Plan B dam components compared to the previously-proposed Project are summarized in Table 2-1, below.

Table 2-1 Dam Component Length in Feet/Miles

| Project Component            | Original Plan | Plan B       | Approximate |
|------------------------------|---------------|--------------|-------------|
|                              | (feet/miles)  | (feet/miles) | Change      |
| Western Tieback              | 16,745/3.2    | 16,462/3.1   | -1.7%       |
| Diversion Inlet to Red River | 33,737/6.4    | 49,179/9.3   | 31.4%       |
| Red River to the East        | 33,608/6.4    | 40,759/7.7   | 17.5%       |
| Total Length                 | 84,090/15.9   | 106,400/20.2 | 21.0%       |

#### 2.1.1.2 Red River and Wild Rice River Control Structures

The updated dam alignment changes the potential location of the Red River Structure (RRS) and Wild Rice River Structure (WRRS). The proposed location of the Red River Structure is approximately two-thirds of a mile (straight-line distance) south of the previously-proposed location on the North Dakota side of the Red River. While the proposed location has changed, the design of the Red River Structure is expected to be very similar to what had been previously-proposed. The structure is expected to consist of three tainter gates, each having a width of 50 feet and a sill elevation of 873.0 feet. Figure 4 shows the preliminary plan for the Red River Structure and Figure 5 shows the preliminary profiles.

The new proposed location of the Wild Rice River Structure is approximately one mile (straight-line distance) southwest of the previously-proposed location. While the proposed location has changed, the design of the Wild Rice River Structure is expected to be very similar to what had been proposed previously. The structure would consist of two tainter gates, each having a width of 40 feet and a sill elevation of 886.6 feet. Figure 6 shows the preliminary plan for the Wild Rice River Structure and Figure 7 shows the preliminary profiles.

#### 2.1.1.3 Connecting Channel

Prior to Plan B, the connecting channel would have provided the geometry necessary to convey large flows to the Diversion Inlet Structure (DIS) for extreme flood events and aid with pool drawdown as well serving as the path for local drainage. With the Plan B alignment, these needs would be accomplished differently. Conveying large flows to the DIS would be accomplished by an arc of excavation upstream of the DIS, not a long channel (the connecting channel). The borrow ditch along the south side of the dam will serve as the path for local drainage and will aid with pool drawdown.

#### 2.1.1.4 Diversion Inlet Control Structure

The Diversion Inlet Control Structure (DIS) for Plan B would be designed the same as described for the previously-proposed Project. The location of the diversion inlet control structure would change slightly; it would be located where the diversion channel crosses Cass County Highway 17 in the southwest quarter of Section 32, Stanley Township, Cass County, North Dakota, as shown in Figure 1. Conditions on the Red, Wild Rice, Sheyenne, and Maple Rivers were proposed to be monitored to determine gate operation need and minimize downstream impacts. Plan B will expand monitoring to include the Rush Rivers and Wolverton Creek.

#### 2.1.1.5 Staging Area

The USACE has expanded the definition of the term "staging area" to include two zones: Zone 1 and Zone 2. However, the relative area still serves the same purpose:

"...a defined area immediately upstream of the dam. When the project is operated, water will be temporarily detained in the staging area to minimize impacts downstream of the diversion outlet. The staging area encompasses the area where the Project increases the 100-year flood water surface elevation by 1 foot or more over existing conditions and encroachment must be prevented to preserve operability of the project. The staging area is a Project component that is being used as a management tool for land use/development and application of mitigation by the USACE, such as property acquisition, easements, and programmatic agreements, and it does not constitute the total area affected by Project operation."

Zones 1 and 2 would be used to define the federal requirements for land mitigation. The USACE would impose use and development limitations on lands where Project impacts produce more than 1 foot of stage for either the 100-year or the 500-year flood event. Zone 1 is a more restrictive inner area, while Zone 2 is a less restrictive outer area.

As with the previously-proposed Project, there are areas outside of the zones that would become newly-inundated or would experience additional depths of flooding as a result of Project operation. The majority of these inundated areas outside the zones would experience less than one foot of additional flood depth and are not considered part of the required volume for Project operation. For the purposes of the EIS, the term "staging area" or "zones" is used when referring to a Project component. The term "inundation area(s)" is used to describe any land that becomes flooded, regardless of depth. "Inundation area" is not tied to any specific flood event or to the Project or Project alternatives.

The Plan B "staging area" would be shifted slightly north and west due to changes to the tieback and embankment locations and allowing more flows through town. The "staging area" boundary under Plan B is a little smaller than with the previously-proposed Project. With the previously-proposed Project, roughly 32,000 acres was required for water storage for Project operation. Plan B requires about 4,000 fewer acres (i.e., 28,000 acres) for Project operation water storage. In order to minimize downstream impacts, the previously-proposed Project required an additional 150,000 acre-feet of storage; whereas Plan B reduces this additional storage to approximately 110,000 acre-feet.

#### 2.1.1.6 Diversion Channel

The diversion channel features for Plan B are the same as those described for the previously-proposed Project.

#### 2.1.1.7 Maple River and Sheyenne River Aqueducts

The Maple River and Sheyenne River aqueducts for Plan B are the same as those described for the previously-proposed Project.

# 2.1.1.8 Lower Rush River and Rush River Rock Ramps

The Lower Rush River and Rush River spillways for Plan B are the same as those described for the previously-proposed Project.

#### 2.1.1.9 Inlets, Ditches, and Smaller Control Structures

The proposed locations and flow paths of the drainage ditches within the upstream inundation area have been modified from the previously-proposed Project and currently-proposed structures are described in detail in Appendix C.

Gravity drainage is the method of drainage upstream of the dam, and there is no planned pumping. Existing roadside ditches, legal drains, legal ditches, road crossings, and railroad crossings would continue to provide drainage. Where the Southern Embankment (the entire dam including the Western Tieback and the Eastern Tieback) intercepts drainage, ditches constructed along to the Southern Embankment would direct flow to the Wild Rice River, Red River, Wolverton Creek, or the Diversion Inlet Structure (see Appendix C for figures (5 and 6)

showing the drainage paths provided by the ditches along the dam and figures (7, 9, 11 and 13) showing the vertical profiles of these ditches.)

On the North Dakota side, Cass County Drain 27 would be intersected by the Southern Embankment. The portion of Drain 27 south of the Southern Embankment would no longer flow north through the City of Fargo, but would flow east and south parallel with the Southern Embankment and outlet just south of the Wild Rice River Structure during periods when the Project is not operating.

On the Minnesota side, the Southern Embankment would be realigned such that it follows relatively high ground from the Red River to Highway 75. Then, it would extend south to a location that is approximately 500 feet north of the Clay/Wilkin County border, at which point the Eastern Tieback would extend east across Wolverton Creek to a location of high ground. This new proposed alignment would eliminate the need for many local drainage pattern changes. A non-gated culvert structure through the Eastern Tieback Embankment would allow Wolverton Creek to flow through its existing channel. All other tributaries would drain away from the proposed alignment. A local ditch would be constructed on either side of the Eastern Tieback to drain local water to Wolverton Creek. All water adjacent to the Southern Embankment would flow in a local drainage ditch parallel to the Southern Embankment that would then be directed toward the Red River.

#### 2.1.1.10 Oxbow/Hickson/Bakke Ring Levee

Without flood protection, under Plan B operation, the city of Oxbow, village of Hickson, and Bakke Subdivision (OHB) in North Dakota would be inundated between 2.5 and 6 feet during a 100-year flood. A ring levee is proposed as part of the Project to protect these communities from inundation. This ring levee was also part of the previously-proposed Project. There are no anticipated changes to the top of levee elevation for the OHB Levee, nor are there any anticipated changes with the interior drainage system. The design water surface elevation remains at 922.5, and the top of levee elevation remains at 927.6. The 100-year flood peak water surface elevation with Plan B has decreased about one foot, but the 500-year flood has increased about 0.4 feet. The interior drainage system was designed for gravity flow conditions into the Red River, and pumped conditions into the Red River. The Plan B changes are not anticipated to affect the operation and performance of these two conditions.

#### 2.1.1.11 Comstock Ring Levee

The community of Comstock, Minnesota would have been located on the "wet" side of the dam under the previously-proposed Project. Plan B would locate Comstock on the "dry" side of the dam; therefore, this project component is not included as part of Plan B.

#### 2.1.1.12 Floodwalls and In-Town Levees

One of the major changes for Plan B as compared to the previously-proposed Project includes allowing water to flow through the Fargo-Moorhead urban area (Flow Through Town) that would result in a river stage (RS) of 37' at the USGS Fargo stream gage during the 100-year flood event. This equates to a discharge of approximately 21,000 cfs at the Fargo gage. Plan B would include floodwalls and levees in Fargo and Moorhead, which would provide protection for RS37'. The in-town levees would be such that Federal Emergency Management Agency (FEMA) would be able to accredit the levees for the 100-year flood once the Plan B Project is complete.

A number of the in-town levee features have been designed and constructed as part of the previously-proposed Project and do not require modifications to accommodate RS37'. These include the following features:

- Maintain certification of existing 4<sup>th</sup> Street levee (Fargo)
- Certification of the existing Ridgewood/VA levee (Fargo)
- Certification of the existing project area F1 levee (Moorhead)
- Certification of the Mickelson Field levee and Mickelson Levee Extension (Fargo)
- Certification of El Zagal levee/flood wall (Fargo)
- Certification of the 2<sup>nd</sup> Street/Downtown levee/flood wall project (Fargo)
- Certification of the existing Woodlawn Area levee (Moorhead)
- Certification of the existing Horn Park Area levee and flood wall (Moorhead)

In addition to the measures identified above, there are a number of flood protection measures that have been or are being designed and constructed by the cities of Fargo and Moorhead using state and local funding that would address areas with ground elevations below the minimum freeboard height (RS37' plus 2.5 ft) associated with Plan B. The unconstructed in-town measures are addressed in Chapter 4, Cumulative Potential Effects.

#### 2.1.1.13 Transportation, Utility and Drainage Features

A Transportation Master Plan has been prepared for Plan B and is included as Appendix D. As part of Plan B, Interstate 29 would be raised within the staging area. Additional roads, including 3rd Street South, 140th Avenue South and 160th Avenue South in Clay County, Minnesota and 168th Avenue Southeast, Cass County Highway 81 and Cass County Highways 16/17 in Cass County, North Dakota would be raised where they cross the dam/Southern Embankment, but the remaining portions of these roads would not be raised. Portions of the remaining roads within the staging area would be inundated for a period of time during project operation. With Plan B, no grade raises are planned for U.S. Highway 75 nor the BNSF Moorhead Subdivision rail line. After completion of the Project, all parcels of land would continue to have direct access from an adjacent road. The following are major transportation feature changes associated with Plan B when compared to the previously-proposed Project:

- Interstate 29 Slight reduction in the amount of grade raise with Plan B.
- U.S. Highway 75 No grade raise needed with Plan B.
- BNSF Moorhead Subdivision Rail Line No grade raise needed with Plan B.
- Clay County, Minnesota:
  - Clay County Highway 7 No Southern Embankment/dam crossing required with Plan B.
  - Clay County Highway 61 No Southern Embankment/dam crossing required with Plan B.
  - 3<sup>rd</sup> Street South Southern Embankment/dam crossing proposed as part of Plan
     B, but not as part of previously-proposed Project.
  - 140<sup>th</sup> Avenue South Southern Embankment/dam crossing proposed as part of Plan B, but not as part of previously-proposed Project.
  - 160<sup>th</sup> Avenue South Southern Embankment/dam crossing proposed as part of Plan B, but not as part of previously-proposed Project.
  - City of Comstock ring levee and associated roadway modifications is not required as part of Plan B.

- Cass County, North Dakota
  - 168<sup>th</sup> Avenue Southeast Southern Embankment/dam crossing proposed as part of Plan B, but not as part of previously-proposed Project.
  - Cass County Highway 81 Southern Embankment/dam crossing proposed as part of Plan B and the previously-proposed Project.
  - Cass County Highway 16 Southern Embankment/dam crossing proposed as part of Plan B, but not as part of the previously-proposed Project. A portion of the roadway would be located in the upstream staging area for Plan B, but was not for the previously-proposed Project.
  - Cass County Highway 17 A portion of the roadway would be located in the upstream staging area for Plan B, but was not for the previously-proposed Project.
  - Cass County Highways 16/17 Requires re-alignment for Plan B to accommodate the Diversion Inlet Structure (also required for the previously-proposed project).

Within the benefited area, approximately 4.4 miles of roadway were identified for improvement in North Dakota at RS37 feet, with a maximum grade raise height of 1.5 feet. While in Minnesota, approximately 4.0 miles of roadway were identified to be impacted at RS37 feet with a maximum grade raise height of approximately 4 feet.

# 2.1.1.14 Project Operation

An Operation Plan is being prepared by the USACE in order to provide a summary of water control management activities associated with the Fargo-Moorhead Metropolitan Area Flood Risk Management Project. The Operation Plan was not complete at the time of this SEIS publication. The Plan will relate to the hydraulic and hydrologic aspects of Plan B, and will identify actions that will be included in the Water Control Manual for the project prior to completion of the project. The water control management activities may be revised as detailed design proceeds, or through the Adaptive Management Monitoring Plan (AMMP) that would be included for Plan B.

A summary of project operations was included within the Hydrology and Hydraulics Report attachment of the 2018 MN DNR Dam Safety/Public Water permit application (Appendix C). As described in the project operations section:

Modifications to the Southern Embankment alignment and the decision to use a 37-foot stage through town through the 1% ACE event and a stage of 40 feet through town up through the 0.2% ACE event have resulted in modifications to the operation plan. Results presented in the 2018 SEA are based on an approximated operations plan, which continues to be addressed and refined. Therefore, it is likely that slightly different impacts than those reported in this document will occur in future modeling after the full operation plan is implemented. The Project operation plan described below is the intended full operation plan that will be incorporated into the hydraulic models prior to making any final determinations of pool levels and extents, real estate requirements, cultural impacts, gated structure design, and Western Tieback and Eastern Tieback design.

During times of normal river flow (i.e., no flooding) and for all flood events where the stage through town would not exceed 37.0 feet (produced during a flow of 21,000 cfs): 1) the RRS and WRRS will remain completely open, and 2) the gates at the DIS will be essentially closed (local drainage ditch runoff will be allowed through the structure prior to the event). To determine if the stage would exceed 37.0 feet (flow of 21,000 cfs), the sum of the flows at USGS Gage 0505152130 (Red River of the North at Enloe, ND) and USGS Gage 05053000 (Wild Rice River near Abercrombie, ND) will be evaluated. An analysis of historical floods indicates close to a 1:1 relationship between the sum of the Enloe gage and Abercrombie gage flows and the future flow at USGS Gage 05054000 (Red River at Fargo, ND), indicating that the combined flow at these two gages is a good predictor for the flows at the Fargo gage. Therefore, operation of the RRS and WRRS will only begin when the combined flow at Enloe/Abercrombie reaches 21,000 cfs. It is noted that a flow of 21,000 cfs is approximately a 5% ACE event (20-year flood) at the Fargo gage, meaning that only flow events less frequent than the 5% ACE will require operations.

On the rising limb of a typical flood hydrograph, when the total flow at the Enloe/Abercrombie gages is 21,000 cfs, the total flow passing through town at the same point in time will likely be between 10,000 cfs and 15,000 cfs, depending on how quickly the flows at Enloe/Abercrombie are rising and how much flow is contributed by Wolverton Creek. Historically, the travel time for peak flows from Enloe/Abercrombie to Fargo is approximately two days. Beginning gate operations before the flows into the benefitted area exceed 21,000 cfs is necessary to store water during the rising limb of the hydrograph in order to minimize downstream stage impacts.

Gate operations begin by partially closing all gates at both the RRS and WRRS to restrict flow entering the benefitted area. Flows into the benefitted area are gradually reduced during this initial time period to meet the downstream stage impacts, resulting in storage of water upstream of the dam. Flows into the benefitted area will not be reduced by more than 2,000 cfs per day to ensure the rate of stage fall in the benefitted area does not exceed the natural fall rate, as a quick stage fall may impact bank stability.

Gate flow releases are based on an algorithm that considers the flows of six watercourses (Red River, Wild Rice River, Sheyenne River, Maple River, Rush River, and Wolverton Creek) and the physical storage characteristics of the areas inundated upstream of the Southern Embankment. This algorithm considers the flows on each of the six watercourses and operational limits in order to determine the appropriate flow releases through the three gated structures necessary to meet the stage impact requirements of the Project. The portion of the algorithm that accounts for the flows and timing of the six watercourses is based on a power law function in the form of Q=aVb, where Q is the gate flow release, V is the storage volume, and a and b are user-defined coefficients. The user-defined coefficients are determined by simulating numerous synthetic and historic simulations and fitting the operated hydrographs to the existing condition hydrographs at a location downstream of the diversion outlet.

A general outline of the operational targets based on Enloe/Abercrombie flows is summarized in the bullet points below. A detailed operation plan for Plan B will be generated in the future. An example detailed Project operation plan, created for the pre-Governors' Task Force plan, is provided in Attachment 3 and shows the general organization and level of detail that will be incorporated into the detailed operation plan for Plan B. In general, pool elevations are referenced to the gage that will be added upstream of the RRS. However, a gage along the Western Tieback will be used for extreme flood events where the maximum pool elevation might be achieved.

# 2.1.1.15 Non-structural Project Features

There are several non-structural mitigation measures included in the Project to address impacts of increased flooding within the inundation area. These consist of fee acquisitions or relocations, construction of ring levees and the acquisition of flowage easements.

The non-structural features associated with Plan B are the same as those described for the previously-proposed Project except that different properties would be affected (discussed in detail in section 3.10) due to the alignment and staging area shift.

#### 2.1.1.16 Recreation Features

The conceptual recreation plans for Plan B are the same as those described for the previously-proposed Project.

#### 2.2 ALTERNATIVES

Minnesota Rules part 4410.3000, subpart 5, requires the scope of a SEIS to be limited to alternatives, impacts, and mitigation measures not addressed, or inadequately addressed, in the Final EIS. An SEIS also must include a description of how the changes in the proposed Project or new information may affect the potential significant environmental effects from the Project or the availability of prudent and feasible alternatives.

The alternatives section describes the process that was used to develop and evaluate potential alternatives for inclusion in the SEIS based on the Project Purpose and Need described in Chapter 1.

#### 2.2.1 Alternatives Evaluation Summary

As outlined in Minnesota Rules 4410.2300, item G, EISs are required to include reasonable alternatives to the Project that could result in fewer environmental impacts while still achieving the Project's Purpose and Need. Project alternatives analyzed by the EIS include those such as alternative Project designs, technologies, magnitudes or locations, and can be dismissed from the EIS analysis if it doesn't meet the Project's Purpose and Need or if its environmental impacts are similar to others but the socioeconomic impacts are greater. The inclusion of Project Alternatives in an EIS offers decision-makers and the public options for implementing the Project and can illustrate the trade-offs between Project components and environmental or socioeconomic impacts. A no-action alternative is always included in

this evaluation and considers existing conditions that would continue without the Project being constructed.

Many alternatives were submitted as part of the comment period during the SEIS Scoping Process, as well as during the 2016 EIS process. These submitted alternatives included a range of individual actions, as well as combinations of these individual actions. Some of these individual and combined actions were received during the 2016 EIS process and were subject to an Alternative Screening Process. Additional alternative actions and combinations of actions were submitted during the Scoping Process of the SEIS.

The Minnesota Department of Natural Resources (DNR) conducted an Alternative Screening Exercise to determine if previously-screened alternatives or new commenter-submitted alternatives should be fully evaluated in the Draft Supplemental EIS (DSEIS). Below is a summary of the alternative screening process. The full description of alternative screening is contained in Appendix B - 2018 SEIS alternative screening analysis.

# 2.2.1.1 Alternative Screening Approach

The alternatives screening analysis used by DNR in 2012 for the EIS scoping process, and conducted in 2015 for the alternatives received by commenters on the Draft EIS, is outlined in Appendix M: The Purpose & Need and Alternatives Rescreen Report of the 2016 Final EIS. At that time, DNR considered fully analyzing 29 alternatives in all. However, none of these were analyzed in the EIS because they either didn't demonstrate an ability to adequately meet the Proposer's Purpose and Need statement, or they did not provide socioeconomic benefits while reducing environmental impacts of the proposed Project. Both alternative screening analyses relied on hydrologic models using the Expert Opinion Elicitation Panel (EOEP) methodology.

Following the 2018 Governor's Task Force, it was determined that the Plan B should be based upon the hydrologic modeling using the updated Period of Record (POR) hydrology instead of the EOEP. This change means that results from previous alternative screening reports could possibly have been different if they had been based upon the POR hydrology. Therefore, the DNR decided to include the 29 previously-screened alternatives in the 2018 DSEIS Alternative Screening Exercise to ensure consistency of analysis.

In addition to the previously-screened 29 alternatives, during the DSEIS scoping period, DNR received three new alternatives. One of the three new alternatives was described in various ways by many commenters, and therefore was subsequently divided into two alternatives to ensure clarity of the analysis. In all, DNR considered for full analysis in the DSEIS the 29 previously-screened alternatives and 4 new alternatives for a total of 33 alternatives. Each of these alternatives and their respective identification numbers are listed in Appendix B. An alternative may be excluded from analysis in the SEIS if it would not meet the underlying need for or purpose of the project, it would likely not have any significant environmental benefit compared to the project as proposed, or another alternative, of any type, that will be analyzed in the EIS would likely have similar environmental benefits but substantially less adverse economic, employment, or sociological impacts.

The Purpose and Need statement (P&N) was developed by the Diversion Authority to meet the needs of the state environmental review process. The following P&N has not changed from the 2016 Final EIS and is not the same as those used in the FFREIS.

- The purpose of the Project is to reduce flood risk, flood damages, and flood protection costs related to flooding in the F-M Metropolitan area. To the extent technically and fiscally feasible, the Project will:
  - Reduce flood risk potential associated with a long history of frequent flooding on local streams including the Red River, Sheyenne, Wild Rice (North Dakota), Maple, Rush and Lower Rush Rivers passing through or into the F-M metropolitan area,
  - Qualify substantial portions of the F-M metropolitan area for 1-percent chance flood (i.e., 100-year flood) accreditation (i.e., meets the standard to be shown on Flood Insurance Rate Maps as providing protection) by the Federal Emergency Management Agency (FEMA) under the National Flood Insurance Program; and
  - 3. Reduce flood risk for floods exceeding the 100-year flood or greater, given the importance of the F-M metropolitan area to the region and recent frequencies of potentially catastrophic flood events.

Because previous public comments received during the 2014-2016 EIS process have alleged that the EIS P&N was too narrow, DNR broadened the statement by using only the Federal Emergency Management Agency (FEMA) 100-year flood accreditation (accreditation) component for the Project P&N. DNR's reasoning was that FEMA accreditation is likely the most essential part of the need for the Project because it is the level of flood risk reduction that is typically sought by communities. To be consistent with the 2016 DNR alternatives screening process, this Alternatives Screening Exercise utilized the same methodology as outlined in the 2016 Final EIS Appendix M: The Purpose & Need and Alternatives Rescreen Report.

#### 2.2.1.2 Alternative Screening Process/Methodology

Each alternative was assessed against each of the following questions in the order below.

- 1. Does the alternative fulfill the Purpose and Need? Do we believe the new alternative could receive FEMA accreditation (the critical component as explained above)? OR, if the alternative was previously-screened out, would the updated POR allow it to get FEMA accreditation?
- 2. Is the proposal a reasonable alternative to the proposed Project (i.e., it is not challenged by physical limitations, factors of time, cost, land acquisition, or political or regulatory issues?) (Minn. Rules 4410.2300, item G)?
- 3. Does the alternative have significant environmental benefit compared to the Project as proposed? b) If no, is it similar? (Minn. Rules 4410.2300, item G)?
- 4. Does the alternative have substantially less adverse socioeconomic impact over the Project? (Minn. Rules 4410.2300, item G)?

In order for an alternative to be included for potential further analysis, it must receive a "yes" to all five of the above questions.

• Questions 1-2 and 4: If the answer to a question was 'no', the alternative was determined not subject to further questions.

- For question 3, an alternative must receive a "yes" for either parts a) or b) of the question in order to advance to the question four.
- "N/A" is used in select instances (question 1) when the alternative has previously been included or is required by rule to be included and therefore does not need to pass the screening exercise (e.g., No Action Alternative).
- "Unavailable Info" was documented if the proposed new or suggested combination
  alternative described components for which DNR had no reliable data, and could not
  easily acquire this data within a reasonable amount of time, upon which to evaluate this
  proposed alternative.

#### 2.2.1.3 Assumptions

#### 2.2.1.3.1 Feasibility Assumptions

- The Distributed Storage Alternative (DSA, and other similarly-described upstream storage and/or retention options). As analyzed in the Draft EIS Appendix C and D, the DSA remains infeasible because it is challenged by time, cost, and regulatory issues. This applies to Alternatives 12, 15, 16, and 29.
- Incremental Alternatives. Alternative 18 recommended multiple actions that
  cumulatively could potentially meet flood risk goals. While it is theoretically possible to
  combine enough measures to achieve FEMA accreditation, at some point, because each
  measure contributes only incrementally to the overall accreditation, it becomes
  impractical and infeasible to assume the completion of the number and scope of
  projects and measures that would be needed to achieve the necessary flood risk
  reductions.
- Feasibility of Mitigating Downstream Impacts. In Alternative 3, while the alternative meets the 100-year accreditation and would have environmental benefits over the Project, it would also result in downstream impacts, potentially into Canada, that would require mitigation. Given the broad geographic distribution of downstream impacts and the significant amount of water that would require storage elsewhere on the landscape, it was determined that mitigating these potentially large impacts downstream was infeasible and to go unmitigated would not be allowed by Minnesota floodplain regulations.
- Minnesota Permitting Feasibility. Any alternative that would not offer benefits to the
  state that are commensurate with the impacts to the state would be unable to be
  permitted in Minnesota. This is because such an alternative wouldn't represent the least
  impactful solution in Minnesota (as required by Minnesota Law), and thus it would be
  infeasible.

#### 2.2.1.3.2 Information Assumptions and Limitations

When evaluating the environmental benefits of an alternative in Alternative Screening
 Exercise Question 3, a common criterion for consideration was impact acreage.
 However, the exact number of impacted acres in each screened and rescreened
 alternative was imprecise. Therefore, alternatives reaching this step in the process were
 screened based on existing information, including H&H modeling, and based on
 estimations of magnitude of potentially flooded areas using professional judgement.

- For example, Alternatives 10, 14, 19 and 26 involve the transfer of flooding impacts between upstream and downstream locations. DNR used existing flood maps and existing flood modeling information associated with the Project to estimate acreages of flood reductions upstream and flood increases downstream.
- When evaluating socioeconomic benefits or impacts (DSEIS Alternative Screening
   Exercise Question 4), a common criteria was number of impacted structures. However,
   the numbers of structures impacted for each alternative was estimated and compared.
   Therefore, the alternative evaluation in Question 4 was based on professional
   judgement in assessing the potentially flooded areas. Where professional judgment was
   uncertain (i.e., could not definitively say that there would be lesser socioeconomic
   impacts) the alternative was screened in with the expectation that more information
   would be generated in the DSEIS.
- Similar to the above example, while specific information related to flood increases and reductions was unavailable, DNR estimated that the net socioeconomic impacts downstream and upstream would be approximately equivalent or greater than the socioeconomic impacts of the Project for Alternatives 10, 14, and 19.
- When determining the basic description of the alternative provided by commenters
   (i.e., what components it included), some submissions were not descriptive enough to
   paint a clear picture of the specific actions and measures that the commenter intended
   to include. In those cases, DNR attempted to fill in the gaps, but in some cases, was
   unable to.
- During the DSEIS scoping comment period, many commenters requested inclusion of
  the commonly-referred-to "JPA alignment" or "Charlie Anderson's alignment," originally
  called "Alternative 30" for the Alternative Screening Exercise. This alternative has been
  discussed generally in the time before, during and after the Governor's Task Force. In
  this time, there have been many renditions and variations of diversion channel and
  embankment alignments, making it unclear in SEIS scoping exactly which components
  were being requested for inclusion. The alternative generally included a dam/southern
  embankment alignment much closer to the existing Fargo-Moorhead urban area, and
  the components. Others discussed a change to the northwest portion of the diversion
  channel. Because of the lack of clarity, DNR decided to organize this commentersubmitted alternative into two alternatives:
- Alternative 30 includes a change to the northwest diversion channel alignment, as well as a change to the dam/Southern Embankment alignment.
- Alternative 31 does not include the northwest diversion channel alignment, but retains the dam/Southern Embankment alignment described in Alternative 30.

#### 2.2.1.4 SEIS Alternatives Screening Results

- Initial screening of alternatives in the DSEIS Alternative Screening Exercise determined that none of the previously-screened alternatives and three of the four commenter-submitted alternatives "passed", so were excluded from further evaluation.
- One commenter-submitted alternative (Alternative 31) was unable to be screened based on available information. The DNR collected information about this alternative as part of DSEIS preparation and subsequently determined that although the alternative would have similar

- environmental benefits as Plan B, it would have greater socioeconomic impacts and was, therefore, excluded from further consideration.
- Appendix B provides a summary of the 33 alternatives screened as part of the SEIS. The summary includes DNR's response to the question posed at each step in the screening process.
- In summary, none of the 29 previously-screened alternatives received a "yes" to all four questions posed. None of the four, new commenter-submitted alternatives received a "yes" to all four questions posed. Thus, DNR has determined that none of the alternatives identified require full evaluation in the DSEIS.
- In response to comments received on the Draft EIS, DNR reconsidered the determination of
  including Alternatives 30 and 31. Full details of the reconsideration are included in a new
  section at the end of Appendix B. The Final EIS Appendix B determination included the
  decision that neither of these two alternatives would receive full evaluation in the Final EIS.

#### 2.2.2 Project Alternatives Analyzed in the EIS

As a result of the 2018 SEIS alternative screening analysis (Appendix B), one alternative is included in this SEIS: The No Action Alternative (with Emergency Measures).

#### 2.2.2.1 No Action Alternative (with Emergency Measures)

The DNR has determined that because the No Action Alternative does not include emergency measures, it is a situation that does not exist. In reality, there would never be a situation where the F-M area would be expected to flood and not utilize emergency measures to supplement their protection. Therefore, this SEIS will only carry forward the No Action Alternative (with Emergency Measures). Due to the change in hydrology methodologies discussed above (from EOEP to POR), where critical, this SEIS will provide additional and/or updated data regarding impacts from that described in the Final EIS. Otherwise, the descriptions in the 2016 Final EIS of the No Action Alternative (with Emergency Measures) and previously-described impacts would still apply. Inundation under the No Action Alternative (with Emergency Measures) is shown in Figure 8.

Page Intentionally Left Blank

# 3.0 Affected Environment and Environmental Consequences

The Affected Environment and Environmental Consequences Chapter evaluates the following topics: Section 3.2 Hydrology and Hydraulics, Section 3.3 FEMA Regulations and the Conditional Letter of Map Revision (CLOMR) Process, Section 3.4 Wetlands, Section 3.5 Aquatic and Terrestrial Resources, Section 3.6 Cultural Resources, Section 3.7 Infrastructure, Section 3.8 Land Use Plans and Regulations, Section 3.9 Minnesota Dam Safety and Work in Public Waters Regulations and Permitting, and Section 3.10 Socioeconomics.

#### 3.1 ENVIRONMENTAL EFFECTS THAT ARE SIMILAR BETWEEN THE PREVIOUS PROJECT AND PLAN B

The scope of the Supplemental EIS (SEIS) must be limited to impacts, alternatives and mitigation measures not addressed or inadequately addressed in the 2016 Final EIS (FEIS). The DNR has identified the following environmental consequences of Plan B that would be similar to what was analyzed in the 2016 Final EIS:

- Cold Weather Impacts on Aqueduct Function and Biota
- Cover Types
- Potential Environmental Hazards
- State-listed and Special Status Species
- Invasive Species

A description of the similarity for these impacts is provided below.

# 3.1.1 Cold Weather Impacts on Aqueduct Function and Biota

The environmental effect analysis in the 2016 Final EIS for cold weather impacts on aqueduct function and biota was limited to the proposed aqueducts on the Sheyenne and Maple Rivers. The location, design and operation of these aqueducts are same in Plan B as was proposed in the previous project. The environmental consequences and proposed mitigation measures for Plan B are adequately identified in the 2016 Final EIS.

#### 3.1.2 Cover Types

The 2016 Final EIS identified that approximately 75% of the cover type changes was converting cropland to project components. The change in alignment and location of the dams and Southern Embankment would result in shifts to the specific values of various cover types, however these changes are not expected to substantially change the underlying finding that cropland cover type changes will be the dominant environmental consequences. Any material changes in wetlands, forest or brush/grassland are addressed in the Aquatic and Terrestrial Resources section of this Draft Supplement EIS (DSEIS).

#### 3.1.3 Potential Environmental Hazards

The 2016 Final EIS evaluated potential environmental hazards from land disturbance and flood inundation through Phase 1 Environmental Site Assessment (ESA) reports prepared for the previously-proposed Project. These reports do not address the revised location of the control structures and embankments in Plan B. The potential environmental hazards identified in the 2016 Final EIS are typical to the types of land uses where Plan B is proposed. The land uses in the area of Plan B are similar to those of the previously-proposed Project and, as such, the potential environmental hazards are also expected to be similar.

#### 3.1.4 State-listed and Special Status Species

The 2016 Final EIS evaluated environmental consequences to Lake Sturgeon, Burrowing Owl, Black Sandshell, Garita Skipper and Short-beaked Arrowhead through project impacts to habitat (cover types) that are utilized by the listed species. The 2016 Final EIS identified that potentially significant impacts to these species are unlikely. The changes proposed as part of Plan B does not materially change impacts to cover types and, thus, the material changes to state-listed species impacts is also not expected to materially change. The environmental consequences to state-listed species and special status species and proposed mitigation measures for them are adequately identified in the 2016 Final EIS.

#### 3.1.5 Invasive Species

The 2016 Final EIS analyzed spread and introduction of invasive species by identifying known invasive species in the waterbodies and Project Area, as well as activities that could spread or introduce invasive species. Plan B would result in similar activities as the previously-proposed Project and could result in spread or introduction of the same invasive species that were identified in the 2016 Final EIS. The environmental consequences and proposed mitigation measures for Plan B are adequately identified in the 2016 Final EIS.

# 3.2 HYDROLOGY AND HYDRAULICS

Due to the nature of the Plan B (i.e., the Project), hydrologic and hydraulic (H and H) analysis is a key component for evaluation as it forms a basis for Project design. Hydrology refers to the rainfall and resulting runoff as it applies to flood events. It is used to estimate flood flow rates, typically through stream gage analysis, rainfall-runoff models, or a combination of the two. Hydraulics is the study of water flow. In floodplain management, hydraulics refers to the determination of the flood depth and area flooded. Hydraulics also encompasses the flow characteristics around and through control structures such as bridges, culverts, and weirs (DNR 2002).

The USACE, along with the Diversion Authority and its consultants have completed Phase 9 H and H modeling for Plan B. The 2016 Final EIS used Phase 7 H and H modeling to analyze the environmental consequences of the previously-proposed Project. The major differences between the Phase 7 and Phase 9 H and H modeling are:

- Use of a calibrated HEC-HMS hydrologic model for the Red River watershed. This modeling
  method considers the runoff from the watershed during a specific rainfall event to help define
  flow into the hydraulic model.
- Use of the updated period of record (POR) for developing the hydrology (versus the Expert Opinion Elicitation Panel (EOEP) hydrology).

- Modification of the Phase 7 models based on the feedback from an Independent Technical Review and an Agency Technical Review of the hydrology and hydraulics to include: suggested modifications to bank station locations, storage and lateral structure connections, cross-section placement, reach lengths, and use of blocked obstruction. Suggestions were also made regarding completing a sensitivity analysis for weir coefficients, questioning the accuracy of culvert geometry in the storage area connections, and checking the overall storage in the model.
- Incorporation of the Plan B project changes such as locations of Project features and operations.

#### 3.2.1 Affected Environment

The 2016 Final EIS accurately describes the affected environment of the Project Area. This includes a description of the geographic characteristics of the area and the large watershed draining through the Red River that contribute to the higher flood risk for the Fargo-Moorhead (F-M) area.

# 3.2.1.1 Hydrologic and Hydraulic Evaluation for Project Design

The 2016 Final EIS identified that official estimates vary for the 100-year flood flow and stage. Table 3-1 compares the discharge (cubic feet per second (cfs)) and stage (feet (ft)) for FEMA, EOEP (wet) and the POR estimates for various flood events.

Table 3-1 Peak Flow and Stage Data - USGS Gage 05054000 Red River at Fargo, ND

| Event                     | Discharge (cfs) at USGS | Stage (ft) at USGS             |
|---------------------------|-------------------------|--------------------------------|
|                           | Gage at Fargo, ND       | Gage at Fargo, ND <sup>1</sup> |
| 10-year FEMA              | 10,300                  | 29.5                           |
| 10-year POR               | 13,865                  | 32.5                           |
| 10-year USACE EOEP (Wet)  | 17,000                  | 35.0                           |
| 50-year FEMA              | 22,300                  | 36.6                           |
| 50-year POR               | 26,000                  | 39.5                           |
| 50-year USACE EOEP (Wet)  | 29,300                  | 40.4                           |
| 100-year FEMA             | 29,300                  | 39.3                           |
| 100-year POR              | 33,000                  | 41.3                           |
| 100-year USACE EOEP (Wet) | 34,700                  | 42.1                           |
| 500-year FEMA             | 50,000                  | 43.5                           |
| 500-year POR              | 66,000                  | 46.5                           |
| 500-year USACE EOEP (Wet) | 61,700                  | 46.3                           |

<sup>&</sup>lt;sup>1</sup> Stages are dependent: 1) FEMA data are from the Clay County Flood Insurance Study, April 17, 2012; 2) USACE stages are from the current existing-condition-with-full-protection unsteady Hydrologic Engineering Center River Analysis System (HEC-RAS) model – Phase 7.0 Environmental Assessment (EA) results (2013); 3) Flood stage is 18 feet when minor flooding begins (National Weather Service).

It is important to note that both the EOEP and POR hydrology developed up to this point do not include flood events after 2009 (see Table 3-2). After Project completion, USACE would carry out subsequent hydrologic analyses based on updated flow-frequency analyses at critical locations along the Red River to certify the Project. USACE certification of the Project would rely upon the best available data, hydrologic methods and the most up-to-date guidance available at the time of certification. This implies that an extended period of record would likely be used which includes flood peaks observed post-2009.

Table 3-2 Historic Flood Events – USGS Gage 05054000 Red River at Fargo, ND

| Event         | Discharge (cfs) at USGS | Stage (ft) at USGS Gage |
|---------------|-------------------------|-------------------------|
|               | Gage at Fargo, ND       | at Fargo, ND            |
| 1997 Historic | 28,000                  | 39.7                    |
| 2006 Historic | 19,900                  | 37.1                    |
| 2009 Historic | 29,500                  | 40.8                    |
| 2010 Historic | 21,200                  | 37.0                    |
| 2011 Historic | 27,200                  | 38.8                    |

Source: USGS recorded data

#### 3.2.1.1.1 Accuracy of Modeling Results and Available Information

This analysis is dependent on available information provided by the Diversion Authority and the USACE. The first step of the Quality Assurance/Quality Control (QA/QC) process begins with the Diversion Authority or USACE as they are the source of the technical data and information. Since information is being provided by professional engineers and scientists, it is reasonable to assume that the information that is transmitted and available has gone through a QA/QC process specific to the Project and meets the standard of care appropriate for this Project.

The model is based on a number of modeling decisions and assumptions; these assumptions can have a measurable impact on the results. To better understand the key assumptions as they relate to the Project and Project alternatives, an additional layer of review of the model was completed by a DNR Floodplain Action Hydrologist as part of the Supplemental EIS (SEIS) process. The focus of the SEIS review was on changes to the model since the previous review in the 2016 Final EIS. These changes include: incorporation of third party independent review comments, updated hydrology, and modifications of the Dam/Southern Embankment design.

#### **Overall Model Review**

This Red River HEC-RAS unsteady flow model extends from Abercrombie, North Dakota to Drayton, North Dakota and includes the main stem, major and minor tributaries, lateral inflow, and hundreds of interconnected storage areas. Inflows to the model were developed in the hydrologic modeling software HEC-HMS. This complex model was developed, calibrated, and refined over a period of several years. A detailed examination of the HEC-RAS model was not completed (e.g., checking specific cross sections or the stage-volume curves for individual storage areas).

Subsequent to the DNR model review for the 2016 Final EIS, two third party independent reviews of the model were completed (one by Barr Engineering and one by the USACE). These reviews included an in-depth examination of all model inputs, modeling techniques and results. As part of this current SEIS review, DNR staff verified that some of the more critical comments from the third party reviews had been addressed, such as the location of bank stations, overlapping cross-sections, and the use of blocked obstructions.

# **Project HEC-RAS Model Review**

The key elements of the Project were incorporated into the HEC-RAS model, including the control structures on the Red River and Wild Rice River, the diversion channel and its inlet control structure, the aqueducts on the Sheyenne and Maple Rivers, and the connections with the North Dakota tributaries.

Features of the Southern Embankment and its associated elements changed after the 2016 Final EIS review. The HEC-RAS model was checked to make sure that it reflected the updated design elements.

# Period of Record Hydrology

Prior to this submittal, inflow hydrology was previous based on suggestions from the EOEP. This method of estimated hydrology used a subset of the full POR to estimate peak flows. As part of this review, hydrology was updated to use the full POR (through 2009) as opposed to the subset of records recommended by the EOEP. Peak discharges using the entire POR were calculated for Hickson, Fargo, Halstad, and Grand Forks by the USACE through 2009. These values were used as the POR peak flows for this study. Ratios of flow rate between the EOEP and POR at the Hickson, Fargo, Halstad, and Grand Forks gages were used as multipliers to calculate the POR flows at the remaining gage locations.

#### **Requested Sensitivity Analysis**

An additional sensitivity analysis was requested by DNR for the flow rates into the city of Thompson. The POR peak flows were estimated at Thompson by using the ratios of the Fargo, Halstad, and Grand Forks gages. DNR staff suggested using only the Halstad and Grand Forks gages to estimate peak flows at Thompson that resulted in an increase of flows at that location. The sensitivity analysis was completed to determine how water surface elevations change with the increased flow rate during the 100-year event. The results of the sensitivity analysis show the model is not sensitive to slightly higher flow rates with the construction of the Plan B alternative, so it was not recommended that the modeled flows at the Thompson gage be increased.

#### **Accuracy Assessment**

Based on the USACE QA/QC procedure used for development and analysis of information for the Project, there is a reasonable level of confidence that the information included in this SEIS is valid and accurate. Overall, the extent and completeness of the H and H information available and provided for the Project is significant.

It is reasonable to conclude that the H and H models developed for the Project are adequate and appropriate to evaluate the Project. It is important to note this assessment is based on a general, high-level review of the HEC-RAS models and their boundary conditions, by qualified DNR hydrologists, along with review of available reports about the Project.

A brief summary and adequacy review of the H and H modeling analyses as currently completed for Plan B is provided below. It does not constitute a detailed review or

quality assurance of the H and H models. As the models are very complex, it is not practical to conduct an independent review of all associated elements. A discussion on review of information provided by the H and H models and other methods of analysis is also included.

The following are the considerations regarding the adequacy of H and H modeling as it relates to the SEIS and the appropriate level of review of available data:

- The level of detail and extent of the models completed for the Project are appropriate.
- The types of models and the methodology used are appropriate for the purpose of the analysis and use of results generated.
- The use of area-specific H and H models by Diversion Authority and local watershed districts for various localized analysis projects indicates independent review of the models.
- The calibration of the model to different datasets and different runoff conditions suggests that the level of detail and underlying assumptions are adequate and appropriate.

#### 3.2.2 Environmental Consequences

The Project would affect flood flows and river stages on the Red River and its tributaries throughout the F-M area. These changes in flood flows and areas of flood inundation are the basis for identifying and analyzing environmental consequences Red River peak flows were used to evaluate the majority of the impacts associated with the Project and are illustrated on the figures for the SEIS. Detailed discussions of H and H impacts from Project operation and the No Action Alternative (with Emergency Measures), are provided below.

#### 3.2.2.1 Plan B

Operation of the Project would occur when it becomes known that a stage of 37.0 feet would be exceeded at the USGS gage in Fargo (the Fargo gage). At this stage, the flow through Fargo would be approximately 21,000 cfs. A flow of 21,000 cfs at the Fargo gage is approximately a 20-year flood (5-percent chance flood). When river flows at the Fargo gage are expected to be below 21,000 cfs the Red River Control Structure (RRS) and Wild Rice River Control Structure (WRRS) would remain completely open, and the gates at the Diversion Inlet Control Structure (DIS) would be essentially closed (local drainage ditch runoff will be allowed through the structure prior to the event). To determine if the stage would exceed 37.0 feet (flow of 21,000 cfs), the sum of the flows at USGS Gage 0505152130 (Red River of the North at Enloe, ND) and USGS Gage 05053000 (Wild Rice River near Abercrombie, ND) will be evaluated. An analysis of historical floods indicates close to a 1:1 relationship between the sum of the Enloe gage and Abercrombie gage flows and the future flow at the Fargo gage, indicating that the combined flow at these two gages is a good predictor for the flows at the Fargo gage. Therefore, operation of the RRS and WRRS would only begin when the combined flow at Enloe and Abercrombie reach 21,000 cfs.

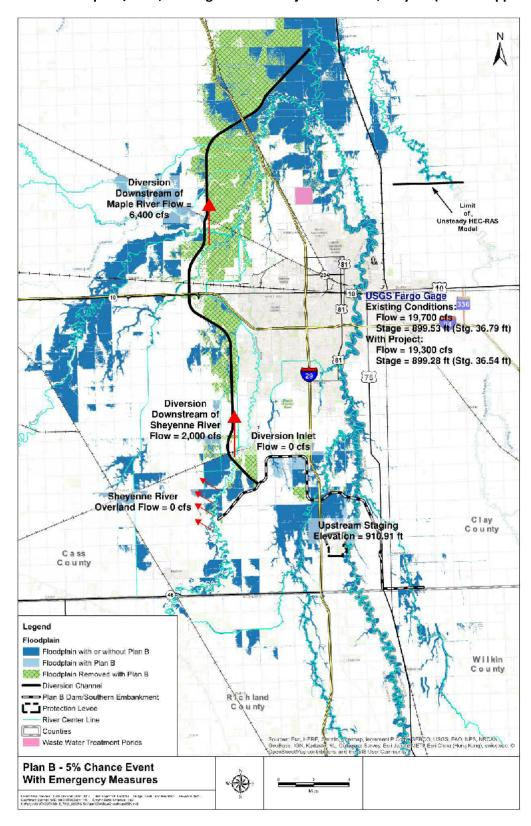
Gate operations would begin by partially closing all gates at both the RRS and WRRS to restrict flow entering the Benefitted Area. This results in storage of water upstream of the dam. Flows into the Benefitted Area would be gradually reduced during this initial period to meet the downstream stage impacts. Flows into the Benefitted Area would not be reduced by more than

2,000 cfs per day to ensure the rate of stage fall in the Benefitted Area would not exceed the natural fall rate, as a quick stage fall may affect bank stability.

Gate flow releases are based on an algorithm that consider the flows of six rivers (Red River, Wild Rice River, Wolverton Creek, Sheyenne River, Maple River, and Rush River) and the physical storage characteristics of the staging area. This algorithm considers the flows on each of the six rivers and operational limits in order to determine the appropriate flow releases through the three gated structures necessary to meet the stage impact requirements of the Project. The portion of the algorithm that accounts for the flows and timing of the six rivers is based on a power law function in the form of  $Q=aV^b$ , where Q is the gate flow release, V is the storage volume, and a and b are user-defined coefficients. The user-defined coefficients are determined by simulating numerous synthetic and historic simulations and fitting the operated hydrographs to the existing condition hydrographs at a location downstream of the diversion outlet. A general description of operational targets based on combined Enloe/Abercrombie flows is divided into three main categories: 1) combined flows between 21,000 cfs and 39,000 cfs; 2) combined flows between 39,000 cfs and 66,000 cfs; and 3) combined flows are greater than 66,000 cfs.

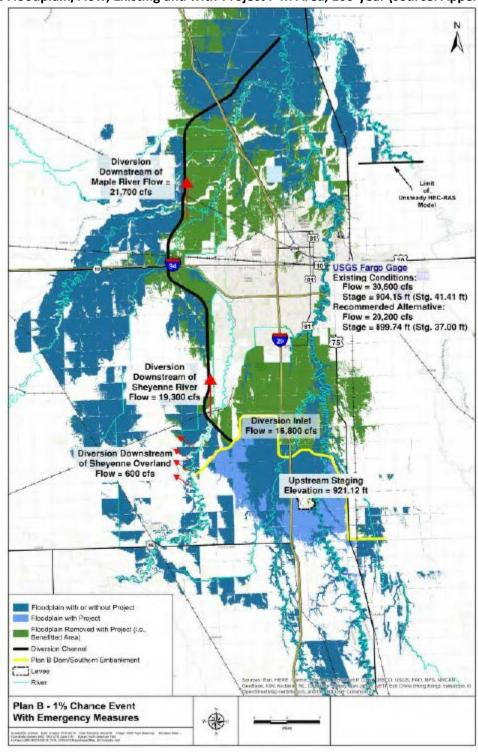
When combined flows on the Red River and Wild Rice River are between 21,000 cfs and 39,000 cfs, approximately 21,000 cfs (37 feet at Fargo gage) would flow in the Red River through the benefitted area (Illustration 3-1).

Illustration 1 Floodplain/Flow, Existing and with-Project F-M Area, 20-year (source: Appendix C)



During the 21,000 cfs to 39,000 cfs operational range, a maximum of 20,000 cfs would be allowed through the DIS into the Diversion Channel. The gates on the DIS would be operated to limit flow increases to 2,000 cfs per hour. This operational limitation is intended to minimize potential for erosion within the diversion channel. The maximum surface water elevation in the staging area during this operational period, which includes the 100-year flood event, would be 921.0 feet (Illustration 3-2).

Illustration 2 Floodplain/Flow, Existing and with-Project F-M Area, 100-year (source: Appendix C)



When combined flows are between 39,000 cfs and 66,000 cfs, the target flows in the Red River through the Benefited Area would be between 21,000 cfs and 27,000 cfs (37.0 feet and 40.0 feet respectively at the Fargo gage). Flow through the DIS into the Diversion Channel would be between 20,000 cfs and 25,000 cfs. An unusually high-volume flood could require flows greater than 25,000 cfs into the Diversion Channel. This higher flow would maintain the 40.0 feet stage at the Fargo gage while not exceeding the 922.5 feet target for maximum surface water elevation in the staging area (Illustration 3-3).

Diversion Downstream of Maple River Flow 34,600 cfs USGS Fargo Gage Existing Conditions: Flow = 61,000 cfs Stage = 907.31 ft (Stg. 44.57 ft) Recommended Alternative: Flow = 25,800 cfs Stage = 902.71 ft (Stg. 39.97 ft) 75 Diversion Downstream of Shevenne River Flow = 37,800 cfs **Diversion Inlet** Flow = 25,000 cfs Diversion Downstream of Sheyenne Overland Flow = 700 cfs Upstream Staging Elevation = 922.75 ft Floodplain with or without Project Floodplain with Project Floodplain Removed with Project Diversion Channel Plan B Dam/Southern Embankment

Illustration 3 Floodplain/Flow, Existing and with-Project F-M Area, 500-year (source: Appendix C)

When combined flows are above 66,000 cfs the gate flow algorithm would no longer apply. The flow in the Red River through the Benefited Area would be maintained to limit river stage to 40.0 feet at the Fargo gage. Flow into the Diversion Channel could exceed 25,000 cfs to maintain the 40.0 feet at the Fargo gage and maintain a maximum surface water elevation in the staging area of 923.5 feet as long as possible. An evacuation order would be issued as the pool in the

Plan B - 0.2% Chance Event With Emergency Measures marks come from the property of the beautiful transport of

staging area approaches 923.5. The RRS and WRRS gates would be opened to maintain the surface water elevation of 923.5 feet in the staging area, allowing flow in the Red River through the Benefited Area to exceed 40.0 feet at the Fargo gage.

After the flood peak has passed and the pool begins to be drawn down, RRS and WRRS gate opening changes would be limited to ensure the rate of stage fall in the staging area is no more than 2 feet per day, which is the historically-observed rate at USGS gage 05051522 – Red River of the North at Hickson, ND. This operational limitation is intended to limit stream bank instability and fish stranding within the staging area.

#### 3.2.2.1.1 Diversion Channel

The 2016 Final EIS describes H and H environmental consequences of the diversion channel.

# 3.2.2.1.2 Upstream Inundation Area

Hydraulic changes in the staging area from Plan B would increase the area, duration and depth of floodwater inundation in the staging area compared to existing conditions. The actual areas, durations and depths of floodwater inundation would vary depending on the specific timing and severity of any flood event.

Figure 2 shows the areas under Plan B (100-year flood) operations that would either be removed from flooding, newly-inundated, or flooded with-or-without Plan B. The total inundation within the Project Area during the 100-year flood would be 123,954 acres; of which 12,049 acres lies on land that does not currently flood. Figure 9 shows estimates of inundation depths during Project operation and Figure 10 shows the duration of inundation during Project operation.

## 3.2.2.1.3 Eastern Tieback and Wolverton Creek

Plan B includes an Eastern Tieback Embankment that would cross Wolverton Creek approximately two miles south of the city of Comstock, Minnesota. A non-gated culvert structure within the embankment would allow flow from Wolverton Creek to pass under the embankment. The H and H Report (Appendix C) identifies a very small increase of 0.11 feet in water surface elevation for the 100-year event just upstream of the Tieback Embankment. This small increase is observed until approximately three miles upstream.

## 3.2.2.1.4 Benefitted Area

The Benefitted Area would see a reduction or elimination of inundation during most flood events. Local drainage could result in some isolated inundation within the Benefitted Area. Plan B would protect 56,882 acres from inundation that would be flooded under existing conditions.

#### **3.2.2.1.5** Downstream

Limiting Project operations to flood discharges above 21,000 cfs combined with maintaining a maximum water surface elevation of 923.5 in the staging area creates the potential for increasing flood levels downstream of where the diversion channel

empties into the Red River. Phase 9 H and H modeling shows the largest downstream increase during a 100-year event (1% chance) as 0.14 feet at Georgetown, Minnesota. At a 500-year event (0.2% chance) the largest downstream increase is 0.58 feet at Grand Forks, North Dakota.

## 3.2.2.2 No Action Alternative (with Emergency Measures)

Emergency measures, such as sandbags and other flood-fighting measures, are used to fill in the gaps between the levees that are constructed, or planned for construction, and provide flood risk reduction to the F-M urban area during low frequency events. The No Action Alternative (with Emergency Measures) essentially represents the conditions that are needed currently to protect the F-M urban area from flooding during a 100-year flood. Figure 8 shows the extent of emergency protection measures used to prevent flooding from the Red River and Wild Rice River in the F-M urban area. This figure also shows the flood extent under this alternative. As shown in Figure 8, the flow for the 100-year flood is maintained within the channel sections between the levees through the main stem of the Red River through the F-M urban area. The increased flood extents immediately upstream of the protected area are due to the surcharge in water surface elevation caused by the constriction of flow between the levees and emergency measures through the F-M urban area. This surcharge provides storage upstream of the levee which decreases peak flow rates through the F-M urban area.

# 3.2.3 Proposed Mitigation and Monitoring Measures

The Phase 9 unsteady HEC-RAS model was used during the evaluation of mitigation measures for the Project. Specific mitigation measures proposed for the Project are discussed in other sections of Chapter 3 for each resource topic. Evaluation of the proposed mitigation and monitoring is discussed in Chapter 6 for each resource topic, along with any additional recommended mitigation.

### 3.3 FEMA REGULATIONS AND THE CLOMR PROCESS

The Federal Emergency Management Agency (FEMA) recognizes the critical function of the floodplain as a natural resource, having environmental, economic, and social value, and therefore regulates development in the floodplain. The National Flood Insurance Program (NFIP), created by Congress in 1968 and governed by FEMA, is intended to mitigate future flood losses nationwide through community-enforced building and zoning ordinances and to provide access to federally-backed flood insurance protection for property owners.

The USACE has coordinated with FEMA and developed a FEMA/USACE Coordination Plan (Coordination Plan) that outlines floodplain management requirements for Plan B, including Conditional Letter of Map Revisions (CLOMR) requirements for floodplain map revisions and FEMA-related project mitigation. The Coordination Plan was updated in 2018 with a new Revision Reach map, and did not contain substantive changes. The Coordination Plan would be used to implement mitigation as it relates to FEMA CLOMR requirements in the Project Area and is included as Appendix E.

#### 3.3.1 Affected Environment

There are a number of NFIP participating communities with Flood Insurance Rate Maps (FIRMs) affected by Plan B. Effective flood insurance study (FIS) Reports and FIRMs for all communities impacted by Plan B are available at the FEMA Map Service Center site at: <a href="http://www.msc.fema.gov/">http://www.msc.fema.gov/</a>. FEMA has updated the FIRMs for the four affected counties and associated incorporated areas into their digital format with the exception of the unincorporated area in Cass County and Warren Township. The final digital maps are effective for Clay and Wilkin County, Minnesota and unincorporated areas; Richland County and unincorporated areas; and most of Cass County, North Dakota as noted above. The non-Federal sponsors have access to the FIS and FIRMs both effective and issued preliminary for their jurisdictions.

The updated FIS mapping shows no Special Flood Hazard Areas (SFHAs) in Comstock, Minnesota or Christine, North Dakota. Comstock and Barnes Township do not participate in the NFIP, but they have NFIP identification numbers (270079 and 380256, respectively) meaning they are eligible to join the voluntary NFIP if they choose.

#### 3.3.1.1 Flood Hazard Areas

The NFIP requires FEMA to identify and map flood hazard areas as high, medium, and low flood risk. The SFHA is the high risk area defined as any land that would be inundated by a flood having a 1-percent chance (100-year flood) of occurring in a given year, where the NFIP's floodplain management regulations must be enforced, and where the mandatory purchase of flood insurance applies for federally-backed mortgages.

The regulatory floodway is an important designation on the FIRM. A floodway is the portion of the floodplain where development and filling (e.g., grading) is very restricted. The restrictions maintain a flow conveyance area that limits increases in flood stage to allowable tolerances. Typically, the floodway is the portion of the floodplain where the water is the deepest and fastest. Projects in the floodway must show there is no-rise in the Base Flood Elevation (BFE). The floodplain outside of the floodway is considered the flood fringe. Filling in the flood fringe is allowed but restricted. The allowable tolerance in North Dakota is one foot, which is the national standard. In Minnesota, it is 0.5 feet. Since the Red River lies on the border between the states of North Dakota and Minnesota, the allowable floodway surcharge (i.e., the difference in flood elevation before and after encroachment) for the Red River has been set at 0.75 feet (9 inches). In Minnesota, only structures accessory to open space uses (i.e., uninsurable structures) can be built in the floodway.

## 3.3.1.2 National Flood Insurance Program Map Revisions

NFIP maps can only be revised through the FEMA LOMR process, and therefore, the current NFIP maps, would be in effect until a LOMR is approved. A LOMR cannot be approved until after a project is completed. Proposed conditions are reviewed with a CLOMR which is the formal review and comment process FEMA uses to determine whether a proposed project complies with minimum NFIP standards. Upon approval, a CLOMR also describes eventual changes to the NFIP maps within the affected community if the project is completed as designed. CLOMRs are required for any project causing any increase in flood stage based on Hydrologic and Hydraulic (H and H) analyses (44 CFR 60.3(d) 4).

## 3.3.2 Environmental Consequences

#### 3.3.2.1 Plan B

Results of the H and H modeling indicate that Plan B would result in increases in the BFE as well as other flood hazards, such as the 500-year flood elevations, at specific locations within the Project Area and the surrounding region. As a result of the increased flood risk within the SFHA and floodway, there are projected increases to insurable structures greater than 0.00 feet, which are outlined in Appendix F. Because Plan B would cause an increase in the SFHA and BFEs, a FEMA-approved CLOMR would be required.

After completion of a project, local sponsors would submit a LOMR request for Plan B based on the Project as-built and supporting technical data including updated H and H analysis and delineation of new floodplain boundaries and floodways. Affected structures cannot be removed from the SFHA until the LOMR or Physical Map Revision is final and effective. A LOMR for Plan B would change the delineation of floodplain, floodway boundaries and the regulations associated with the NFIP.

# 3.3.2.2 No Action Alternative (with Emergency Measures)

Using the updated Period of Record (POR) hydrology results in negligible changes regarding FEMA/CLOMR processes; therefore, the description of the No Action Alternative (with Emergency Measures) included in the Final EIS would still apply (FEIS Section 3.2.2.2).

## 3.3.3 Proposed Mitigation and Monitoring Measures

Section 65.12 of the Code of Federal Regulations (CFR) requires communities to apply to FEMA for conditional approval (see 44 CFR Part 72 of the NFIP regulations) of actions which will cause increases in BFEs in excess of the limits.

In accordance with the NFIP, mitigation would be required for Plan B for structures that are subject to increases in BFEs greater than the tolerances set in 44 CFR 60.3(c) and (d) in which FEMA interprets this increase in BFE as any increase greater than 0.00 feet for areas newly inundated on the FIRM.

Based on the requirements in the NFIP regulations, appropriate mitigation would be determined through the CLOMR process. Because of the magnitude of Plan B, FEMA has discussed interpreting standards so that the CLOMR includes a list of properties that would be mitigated before Project completion but that the mitigation of those properties can be delayed until the Project affects the property flood risk.

The mitigation discussed within the Coordination Plan is defined primarily by the FEMA revision reach. The FEMA revision reach extent is defined by an effective tie-in for the 100-year flood at the upstream and downstream limits for each flooding source impacted by Plan B. This is obtained when the revised BFEs from the post-Project conditions model are within 0.5 feet of the pre-Project conditions model at both the upstream and downstream limits. Or, more simply put, the FEMA revision reach is defined by the Red River profile and limited to where Plan B would alter the river profile flood elevation by more than 0.5 feet. The current upstream and downstream limits of the FEMA revision reach is near model station 2673320 (about one-mile south of Wolverton) and the outlet of the Diversion Channel, respectively. The staging area is located entirely within the FEMA revision reach. The actual FEMA revision reach would be determined once the Project design is finalized and updated H and H modeling

becomes available; however, it isn't anticipated that the limits would change from where they currently are mapped.

# **Structure Mitigation**

Mitigation for structures is proposed to be a combined effort between the USACE and the Diversion Authority. Impacts to structures in the Upstream Mitigation Area would be mitigated following the criteria outlined below. Figure 11 outlines the locations of the boundaries used to develop structure mitigation.

- The CLOMR-approved hydraulic model would be used to determine the flood water depth at the structure under a 100-year flood event under two scenarios: with Project and under existing conditions. For the purposes of structure mitigation, potential impacts are based on the total depth of flood water (existing flood impacts on structures plus additional impacts associated with Project operation) during a 100-year flood event.
- The CLOMR-approved hydraulic model would be used to determine the Operating Pool (Zone 1) in the upstream mitigation area. It is expected that the Floodway will be the same as Zone 1.
- Aerial photography of the upstream mitigation area would be taken before, during, and after flood events, and high-water marks would be surveyed to check and improve the hydraulic model for its use in the mitigation programs.

The potentially impacted structures have been classified into five categories according to the mitigation processes that will be applicable to them. These structures are identified by category and color on Figure 12 and outlined in Table 3-3. Most of the structure mitigation will be carried out by the USACE, except where noted in the table.

- 1. Category 1 (red): Structures located within the floodway will be acquired via the typical acquisition process (Appendix F, see the Typical ND/MN Property Acquisition Process sections), and then removed from the floodway.
- 2. Category 2 (orange): Structures where the flood water depth at the structure is greater than or equal to two-feet, the structure will be acquired via the typical acquisition process (Appendix F, see the Typical ND/MN Property Acquisition Process sections), and then removed from the mitigation area.
- 3. Category 3 (yellow): Structures where the flood water depth at the structure is between 0.5 foot and two-feet, and outside the floodway and within the Revision Reach, the Diversion Authority would consider, with the property owner, non-structural measures for the structure as well as offer to acquire the structure via the typical acquisition process following an appraisal. Non-structural measures for residential structures may include elevation, ring levees, relocation, or acquisition. Non-structural measures for non-residential structures may include dry flood proofing, wet flood proofing, adjusting elevation, developing ring levees, relocation of the structure, and acquisition. Wells and septic systems serving residences that would remain would be modified to prevent impacts from flooding. Each of these structures would be considered on a case-by-case basis, in coordination with the property owner.
- 4. Category 4 (green): If the flood water depth at the structure is less than 0.5-feet, and if the structure is outside the floodway and within the Revision Reach, the Diversion Authority would field verify the structure elevation via a topographical survey to confirm the impacts. The field verification would result in the production of a FEMA Elevation Certificate. If the field verification confirms that the structure is impacted (for the purposes of structure mitigation, an impact is defined as any total depth greater than 0.01-feet during a 100-year flood event), the Diversion Authority, with the property owner, would consider non-structural measures for the

structure as well as an offer to acquire the structure via the typical acquisition process following an appraisal. Non-structural measures for residential structures may include adjusting elevation, developing ring levees, relocation of structures, or acquisition. Non-structural measures for non-residential structures may include dry flood proofing, wet flood proofing, adjusting elevation, developing ring levees, relocation of structures, and acquisition. Wells and septic systems serving residences that would remain would be modified to prevent impacts from flooding. Each of these structures would be considered on a case-by-case basis, in coordination with the property owner.

5. Category 5 (white): The USACE proposes to conduct a legal analysis for land and structures for which the impacts are not mitigated as described above in order to determine if the impacts rise to the level of a "taking" under the Fifth Amendment of the U.S. Constitution. If the USACE takings analysis determines that mitigation would be required, the Diversion Authority would be responsible for performing the mitigation in accordance with the 2018 Property Rights Acquisition and Mitigation Plan.

Table 3-3 Structure Mitigation Matrix Proposed by USACE or Fargo-Moorhead Diversion Authority (FMDA) (more information on Zones 1 and 2 can be found in SEIS section 3.10) (Source: Appendix F)

| Upstream<br>Structure<br>Mitigation<br>Area | Mitigation<br>Category 1<br>(Structures in<br>Floodway) | Mitigation Category 2 (Total depth greater than 2-foot)  | Mitigation Category 3 (Total depth between 2-feet and 0.5- feet)  | Mitigation<br>Category 4<br>(Total depth less<br>than 0.5-feet)   | Mitigation<br>Category 5<br>(Outside Revision<br>Reach)   |
|---|---|--|---|---|---|
| USACE<br>Zone 1                             | Structure<br>Acquisition<br>and Removal                 | Not Applicable   | Not Applicable  | Not Applicable  | Not Applicable  |
| USACE<br>Zone 2                             | Not<br>Applicable                                       | Structure<br>Acquisition and<br>Removal  | Mitigation via<br>Non-structural<br>Measures or<br>Acquisition and<br>Removal   | Mitigation via<br>Non-structural<br>Measures or<br>Acquisition and<br>Removal   | Not Applicable  |
| Outside of<br>USACE<br>Zones                | Not<br>Applicable                                       | <ul> <li>FMDA:         <ul> <li>Structure</li> <li>Acquisition</li> <li>and Removal</li> </ul> </li> <li>USACE: Not         <ul> <li>Applicable</li> </ul> </li> </ul> | <ul> <li>FMDA: Non-structural         Measures or         Acquisition         and Removal</li> <li>USACE: Not         Applicable</li> </ul> | <ul> <li>FMDA: Non-structural         Measures or         Acquisition         and Removal</li> <li>USACE: Not         Applicable</li> </ul> | <ul> <li>FMDA: To be determined by USACE Takings         Analysis</li> <li>USACE: Takings         Analysis</li> </ul> |

# 3.4 WETLANDS

"Wetland" is a general term that refers to land where saturation with water is the dominant factor determining the nature of soil development and the types of plant and animal communities living in the soil and on its surface (Cowardin, December 1979). The Clean Water Act (CWA) defines the term wetland as "those areas that are inundated or saturated by surface or ground water at a frequency and duration sufficient to support, and that under normal circumstances do support, a prevalence of vegetation typically adapted for life in saturated soil conditions. Wetlands generally include swamps,

marshes, bogs and similar areas." Differences in soil, topography, climate, hydrology, and human disturbance, along with other factors, influence wetlands.

Wetlands that are determined to be Waters of the United States are regulated under Section 404 of the CWA. Potential impacts to these wetlands may require a Water Quality Certification per Section 401 of the CWA. Wetlands within Minnesota are subject to regulation under the Minnesota Wetland Conservation Act (WCA) administered by the local governmental unit. All of these regulatory programs incorporate the concept of wetland mitigation sequencing that requires project proposers to first avoid wetlands, then minimize any unavoidable impacts, and lastly mitigate for what can't be avoided and minimized.

## 3.4.1 Affected Environment

The 2016 Final EIS identifies the setting and types of wetlands that are present in the area. Most notably, the majority of wetlands in the Project Area are isolated, seasonally flooded basins, often called prairie potholes (Eggers and Reed, 2011). Other wetland types present in the area (at much lower acreages) include shallow marsh, shrubb-carr and wet meadow (Eggers and Reed, 2011). There are also likely Type 1 forested wetlands associated with floodplain forests in the Project Area that are not accounted for in this section; however, these resources are addressed under Section 3.5 (Aquatic and Terrestrial Resources).

# 3.4.2 Environmental Consequences

The location of rivers, existing structures, and optimal project operation influence the Project route; therefore, route design options to completely avoid wetland impacts are not practicable at the scale necessary to meet the purpose of the proposed Project. Design constraints include natural river channels, transportation infrastructure, safety, economics, and property ownership issues. For these reasons, no alternative that totally avoids wetland impacts is practicable for the Project.

Direct wetland impacts would occur due to construction activity or indirectly due to changes in hydrology along rivers or through inundation during project operations. The evaluation of direct wetland impacts is related to the location of the wetland, with respect to the Project features footprint. Indirect wetland impacts are more difficult to identify, but would be a function of the change in hydrology and sensitivity of the wetlands. In most cases, indirect wetland impacts would result in changes to wetland type or changes to wetland extent.

# 3.4.2.1 Plan B

Direct impacts are those impacts that would include Project construction associated with permanent alteration of a wetland, which could include dredging, draining, filling and the excavation. Construction of Project components that would directly impact wetlands include: the Diversion Channel, excavated material berms, shallow drainage ditches outside the berms, embankments, and roads. The Project would have direct impacts from construction of an open culvert structure at Wolverton Creek, and control structures at the Red and Wild Rice Rivers; aqueducts in the Maple and Sheyenne Rivers; as well as the rerouting of the Lower Rush and Rush Rivers into the Diversion Channel. The City of Oxbow, Village of Hickson, and Bakke Subdivision (OHB) ring levee construction would also directly impact wetlands.

Wetland impacts from construction of the Diversion Channel and the OHB ring levee are described in the 2016 Final EIS. The relocation of the Dam/Southern Embankment and

associated Tieback Embankments has resulted in different wetland impacts for those features. Plan B would directly impact approximately 36 fewer wetland acres than the previously-proposed Project.

The Project footprint and the OHB ring levee is estimated to create 1,716 acres (Table 3-4) of direct impacts to wetlands. Table 3-5 compares and summarizes the total wetland impacts in the Project footprint and Dam/Southern Embankment by Eggers and Reed Classification. Small remnant wetlands may remain adjacent to the Project footprint but would likely be considered an indirect impact by changing the wetland type and, therefore, would require appropriate mitigation.

Table 3-4 Estimated Direct Wetland Impacts by Wetland Type

| Wetland Type (Eggers and Reed) | Total project (acres) | Southern Embankment (acres) |
|--------------------------------|-----------------------|-----------------------------|
| Open water                     | <1                    | 0.0                         |
| Seasonally flooded basin       | 1,468                 | 155.6                       |
| Wet Meadow                     | 161                   | 71.4                        |
| Shallow Marsh                  | 88                    | 17.0                        |
| Shrub-Carr                     | 0                     | 0.0                         |
| Total Acres                    | 1,716                 | 244.0                       |

Source: USACE 2018 Wetland Inventory

NOTE: Does not include OHB Levee impacts, which would add an additional 45.3 total acres.

Table 3-5 Estimated Direct Wetland Impacts Associated with Tiebacks Embankment in Minnesota

| Wetland Type             | Embankment Impact (acres) |
|--------------------------|---------------------------|
| Open Water               | 0.0                       |
| Seasonally flooded basin | 21.7                      |
| Wet Meadow               | 13.4                      |
| Shallow Marsh            | 4.4                       |
| Shrub-Carr               | 0.0                       |
| Total Acres              | 39.5                      |

Source: USACE 2009 Wetland Inventory

In total, the USACE estimated that 124 acres of riparian and upland forest would be impacted by the Project. A portion of these forests could also be wetland. The forest area wetlands have not been delineated. Description of the existing environment, environmental consequences and mitigation of forested areas are address in Section 3.5 (Aquatic and Terrestrial Resources).

Indirect wetland impacts are considered those that result from the Project, but are not caused directly by construction of the Project footprint. Indirect impacts from the Project include changes in hydrology of wetlands, sedimentation occurring over time in the inundation area, and temporary flood inundation occurring due to Project operation.

Indirect wetland impacts could occur from changes in hydrology of wetlands as a result of existing drainage patterns being cut off by the Diversion Channel or the OHB ring levee construction as addressed in the 2016 Final EIS. Inundation of wetlands upstream of the Dam/Southern Embankment would occur from Plan B operation.

Isolated flooding of wetlands could also occur throughout the Project Area due to drainage and ephemeral streams being cut-off by Project features. This wetland inundation would not be limited to Project operations. Most of the wetlands in the Project Area are underlain with fine-textured soils, and therefore, wetland loss that might occur from cutting off drainage to wetlands is expected to be minor. Most wetlands outside the Project footprint rely on surface water runoff and have relatively small catchment areas. Potential drainage impacts on wetlands outside the Project footprint and inundation area are unlikely since any such wetlands would be far enough away that a hydrologic connection would not exist.

Project operation may increase inundation of some wetlands in the Project Area compared to flood events occurring under existing conditions. In some areas, Project operation floodwater depths are estimated to be over five feet. The additional inundation from Project operation could result in changes to the existing vegetation communities; however, duration of inundation is anticipated to be temporary and, for most wetlands, to cause seasonal flooding similar to existing conditions. Flood duration, depth, and associated drainage or infiltration rate changes within the wetland basins could cause changes in wetland type over time through repeated killing of vegetation, sediment deposition, and in some locations, scour.

The National Wetlands Inventory (NWI) dataset was reviewed to approximate the potential indirect wetland impacts caused by new inundation within the Project Area (Table 3-6). NWI classifications were interpolated to Circular 39 wetland types for comparison. Field verification would be necessary to more accurately reflect existing acreages and types as well as confirm potential impacts. The majority of potential impacts would be to Type 3 shallow marsh.

Table 3-6 Estimate of Indirect Wetland Impacts from New Inundation During the 100-year Flood

| Wetland Type                 | Minnesota            | North Dakota         | Total |
|------------------------------|----------------------|----------------------|-------|
|                              | <b>Wetland Acres</b> | <b>Wetland Acres</b> | Acres |
| Type 1 (seasonally flooded)  | 12.4                 | 41.4                 | 53.8  |
| Type 2 (fresh (wet) meadows) | 0.0                  | 0.0                  | 0.0   |
| Type 3 (shallow marsh)       | 7.2                  | 120.6                | 127.8 |
| Type 4 (deep marshes)        | 15.3                 | 42.1                 | 57.4  |
| Type 5 (shallow open water)  | 3.6                  | 0.0                  | 3.6   |
| Type 6 (shrub swamp)         | 0.0                  | 1.7                  | 1.7   |
| Type 7 (wooded swamp)        | 8.6                  | 0.2                  | 8.8   |
| Type 8 (bogs)                | 0.0                  | 0.0                  | 0.0   |
| TOTAL ACRES                  | 47.1                 | 206.0                | 253.1 |

Source: NWI, Cowardin et al. 1979; US Fish and Wildlife Service

Portions of the area that would be inundated during Project operation have a history of row-cropping wetlands made feasible by using field drain tile. Existing agricultural activities result in a high potential for sediment transport due to loose, fine-textured surface soils exposed via plowing. The fine particles of soil in the Red River Basin tend to stay in suspension in the water column during floods except in areas where water velocity is significantly reduced. The greatest potential for sediment to cumulatively fill shallow wetlands would be near the Southern Embankment and oxbow cut-offs along the Red and Wild Rice Rivers, where flood inundation would be the greatest and most frequent. Wetland types could change over time in the inundation area due to sediment deposition during Project operation. Wetlands downstream of structures may also be affected through increased velocities and resulting scour due to the

structures. Without further hydrological aggradation and scour modeling, precise predictions of impacts are difficult to determine.

# 3.4.2.2 No Action Alternative (with Emergency Measures)

Under the No Action Alternative (with Emergency Measures), wetland impacts from flood events would remain the same as existing conditions. Indirect wetland impacts from flood events would not change from the existing situation. Emergency measures would be used to reduce flooding in certain areas, which could alter the flow causing flooding or changes in other areas. Flooding that could occur would be temporary, and wetland impacts would occur slowly over a long period of time as part of flood dynamics and from other system influences.

# 3.4.3 Proposed Mitigation and Monitoring Measures

Wetland impacts due to construction of the Diversion Channel and the OHB levee would be addressed under Army Permit No. NWO-2013-1723-BIS and NWO-2014-0236-BIS, respectively. Again, these impacts have not changed from the 2016 Final EIS. Construction of the water control structures and the Southern Embankment for Plan B would require 244 acres of wetland impacts to be mitigated. Additional mitigation is also proposed from surplus wetland mitigation credits associated with wetland creation within the Diversion Channel. The majority of the wetland creation credits within the Diversion Channel are needed to mitigate wetland impacts from construction of the Diversion Channel. Any surplus wetland creation credits could be available for mitigation of other Project component wetland impacts. These potential surplus wetland creation credits would not be available for mitigation of wetlands in Minnesota under WCA because all of these credits are in North Dakota.

Under current WCA rules, mitigation would need to be located within a defined area in Minnesota and possibly of a defined wetland type, depending on whether mitigation banking is used or a Project-specific mitigation plan is developed. Currently, there are wetland bank options in Minnesota that would provide the necessary credits for Project impacts occurring in Minnesota. The USACE Regulatory In-lieu Fee and Bank Information Tracking System identifies 53.79 wetland credits available for purchase in the primary service area of the project. Preferred sites for wetland bank options are those that are within the bank service area local or near where the impacts would occur. In addition, there are two sites within Clay County that are currently undergoing wetland restoration, which could potentially be used as a mitigation option. Tieback embankment impacts that occur in Minnesota east of the Red River would be 39.5 acres as summarized in Table 3-5 and are proposed to be replaced per WCA. A determination of the specific wetlands within Minnesota that would require a wetland replacement plan has not been made. Some of the wetlands may be exempt from replacement under WCA. Wetland impacts may also be addressed as part of MPCA's 401 Water Quality Certification, if the USACE uses the traditional Section 404 permitting process for fill within waters of the United States.

It would be difficult, if not impossible, to monitor changes in wetland type and extent within the inundation area that result only from Project operations. Many of these wetlands would be inundated under existing conditions. Although Project operation would increase the depth and duration of the inundation of these wetlands, attributing any wetland change to this increased inundation is very subjective and difficult to separate from other impacts, such as flooding under existing conditions, and existing landscape stressors, such as agriculture and its associated drainage and erosion. The Project proposers have not identified any mitigation for indirect wetland impacts.

## 3.5 AQUATIC AND TERRESTRIAL RESOURCES

"Aquatic and Terrestrial Resources" is an environmental topic evaluated in the SEIS that combines three EIS sections from the 2016 Final EIS: 1) Fish passage and Biological Connectivity, 2) Wildlife and Wildlife Habitat and 3) Stream Stability.

#### 3.5.1 Affected Environment

The 2016 Final EIS describes the landscape, rivers and streams, habitats and animal and plant species known to be present in the Project Area. A summary of the major features described includes:

- The landscape is dominated by cropland with a fair amount of wetlands.
- The primary rivers and streams in the Project Area include the Red River, Wild Rice River, Sheyenne River, Maple River, Lower Rush River, Rush River, and Wolverton Creek. These water courses are subject to riverbank slumping after flood events.
- A Qualitative Habitat Evaluation Index (QHEI) assessment and Index of Biological Integrity (IBI)
  assessment was completed by the Diversion Authority and USACE (URS, 2013) as part of the
  fisheries and macroinvertebrate inventory and assessment of streams in the Project Area. These
  assessments identified all the potentially affected streams as poor or very poor.
- Key habitats in the Project Area include prairie, wetland-non-forest, river-headwater to large, river-very large and forest-lowland deciduous.

The Natural Heritage Information System (NHIS) was reviewed in June 2018 to query if any additional known occurrence of state-listed species have been identified in the Project Area since the 2016 Final EIS. The NHIS review did not identify any additional known occurrences of state-listed species in the Project Area. The NHIS review did, however, identify a known occurrence of the rusty patched bumble bee (*Bombus affinis*), which is a federally-listed endangered species. The USACE coordinated with the U.S. Fish and Wildlife Service (FWS) regarding this species in June 2017. FWS stated that there are no recent verified observations in the greater Fargo area. The NHIS review also identified the presence of a Minnesota Biological Survey (MBS) Site of Moderate Biodiversity and "northern terrace forest", which is a rare native plant community. This type of native plant community is vulnerable to extirpation in Minnesota and has been documented in multiple locations along the Red River in the vicinity of the proposed Project.

## 3.5.2 Environmental Consequences

Environmental consequences to aquatic and terrestrial resources would result from direct construction footprint impacts and indirect impacts from changes in hydrology and hydraulics. Changes in hydrology and hydraulics as well as floodplain extents could have effects on aquatic habitat, fish and macroinvertebrate populations and life cycles (e.g., migrations and spawning). Terrestrial habitat within the Project Area is somewhat limited given the extensive agricultural land use and urban development. There are no known prairie remnants within the Project Area, however the Project would result in direct and indirect impacts to floodplain forests (forest-lowland deciduous). Potential effects to non-forested wetlands are described in SEIS Section 3.4.

# 3.5.2.1 Plan B

Environmental consequences of Plan B that are potentially different than what was evaluated in the 2016 Final EIS are associated with changes to inundation and duration of Project operation

and changes in the location of water control structures, Southern Embankment and Tieback Embankments. Environmental consequences for construction of the Diversion Channel and OHB levee are not anticipated to be substantially different than what was identified in the 2016 Final EIS.

#### 3.5.2.1.1 Construction

Footprint impacts would occur to rivers and streams from construction of water control structures and the Tieback Embankments. The proposed locations of the Wild Rice River Control Structure (WRRS) and the Red River Control Structure (RRS) are in the dry land adjacent to existing river segment. Following construction, the rivers would be diverted through a constructed channel through the control structures. The existing river segment would be abandoned. Both WRRS and the RRS essentially remove a meander in the river on which they are constructed, resulting in a straightening of the river and removal of aquatic habitat. The RRS would measure approximately 400 feet long by 350 feet wide and remove 13 acres of aquatic habitat. The WRRS would measure approximately 450 feet long by 300 feet wide and remove 8 acres of aquatic habitat. Preliminary plan and profile drawings of the RRS and WRSS are in Figures 4 through 7.

The constructed channels would result in a straightening of each of these rivers, which may result in a long-term indirect impact to channel geomorphology. Redirecting the natural river meander bends into a constructed channel bordered on either side by the Southern Embankment would result in a variety of consequences in hydrology, geomorphology, aquatic habitat loss, sediment transport-deposition resulting in an overall stream instability through these reaches.

Channel meanders and associated river pool features act to dissipate energy within the stream. Loss of this natural energy dissipating function and the increase in slope caused by removing a meander bend may result in bed scour downstream of the constructed channel. In addition, the constructed channels would have a bottom width as wide as the control structures. Over-wide channels can result in sediment aggradation within the channel through the loss of concentrated flow at low flows and straightened reaches tend to laterally scour over time as the river adjusts to a stable pattern. Furthermore, the Southern Embankment acts to constrict the channels, cutting-off access to the floodplain downstream of each structure. The loss of access to the floodplain results in a loss of sediment and nutrient input into the waterway and energy dissipation as the river over-tops its banks. This would result in a sediment-starved river system downstream of the constructed channels. DNR predicts the combined changes will result in an overall channel instability downstream of the constructed channel. To address potential erosion, the project proposer will likely need to armor the channel and banks downstream of the control structures and constructed channels.

Additionally, the three gates planned for the RRS and two for the WRRS are separated by abutments that can collect debris and increase velocities through the structures (until it can be removed), thus creating conditions that could reduce fish passage. The details and effectiveness of these features has not been developed.

The Eastern Tieback Embankment is proposed to cross Wolverton Creek using a nongated culvert structure. Wolverton Creek would then be able to flow through the Tieback Embankment into the Benefitted Area. The Wolverton Structure would measure approximately 85 feet long by 125 feet wide and remove one acre of aquatic habitat from the stream. A preliminary plan and profile drawing of the Wolverton Creek Structure is found in Figure 3.

Other impacts to aquatic habitat occur from the Sheyenne and Maple River Aqueducts, as well as the abandonment and redirect of the Lower Rush and Rush Rivers into the Diversion Channel. The aquatic habitat impact for the entire project footprint is 46 acres, including 18 acres of impact from the Sheyenne River and Maple River Aqueducts. For the Rush River and Lower Rush River, 2.1 and 3.4 miles, respectively, of river channel on each river would be abandoned from Project construction, as the flows from each river would be directed into the diversion channel. These impacts are all fully described in the 2016 Final EIS.

Construction of the above project features would also directly impact riparian vegetation that serves as both aquatic and terrestrial habitats for various plant and animal species at different life stages. This riparian area is also important foraging or nesting ground for various wildlife species such as waterfowl, turtles, and amphibians. The dominant riparian vegetation within the potentially impacted areas is floodplain forest. The importance of these forested floodplains is amplified due to the relatively scarce habitat available within the Project Area.

Floodplain forest impacts from construction of the entire Project would result in the loss of 63 acres of floodplain forest and 61 acres of upland forest, totaling 124 acres of total forest impact.

Construction of structures and the Southern Embankment across the Wild Rice River, Red River, and Wolverton Creek floodplains would limit the ability of these rivers to inundate the floodplain downstream of project features. This would result in decreased nutrient cycling and riparian vegetation for those portions of floodplain that would no longer be inundated. This would, in turn, impact the river ecology of the area, potentially disrupting the complex interrelationships of biota in the area.

Aquatic organism passage (i.e., the ability to migrate upstream or downstream) on rivers and tributaries is important to the overall health of an aquatic community. Aquatic organisms include macroinvertebrates, mussels, amphibians, fish and other aquatic species. A number of factors can affect aquatic organism passage. These factors can be naturally occurring, such as flow velocity or changes in stream stability; and human-caused, such as river impoundments, or dams and other structures acting as barriers (e.g., high velocities through culverts and perched culverts). The Project has the potential to disrupt aquatic organism passage through the construction of the diversion channel, associated control structures, and tieback embankment, as well as through modification of the natural hydrology of the Project Area by controlling water flow and staging water during flood events.

Aside from physical barriers such as dams, impacts to fish and aquatic organism passage are generally a function of water velocity and distance fish need to travel. In the Red River Basin, velocities below 2 feet/second are sufficiently low that distance is typically not a concern for large river species. Stream velocities and the distance through the

control structures and culvert, whether the Project is operating or not, can be used to estimate potential impacts to connectivity. At the 10-year flood event, water velocity through the WRRS is estimated at 2.9 feet/second and water velocity through the RRS is estimated at less than 2 feet/second. The Wolverton Creek non-gated culvert structure would have an estimated water velocity of 3.4 feet/second at a 10-year flood event. Based on this information, the WRRS and the Wolverton Creek non-gated culvert structure could result in additional impediments to fish and aquatic organism passage under certain conditions when the Project is not operating. Other features of the Project, such as the Maple and Sheyenne River Aqueducts, may also impact passage.

In addition to aquatic organism passage impacts from potentially increased velocities, the structures themselves have the potential to further limit biological connectivity by changing the riverine physical environment within at each structure. In-stream design components likely associated with these structures include concrete structures themselves along with associated rip-rap, baffles, and wing-walls, which have the potential to further limit passage by fish and other aquatic wildlife, such as turtles and amphibians, in the area.

# 3.5.2.1.2 **Operation**

Environmental consequences to the Sheyenne River, Maple River, Rush River and Lower Rush River from operation of aqueducts and the Diversion Channel are described in the 2016 Final EIS. The Project is proposed to operate only when flood discharges exceed 21,000 cfs, which would reduce potential impacts to biological connectivity, but not eliminate them. Biological connectivity and fish passage could be impacted by the presence of the RRS, WRRS and Wolverton Creek structures, regardless of whether or not the Project is operating, due to the increased water velocities at the WRRS and the Wolverton Creek culvert, flowing water in the diversion channel as an attractant to fish, and potential geomorphological changes. Based off historical gage data, the Project would have operated five times since 1969 with an average duration of six days under Plan B compared to operating 10 times for an average of 6.8 days with the previouslyproposed Project. After the Draft SEIS was prepared, the USACE refined the H&H model to study staging area drainage. Based on the refinements, Project operations would result in about 10-14 days of gate operation (i.e., flows are manipulated by Project). Outside of gate operation, it is estimated that there would be a couple additional days of higher velocities through structures on each end of the operation (start and finish) that would inhibit fish passage.

Project operation has the potential to alter velocities and depth on the Wild Rice and Red Rivers. This could lead to impacts on aquatic habitat, such as changes to the prevalence and location of deep or shallow pools. Sedimentation could occur in the inundation areas while scour is likely to occur in the downstream/benefitted areas. These changes in river depth and width associated with sedimentation and scour would likely result in impacts to aquatic habitat over time. Pools slowly fill with sediment, and banks and riffles may scour over time. Each of these river features provide habitat to fish, invertebrates, and other aquatic life.

Project operation may also create stream instability through changes in hydrology and increased inundation, leading to riverbank slumping and bed scour at control structures.

The 2016 Final EIS provides additional detail about these potential environmental effects. Specific aspects of Plan B that were not addressed in the 2016 Final EIS include:

- the change to begin Project operation at 21,000 cfs (reducing frequency of operation from a 10-year event to a 20-year event),
- decreased rate of draining the inundation area as the flooding recedes,
- the Eastern Tieback Embankment interaction with Wolverton Creek, including the proposed use of a non-gated culvert structure for the Creek to pass through the levee.

The changed frequency of operation with Plan B would lessen the potential for adverse effects associated with changes in hydrology. The decreased rate at which the inundation area is drained would lessen the potential for adverse effects associated with riverbank slumping. The changes to the Eastern Tieback Embankment and the nongated culvert structure for Wolverton Creek would increase the potential for adverse effects associated with bed scour at the culvert location.

# 3.5.2.2 No Action with Emergency Measures

Under the No Action Alternative (with Emergency Measures) aquatic habitat, aquatic organism passage, fish migration and fish mortality would remain similar to the existing conditions. This includes variable flow rates and other factors that influence aquatic habitat, fish passage and mortality in the Red River, Wild Rice River, Sheyenne River, Maple River, Rush River, Lower Rush River, and Wolverton Creek. Habitat within these rivers would continue to be influenced by the flooding patterns that currently occur and potentially contribute to channel scouring and/or siltation of aquatic habitat. There may be some localized impacts from the implementation of flood control measures. In most cases, emergency measures would include adding height to existing levees or adding temporary levees to protect additional areas. However, these actions are unlikely to be conducted directly within river channels and result in aquatic resource impacts. Emergency measures could also have incidental impact on terrestrial resources that are anticipated to be temporary and minor.

# 3.5.3 Proposed Mitigation

The USACE is proposing the use of an Adaptive Management and Mitigation Plan (AMMP) to address mitigation requirements for the Project. This plan is envisioned as a living document that would be updated as additional information on Project design and monitoring become available. The current version of the AMMP is provided as Appendix G. This document proposes to provide mitigation for impacts to aquatic habitat, forests and direct wetland impacts. Concerns about impacts to river geomorphology, indirect wetland impacts, biological connectivity and fish stranding are proposed to be addressed by monitoring Project impacts to determine if mitigation is warranted.

Potential mitigation options for aquatic habitat that are identified in the AMMP include:

- Restoration of the Bois de Sioux River
- Restoration of the Lower Otter Tail River
- Restoration of the Sheyenne River
- Drayton Dam Fish Passage
- Red River Fish Passage Retrofit
- Sheyenne River Fish Passage

Other Fish Passage Projects (unspecified)

The restoration projects would improve river habitat by connecting oxbows and re-creating more natural riverine conditions in areas where the rivers have been channelized or otherwise degraded. The fish passage projects would construct rock rapids or make other modifications to existing dams and water control structures to improve fish and other aquatic organism passage through these features.

The AMMP identifies that approximately 253 acres of floodplain forest would need to be created to mitigate the 124 acres of floodplain forest removed. The increase in acres needed for mitigation is intended to account for the lengthy time period required to grow trees in newly-created floodplain forest. Non-forested wetland mitigation is addressed in SEIS Section 3.4.

There is some uncertainty about the degree of impact the Project would have on fish passage and biological connectivity. The main project feature that has been adjusted to address fish passage and biological connectivity is the frequency of operation. Limiting Project operation to flood events above the 20-year flood allows more natural hydrology through the Project Area for all flood events below the 20-year event. Preliminary concepts for design of the water control structures has included rock riffles or other features to increase roughness and decrease water flow velocities through the structures. Though discussions have been held, USACE/Diversion Authority have not committed to mitigation for fish and aquatic organism passage at this time. The previously-proposed Project's mitigation included a modification of Drayton Dam, located further downstream on the Red River, which DNR determined to be an appropriate level of mitigation for impacts to fish passage.

For aquatic impacts associated with the RRS and WRRS, the USACE and Diversion Authority have proposed to utilize Index of Biological Integrity (IBI) to calculate required mitigation for aquatic habitat impacts. They proposed the constructed channels toward mitigation and utilized IBI calculations to determine this to be sufficient. However, as explained above, constructed channels would likely cause indirect impacts up and downstream and would have limited ability to re-create habitat for aquatic life. Though construction plans are preliminary at this time, the proposed constructed channels would likely be wider in the channel base and have engineered bank-stabilizing features such as rip-rap and baffles. The control structures would also limit migration by various forms of aquatic life through the channels. The constructed channels would contain no natural micro-habitat features found in natural channels such as pool and riffle features. Use of constructed channels would favor more tolerant fish and other aquatic species such as fathead minnows and creek chubs. Due to these factors, DNR recommends off-site mitigation for aquatic footprint impacts, as any in-channel mitigation will likely be of limited value.

DNR has identified concerns with the proposed mitigation. These concerns include:

- Feasibility of monitoring to capture Project-related indirect wetland impacts.
- Use of IBI as sole source of habitat quality assessment in mitigation calculations. IBI is utilized as an indicator of watershed habitat, not specific locations within a river reach.
- Potential for the RRS and WRRS cutting off meander bends and, therefore, shortening the river reaches.
- Proposed use of engineered channels that connect the river to the control structure as mitigation for aquatic habitat impacts. This habitat within engineered channels will likely have limited natural stream design and function.
- No proposed mitigation for biological connectivity and fish passage.

• Lack of identified triggers within monitoring results that would indicate adaptation is needed, and lack of potential actions that could be responsive to monitoring results.

During public review of the Draft SEIS, the Diversion Authority and USACE engaged DNR and other area resource agencies on project impacts and environmental mitigation. Although no formal changes have been made to the AMMP, the following clarifications and revisions have been discussed:

- Realignment of the Eastern Tieback to coincide with an existing county line road. This mitigation
  would remove the existing road culvert that is an impediment to fish passage, thus reducing
  potential cumulative effects to fish passage on Wolverton Creek.
- Use of geomorphological data in addition to IBI scores for assessing riverine habitat.
- Impacts to fish passage/biological connectivity are proposed to be mitigated; however, the extent of impact and specific mitigation required has not been agreed upon. The Diversion Authority and USACE are of the opinion that constructing fish passage on Drayton Dam would provide more fish passage mitigation than the Project would impact. The DNR does not agree with this assessment and this topic is discussed in more detail near the beginning of this document in a section titled "Issues and Areas of Controversy". At this time, the Drayton Dam fish passage project is proposed as a project mitigation measure, but the extent of what this project would mitigate is still under discussion. The USACE has requested considering the Drayton Dam fish passage mitigation as partial mitigation of the aquatic habitat footprint impact in addition to mitigation for fish passage.

Permitting can only consider formal commitments of mitigation when determining sufficiency. Supplemental EIS Chapter 6 includes DNR recommendations for revisions to the AMMP.

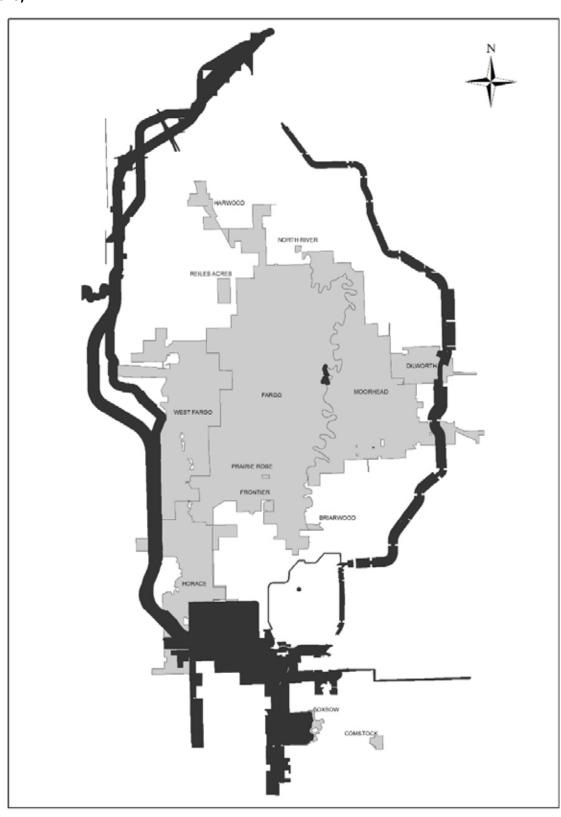
## 3.6 CULTURAL RESOURCES

Cultural resources include a wide range of sites, structures and properties that may be historic, contain archaeological artifacts or indicate other resources related to past human activities. These resources may include sites such as those with existing observable evidence of past human activities, sites of religious or cultural significance that may have no observable evidence, historic structures and buildings, or properties associated with the certain cultural practices or beliefs of a living community that are rooted in that community's history and are important in maintaining the community's cultural identity, as well as natural resources inexorably linked to cultural beliefs and practices. This section will primarily address these types of cultural resources. Although cemeteries are a cultural resource and are mentioned in this section, Section 3.10 (Socioeconomics) contains a more in-depth discussion of impacts to and proposed mitigation for cemeteries.

## 3.6.1 Affected Environment

The USACE has conducted Phase I and Phase II cultural resources surveys for various proposed alignments between 2009 and 2017. Nearly 33,400 acres have been the subject of Phase I survey to date. Cultural resources surveys have been completed for portions of Plan B and its staging area (Illustration 3-4). Previously surveyed areas present under Plan B include the former Storage Area #1, the Oxbow-Hickson-Bakke (OHB) ring levee and the Interstate 29 (I-29) road raise. The surveys have identified many cultural resource sites within the Plan B Project Area that may potentially be impacted both directly and indirectly by Plan B.

Illustration 4 Tracts surveyed for cultural resources, indicated in black, equal 33,385 acres. (Source: USACE, 2018)



Those portions within the Area of Potential Effect (APE) for direct and indirect impacts by the Plan B Project that were not included in previous surveys would need to be surveyed in order to document unidentified National Register of Historic Places (NRHP), NRHP-eligible, or NRHP-recommended sites that may be impacted. This additional information is also needed to determine appropriate mitigation for impacts. The USACE has indicated that the necessary additional cultural resource surveys are underway or would be completed prior to construction. Based on the currently-surveyed areas (Illustration 3-4), additional Phase I surveys for Plan B would be needed in the following areas:

- 1. The newly-aligned Western Tieback.
- 2. Portions of the Dam/Southern Embankment alignment, primarily in Minnesota.
- 3. Transportation corridors.
- 4. The newly-aligned Eastern Tieback, including the Wolverton Creek crossing.
- 5. The majority of the new staging area.
- 6. The APE for direct and indirect effects for the increased river stage to 37 feet through town.

All additional built environment surveys and any visual effects surveys would be required following delineation of the floodway and acquisition of right-of-entry for the relevant parcels. A shoreline survey would be required within the channels of the Wild Rice River, Red River of the North, and sections of Wolverton Creek to ascertain whether any cultural resources sites would be exposed by bank line erosion and to provide a baseline for comparison with Project effects. These surveys would also be performed following delineation of the floodway and acquisition of right-of-entry for the relevant parcels.

#### **NRHP** Criteria

To be eligible for the National Register of Historic Places, the site must meet one of the National Register criteria (National Park Service [NPS] 1995:3).

- Criterion A under Criterion A, a site would be considered for NRHP nomination if it can be associated with an event that is significant to history.
- Criterion B under Criterion B, a site would be considered eligible if it can be associated with the lives of significant persons in our past.
- Criterion C under Criterion C, a site would be considered eligible if it:
  - o embodies a distinctive characteristic of a type, period, or method of construction,
  - o represents the work of a master,
  - o possesses high artistic value, or
  - represents a significant and distinguishable entity whose components may lack individual distinction.
- Criterion D under Criterion D, a site would be considered eligible if it has yielded, or is likely to yield, information important to our understanding of history or prehistory.

Further, a Traditional Cultural Property (TCP) can be considered eligible for inclusion in the National Register because of its association with cultural practices or beliefs of a living community that are (a) rooted in that community's history, and (b) are important in maintaining the continuing cultural identity of the community, (NPS 1998:1).

Finally, to be eligible for the National Register a site must also possess several, if not most, of the following aspects of integrity, such as location, design, setting, materials, workmanship, feeling, and association.

## 3.6.2 Environmental Consequences

Adverse effects on historic properties include, but are not limited to: physical destruction of or damage to all or part of a property; alteration of a property; removal of a property from its historical location; change of character of a property's use or physical features; introduction of visual or audible elements that diminish the integrity of a property's significant historic features; neglect of a property which causes its deterioration; and transfer, lease, or sale of property out of federal ownership or control without adequate restrictions or conditions to ensure long-term preservation.

## 3.6.2.1 Plan B

Potential impacts from Plan B could occur to NRHP properties and NRHP-eligible properties. The Section 106 process includes the assessment of adverse effects to historic properties (36 CFR, subpart B § 800.5). Direct impacts to cultural resources from construction of the Diversion Channel and the OHB Ring Levee for Plan B are anticipated to be similar to those described for the previously-proposed Project. The Plan B control structures, tieback embankments, and staging area are different from the previously-proposed Project, and therefore, the identified NRHP-eligible or recommended eligible sites would be different for these features. Some of the sites that were identified as located in the Benefited Area under the previously-proposed Project, might be potentially impacted under Plan B. Similarly, there might be some sites that are removed from impact with Plan B.

The following discussion on potentially-impacted sites for Plan B is not complete, but rather includes the known cultural resource sites identified as of May 2018. Future surveys would need to be conducted to fully consider Plan B impacts to NRHP-listed or eligible historic properties and determine avoidance, minimization or mitigation actions necessary. Plan B would be constructed in pieces, and would be surveyed and mitigated piece by piece prior to the start of construction.

#### 3.6.2.1.1 Diversion Inlet Structure to Wild Rice River Structure

Survey of the direct APE for the section between the Diversion Inlet Control Structure (DIS) and the Wild Rice River Control Structure (WRRS) was largely completed in 2010 and is discussed in the USACE's 2011 FFREIS. Three National Register-eligible farmstead sites 32CS5158, 32CS5168, and 32CS5169, would require mitigation plans and Memoranda of Agreements (MOAs). Site 32CS5158 is a property that has been in the family for more than a century and contains an early 20th century barn eligible under criteria A and possibly C. Site 32CS5168, eligible under criterion A, was homesteaded in 1870 and has been in the family since that time. Site 32CS5169, eligible under criteria A and C includes an historic residential building with Queen Anne style elements circa 1900. Additionally, eligible site 32CS114, St. Benedict's Catholic Church and Cemetery, is located just inside the Benefited Area within the viewshed of the Plan B alignment (Illustration 3-5). Mitigation measures for viewshed impacts to the built environment by the Southern Embankment and hydraulic structures have yet to be defined. Structures located south of site 32CS5168 are addressed below as part of the staging area.

St. Benedict's Cometery

Lower-Wild Rice and Red River Cometery

Rose Family Cometery

Rose Family Cometery

Romstock Cometery

Hemnes Cometery

Illustration 5. Partial Plan B alignment with locations of previously surveyed cemeteries and viewshed buffer indicated in blue.

Source: USACE, 2018

# 3.6.2.1.2 Wild Rice River Structure to Red River Structure

Survey of approximately 50 percent of the direct APE for the section between the Wild Rice River Structure and the Red River Structure was completed in 2014 and 2015 as part of earlier investigations for the I-29 road raise. The approximately 350 acres that comprise the eastern half of this section, south of site 32CS2653, require Phase I survey for cultural resources. Three eligible sites are located within the benefitted area's half-mile viewshed, as defined by the amendment to the Programmatic Agreement (2013). The Lower Wild Rice and Red River Cemetery (32CS2653) would be avoided by Plan B, including the road raise of County Road 81, but it lies within the viewshed buffer. The 1953 pre-stressed concrete bridge at 124th Avenue SE and Cass County Road 16 over the Wild Rice River (32CS4678) and the southernmost extent of the Freeman Farmstead site 32CS5267 also are situated within the viewshed buffer. The Freeman Farmstead is a multi-structured early 1880s farmstead, originally belonging to Ole Olson who was part of the early Norwegian settlement in the area, eligible under criterion A.

#### 3.6.2.1.3 Red River Structure to end of Eastern Tieback

Phase I survey of approximately 1,550 acres would be required in Minnesota along the section of the Plan B alignment between the Red River Structure and the end of the Eastern Tieback, including across Wolverton Creek. Archaeological and built environment resources investigations, including viewshed analyses, have not been undertaken throughout this part of the Project Area and would be required.

#### 3.6.2.1.4 Diversion Inlet Structure to end of Western Tieback

Phase I survey of approximately 800 additional acres in Cass County, North Dakota would be required along the section of the Plan B alignment between the Diversion Inlet Structure and the end of the Western Tieback. Archaeological and built environment resources investigations, including viewshed analyses, have not been undertaken throughout this part of the Project and would be required.

## 3.6.2.1.5 Plan B Staging Area

Cultural resources survey of portions of the staging area began in 2010. The previously-proposed Project's connecting channel alignment component was surveyed between 2010 and 2012 and covered areas between County Road 17 and I-29. Phase I surveys and geoarchaeological deep testing investigations for the OHB Ring Levee were completed in 2013. Additional surveys were conducted in 2014 and 2015 for the revised southern alignment and I-29 road raise. Six cemeteries located in the staging area were surveyed in 2014: three in North Dakota and three in Minnesota. A seventh cemetery, also surveyed in 2014 and located at Comstock (CY-HCR-008), lies east of and outside the staging area.

Within these previously-surveyed areas are a number of historic properties. Two of the cemeteries, Clara (CY-HCR-007), in Minnesota, and Hemnes (32RI1877), in North Dakota, are National Register-eligible (Figure 13). The Clara cemetery is eligible under criteria A for its association with the themes of rural settlement and religion. The Hemnes cemetery is eligible under criteria A for its association with the themes of rural settlement and religion, B for its relationships with local historically significant individuals, and D for its potential to yield data important to the understanding of local and regional history. A cemetery mitigation plan was prepared in 2014. The remaining cemeteries shown on Figure 13 are ineligible for listing in the National Register.

Within the previously-surveyed areas described above, there are two farmstead properties along the Wild Rice River that require mitigation plans or further investigation. The Ramstad Farmstead (32CS5109) has a number of structures that illustrate, under criterion A, the connection to local agricultural practices. Site 32CS5098, also located on property associated with the Ramstad farmstead, is reported as the location of a former log cabin structure, and requires additional field verification.

Built environment surveys and visual effects surveys would be required for the floodway. A limited shoreline survey would be conducted within the channels of the Wild Rice River, Red River of the North, and sections of Wolverton Creek to ascertain whether cultural resources sites are exposed by bank line erosion. These surveys would be performed following delineation of the floodway and acquisition of right-of-entry for the relevant parcels.

#### 3.6.2.1.6 In-town

Project design changes for the increased river stage to 37' through Fargo-Moorhead would require an additional survey for an adjusted APE for direct effects, and possibly for indirect effects if additional levee and floodwall protection is added to Plan B. These surveys would be required following delineation of the floodway and acquisition of right-of-entry for the relevant parcels.

# 3.6.2.2 No Action Alternatives (with Emergency Measures)

Conditions for the No Action Alternative (with Emergency Measures) are not anticipated to change significantly from those described in the 2016 Final EIS. Changing the hydrologic and hydraulic modeling from the Expert Opinion Elicitation Panel (EOEP) to the updated Period of Record (POR) may require an additional survey for an adjusted APE for direct effects, and possibly for indirect effects if additional levee and floodwall protection is added to the Project. These surveys would be required following delineation of the floodway and acquisition of right-of-entry for the relevant parcels.

# 3.6.3 Proposed Mitigation and Monitoring Measures

The description of the USACE's compliance with Section 106 of the NHPA and the Programmatic Agreement has not changed and is described in the 2016 Final EIS. Proposed cemetery mitigation has changed since the 2016 Final EIS and is discussed in detail in Socioeconomics section 3.10.

# 3.7 INFRASTRUCTURE

This section describes Plan B infrastructure related to roads, bridges, railroads and drainage within the Project Area and the potential impacts from construction and operation of the proposed Project. The No Action Alternative (with Emergency Measures) is also discussed, along with proposed mitigation and monitoring.

The Diversion Authority prepared a FM Diversion Plan B Transportation Master Plan (Transportation Plan, Appendix D) that evaluates impacts to the existing transportation network to account for modifications within the Dam/Southern Embankment. The Transportation Plan includes key roads that would be raised within the staging area and areas that will be inundated during Project operation. The purpose of the Transportation Plan is to account for the major changes to transportation features with Plan B as compared to existing conditions.

# 3.7.1 Affected Environment

The Project Area has an established transportation system serving both rural and urban needs, and includes interstate highways, state highways, county roads, and township roads. The Project Area also has a number of railways and drainage ditches. The 2016 Final EIS identifies these major road, bridge, railway and drainage features. DNR is unaware of any major additions to these infrastructure categories.

# 3.7.2 Environmental Consequences

To the extent that Plan B changes impacts to highways, county roads, township roads, bridges, ditches, railroads, and water treatment facilities, potential impacts are described here.

#### 3.7.2.1 Plan B

#### 3.7.2.1.1 **Roads and Bridges**

Plan B would result in the modification of traffic patterns for local residences and farmsteads that are close to the Dam/Southern Embankment alignment, and would affect connectivity and accessibility to various locations and properties in the Project Area. As a part of Plan B, key roads will be raised within the staging area. Additional roads will be raised where they cross the Dam/Southern Embankment. Portions of the remaining roads within the staging areas will be inundated during Project operation. A general overview of road and bridge impacts is below in Illustration 3-6. Full details about road impacts, including costs, can be found in Appendix D.

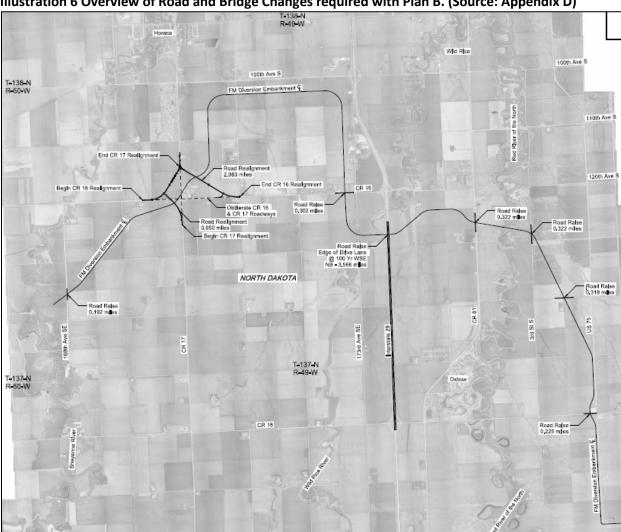


Illustration 6 Overview of Road and Bridge Changes required with Plan B. (Source: Appendix D)

As part of Plan B, key roads, including Interstate 29 (I-29) would be raised within the staging area. Additional roads, including 3rd Street South, 140th Avenue South and 160th Avenue South in Clay County, Minnesota and 168th Avenue Southeast, Cass County Highway 81 and Cass County Highways 16/17 in Cass County, North Dakota would be raised where they cross the Dam/Southern Embankment, but the remaining portions of these roads would not be raised.

Portions of the remaining roads within the staging area would be inundated for a period of time during Project operation. With Plan B, no grade raises are required or planned for U.S. Highway 75 nor the Burlington Northern Santa Fe (BNSF) Moorhead Subdivision rail line. After completion of the Project, all parcels of land would continue to have direct access off of an adjacent road. The following are major transportation feature changes associated with Plan B when compared to the previously-proposed Project:

- Interstate 29 Slight reduction in the amount of grade raise with Plan B.
- U.S. Highway 75 No grade raise needed with Plan B.
- Clay County, Minnesota:
  - Clay County Highway 7 No Dam/Southern Embankment crossing required with Plan B.
  - Clay County Highway 61 No Dam/Southern Embankment crossing required with Plan B.
  - 3<sup>rd</sup> Street South Dam/Southern Embankment crossing proposed as part of Plan
     B, but not as part of previously-proposed Project.
  - 140<sup>th</sup> Avenue South Dam/Southern Embankment crossing proposed as part of Plan B, but not as part of previously-proposed Project.
  - 160<sup>th</sup> Avenue South Dam/Southern Embankment crossing proposed as part of Plan B, but not as part of previously-proposed Project.
  - City of Comstock ring levee and associated roadway modifications is not required as part of Plan B.
- Cass County, North Dakota
  - 168<sup>th</sup> Avenue Southeast Dam/Southern Embankment crossing proposed as part of Plan B, but not as part of previously-proposed Project.
  - Cass County Highway 81 Dam/Southern Embankment crossing proposed as part of Plan B and the previously-proposed Project.
  - Cass County Highway 16 Dam/Southern Embankment crossing proposed as part of Plan B, but not as part of the previously-proposed Project. A portion of the roadway would be located in the upstream staging area for Plan B, but was not for the previously-proposed Project.
  - Cass County Highway 17 A portion of the roadway would be located in the upstream staging area for Plan B, but was not for the previously-proposed Project.
  - Cass County Highways 16/17 Requires re-alignment for Plan B to accommodate the Diversion Inlet Structure (DIS).

No changes are proposed to the OHB Levee design, so the description of infrastructure impacts described for the OHB Levee under the previously-proposed Project in the 2016 Final EIS would also apply to Plan B.

Within the Benefited Area, approximately 4.4 miles of roadway were identified for improvement in North Dakota at river stage (RS) of 37 feet, with a maximum grade raise height of 1.5 feet. While in Minnesota, approximately 4.0 miles of roadway were identified to be impacted at RS37 feet with a maximum grade raise height of approximately 4 feet.

## 3.7.2.1.2 Railroads

Under Plan B, no grade raise is needed to the BNSF Moorhead Subdivision Rail Line.

## 3.7.2.1.3 **Drainage**

Gravity drainage is the method of drainage upstream of the dam, and there is no planned pumping. Existing roadside ditches, legal drains, legal ditches, road crossings, and railroad crossings would continue to provide drainage. Where the Southern Embankment (the entire dam including the Western Tieback and the Eastern Tieback) intercepts drainage, ditches constructed along to the Southern Embankment would direct flow to the Wild Rice River, Red River, Wolverton Creek, or the Diversion Inlet Structure (see Appendix C for figures (5 and 6) showing the drainage paths provided by the ditches along the dam and figures (7, 9, 11 and 13) showing the vertical profiles of these ditches.

On the North Dakota side, Cass County Drain 47 would no longer be intersected by the Dam/Southern Embankment, and would not require a realignment of the channel, compared to the previously-proposed Project. However, Cass County Drain 27 would be intersected by the Dam/Southern Embankment. The portion of Drain 27 south of the Dam/Southern Embankment would no longer flow north through the City of Fargo, but would, instead, flow east and south parallel with the Dam/Southern Embankment and outlet just south of the Wild Rice River Structure (WRRS) during periods when the Project is not operating. Preliminary profile figures of the drainage ditches appear to indicate that Drain 51 between the Red River and the Wild Rice River, adjacent to 174<sup>th</sup> Ave, might be impacted by the Dam/Southern Embankment and rerouted to the Wild Rice River. These areas are identified in Illustration 3-7, below.

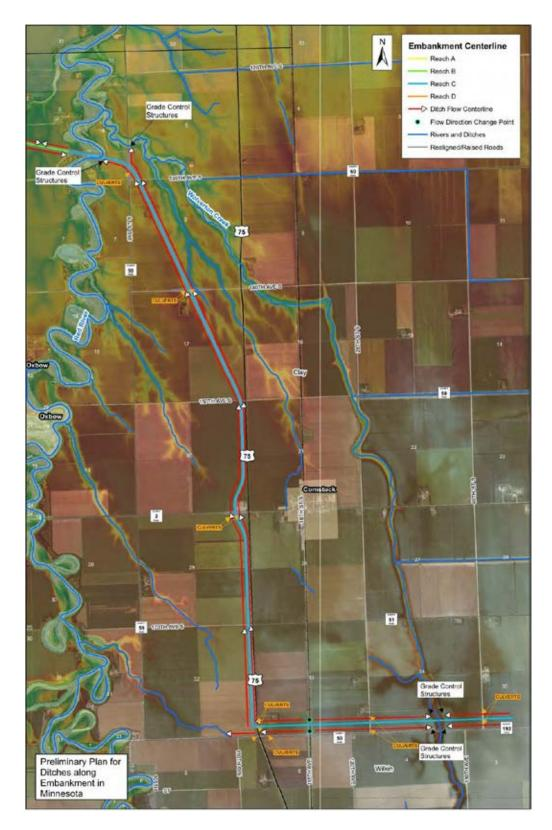
# Illustration 7 Preliminary Plan for Ditches along Embankment, North Dakota, Plan B. (Source: Appendix D).



On the Minnesota side, the Dam/Southern Embankment has been realigned such that it follows relatively high ground from the Red River to Highway 75. Then, it extends south to a location

that is approximately 500 feet north of the Clay/Wilkin County line, at which point the Eastern Tieback extends east across Wolverton Creek to a location of high ground. This new alignment eliminates the need for many local drainage pattern changes. A non-gated culvert structure through Wolverton Creek would allow flows to continue through the tieback (more information on impacts to Wolverton Creek can be found in Section 3.2—Hydrology and Hydraulics). All other creek tributaries would naturally drain away from the proposed alignment without the need for reshaping or reconstruction (except in cases where local drainages intersect the Dam/Southern Embankment and local drainage would be picked up by the parallel local drainage ditches that are proposed to be constructed adjacent to the dam/southern embankment and conveyed). A local ditch would be constructed on either side of the Eastern Tieback to drain local water to Wolverton Creek. All water adjacent to the Dam/Southern Embankment would flow in a local drainage ditch parallel to the Dam/Southern Embankment toward the Red River and Wild Rice River. These areas are identified in Illustration 3-8, below.

Illustration 8 Preliminary Plan for Ditches along Embankment, Minnesota, Plan B. (Source: Appendix D)



# 3.7.2.1.4 Water Treatment Facilities

Under Plan B, the Comstock, Minnesota sewage lagoons are not anticipated to be impacted. However, the existing water treatment plant located near St. Benedict's would be on the wet

side of the proposed Southern Embankment, which would require removal of the water treatment plant and mitigation of the impacts to the Cass Rural Water Users District (CRWUD).

# 3.7.2.2 No Action Alternative (with Emergency Measures)

The No Action Alternative (with Emergency Measures) would result in numerous highway and railroad bridge closures and the airport closure during flood events. The cities of Fargo and Moorhead each have ongoing and future flood damage reduction (FDR) projects. These projects provide benefit in reducing the potential for flooding in Fargo and Moorhead, and therefore, also reduce the potential magnitude of impact on infrastructure and public services. Emergency measures, such as sandbagging and temporary levees, would be constructed where gaps in FDR project protection exist to tie into existing levees. A temporary levee may be constructed across a roadway, which would disrupt traffic flow in that area. Emergency measures could also be targeted toward specific infrastructure, such as a water treatment plant, as needed to reduce flood risk. Emergency measures also includes floodwall closures.

Predicting whether the emergency measures would be effective enough to avoid impacts to public infrastructure and public services is dependent on each flooding event. Emergency measures have been effective in the past when there has been enough lead time to prepare for flooding. However, there is a risk of the temporary structures failing, which would result in significant flooding in certain areas and potentially significant impacts to infrastructure and delivery of public services.

## 3.7.3 Proposed Mitigation and Monitoring Measures

# 3.7.3.1 Roads and Bridges

Construction of road and rail bridges over the diversion channel would be completed to mitigate transportation connectivity impacts. Interstate 29 would be raised in the staging area to prevent inundation during Project operation. Small portions of Cass County Highways 81 and 18 would be raised to maintain access inside the OHB Levee. All other roads in the staging area would be allowed to flood under Project operation. Other roadway changes would be implemented per the Transportation Plan (Appendix D).

Operation of the Project and upstream inundation may cause some damage to public lands, including township and county roads. For these potential impacts, the Diversion Authority proposes a post-operation public lands repair and clean-up plan, which is described in detail in the Land Use Plans and Regulations section (Section 3.8.3) as well as in Appendix F. This plan would allow local government entities (townships, water boards, etc.) to contract for the repair and clean-up work on the public lands, and then submit for reimbursement to the Diversion Authority.

# 3.7.3.2 Railroads

Improvements and/or modifications to the rail lines were not evaluated in the Plan B Transportation Plans. Any improvements and/or modifications to the railroads would need to be coordinated with BNSF and the Red River Valley & Western Railroad.

# 3.7.3.3 Drainage

The Dam/Southern Embankment severs existing drainage paths and the embankment itself will produce runoff. The general drainage mitigation strategy along the embankment include pool-side and dry-side ditches that will flow toward the Red River or Wolverton Creek in Minnesota and toward various low points in North Dakota. Ditch slope and cross-section configuration will be similar to those typically used by local water resource districts except that the size of the pool-side ditch may be larger than what is necessary for local drainage in order to provide material for the embankment. The longitudinal slope of ditches will generally be 0.05 percent, although slightly flatter and steeper slopes may be used to satisfy cut/fill needs. The bottom and side slopes of ditches will be conducive to future maintenance. In general, vegetation will suffice for erosion control, although riprap is expected to be installed at culverts, grade control structures, and other locations where erosion potential is increased.

Operation of the Project and the upstream inundation area may cause some damage to drainage ditches and parks, as well as the accumulation of debris (logs, straw, trash, etc.). For these potential impacts, the Diversion Authority proposes a post-operation public lands repair and clean-up plan, which is described in detail in the Land Use Plans and Regulations section (Section 3.8.3) as well as in Appendix F. This plan would allow local government entities (townships, water boards, etc.) to contract for the repair and clean-up work on the public lands, and then submit for reimbursement to the Diversion Authority.

#### 3.7.3.4 Water Treatment Facilities

As noted above in Section 3.7.2.1.5, there is a Cass County water treatment plant that would require removal under Plan B. The Diversion Authority, along with the City of Fargo, proposes to work with the Cass Rural Water Users District (CRWUD) to develop a regional water system solution that would provide water service to all CRWUD customers and maintain the financial position of the utility. The regional water system solution may require construction of a new CRWUD water treatment plant, or it may involve connecting the distribution systems, providing discounted wholesale water, or cost-share for future CRWUD infrastructure requirements. The cost estimate for the Project includes costs for this mitigation requirement.

# 3.8 LAND USE PLANS AND REGULATIONS

Plan B would affect a number of local government units (LGUs) including counties, townships, cities, and watershed management organizations. Some of the LGUs have planning and zoning authority within the project area. LGUs that do not have regulatory authority rely on other LGUs, such as the county, to regulate land uses and zoning. This section describes relevant information from county and city land use plans, regulations, and other flood damage reduction plans in the Project Area. Operation and/or construction activities that would affect the LGU would potentially require permits.

#### 3.8.1 Affected Environment

The USACE and Diversion Authority continue to coordinate with Cass County (ND), Clay County (MN), City of Fargo (ND), City of Moorhead (MN) and Cass County (ND) Joint Water Resources District. Many affected counties, townships, municipalities, and watershed management organizations remain the same for Plan B. The 2016 Final EIS describes the potentially affected LGUs and their respective land use authorities and plans.

## 3.8.2 Environmental Consequences

Please refer to the 2016 Final EIS section 3.14 regarding current plans and zoning ordinances for each of the LGUs in the Project Area that could be affected by flooding and/or Plan B. An evaluation of current and future plans for growth and regulations in place to manage flood risk through land use and floodplain ordinances were included in the evaluation as well as potential challenges to the plans and zoning ordinances.

#### 3.8.2.1 Plan B

Plan B would affect a number of LGUs within the Project Area. Local Government Units in the area of the Plan B Dam/Southern Embankment and inundation area would have different Project features, as well as different degrees of inundation and/or flood protection, than was described in the 2016 Final EIS.

The DNR contacted via email counties and watershed/resource organizations in the Project Area to collect information about how Plan B would interact with land use plans and regulations. The entities contacted included Cass County, Clay County, Wilkin County, Richland County, Cass County Joint Water Resource District, and Buffalo Red River Watershed District. The cities of Fargo and Moorhead were also contacted due to their central involvement in the Project. Pleasant Township was also contacted due to a potential land use regulation conflict that was identified as part of the 2016 Final EIS. Below is summary of the questions DNR posed to the LGUs and their responses.

This section has been updated to reflect information contained within LGU comments on the Draft SEIS addressing plan compatibility and rules.

# Questions sent to LGUs potentially impacted by Plan B

- 1. With what, if any, land use regulations would the Project need to comply? Please list the specific ordinances and supply any supporting references (e.g., CUP, grading permit, etc.)
- 2. What criteria would you consider when making a permitting decision on the above authority?
- 3. Do you have any concerns about the Project's compatibility with your comprehensive plan and related land use ordinances (floodplain, shoreland)?
- 4. What additional information might you need to inform your permitting decisions?

# Response: Cass County

The County has authority over the subdivision of land and access permitting along county roads. All other zoning and permitting authority is governed by individual townships within Cass County. Zoning and flood plain ordinances are considered when permitting, with each project proposal.

Development within the special flood hazard area must comply with the Flood Damage Prevention Ordinance 1998-2.

Update based on Draft SEIS comment: None

Response: Cass County Joint Water Resource District

Responses apply to following Water Resource Districts (WRD) in Cass County, ND:

- Cass County Joint WRD
- Southeast Cass WRD
- Maple River WRD
- North Cass WRD
- Rush River WRD
- 1. The Water Resource Districts ("WRDs") have jurisdiction over surface drainage to the extent a project seeks to drain a watershed area of 80 acres, under N.D. Cent. Code § 61-32-03. To the extent the project will result in surface drainage of any watershed or combination of watersheds of 80 acres or more, the project sponsors will have to apply for a surface drainage application under Section 61-32-03.

With regard to dam/dike permits, the State Engineer's Office ("OSE") reviews and approves those applications under N.D. Cent. Code § 61-16.1-38. OSE forwards all dam and dike applications to the WRDs for review and comment, but the WRDs do not have authority to approve or deny dam or dike applications. The WRDs support the project and the vital flood protection the project will provide; in the event the project requires additional permitting from OSE, the WRDs will submit comments to OSE in support of the project.

- With regard to any drainage permitting, Section 61-32-03 and Chapter 89-02-01 of the North Dakota Administrative Code would require the WRDs to analyze and determine what, if any, flowage easements the project sponsors would have to obtain as a condition to any approval of any surface drainage permits.
- 3. The WRDs do not have any concerns and, in fact, the project would provide crucial flood protection to a substantial amount of property within the WRDs' jurisdictional boundaries
- 4. The WRDs have access to project design information and other data the WRDs would access in the event the project sponsors submit any permit applications to the WRDs.

Update based on Draft SEIS comment: None

# Response: City of Fargo

The City's land use regulations are codified within the Land Development Code (LDC), which
is Chapter 20 of the Fargo Municipal Code. Permanent flood protection is a use permitted by
right in all zoning districts. Earthwork activities adjacent to rivers are reviewed against the
City's Watercourse Setback Ordinance (Section 20-0508 of the LDC), however permanent
flood protection projects are exempt from this ordinance.

Applicable structures associated with the project would be reviewed and permitted in accordance with the International Building Code (2015 IBC). (https://library.municode.com/nd/fargo/codes/code\_of\_ordinances?nodeId=CH21INBUCO).

Additionally, development within the Special Flood Hazard Area must comply with City of Fargo Flood Plain Management ordinance, which is Article 21-06 of the Fargo Municipal Code.

# (https://library.municode.com/nd/fargo/codes/code\_of\_ordinances?nodeId=CH21INBUCO\_ART21-06FLPLMA)

2. The land use associated with the project is permitted by right, therefore no land use permits would be required.

Building permits for structures would be reviewed for conformance with the applicable requirements of the 2015 IBC.

(https://library.municode.com/nd/fargo/codes/code\_of\_ordinances?nodeId=CH21INBUCO

Permits for development within the Special Flood Hazard Area would be reviewed for conformance with the applicable requirements of the City's Flood Plain Management ordinance.

(https://library.municode.com/nd/fargo/codes/code\_of\_ordinances?nodeId=CH21INBUCO\_ART21-06FLPLMA)

- 3. The City of Fargo has no concerns about the project's compatibility with the comprehensive plan or related ordinances. The project is consistent with the City's Comprehensive plan, land use ordinances and is consistent with existing flood protection infrastructure. Establishing permanent flood protection for the City is the top ranked priority of the City's Go2030 Comprehensive Plan (<a href="http://download.cityoffargo.com/0/go2030\_comprehensive\_plan final.pdf">http://download.cityoffargo.com/0/go2030\_comprehensive\_plan final.pdf</a>) Additionally, permanent flood protection projects are permitted by right in all zoning districts and are exempt from the City's Watercourse Setback ordinance (See §20-0508.C.7 of the LDC).
- 4. The land use associated with the project is permitted by right, therefore no land use permits would be required.

Any work requiring permitting in accordance with the 2015 IBC or City's Flood Plain Management ordinance will need to be submitted for review. A permit application would need to be submitted with all plans, specifications, and supporting documentation. Plans will be reviewed and approved prior to any work involved and permits written as required. (<a href="http://fargond.gov/city-government/departments/inspections/commercial-building-permits-fees/required-plans-documents">http://fargond.gov/city-government/departments/inspections/commercial-building-permits-fees/required-plans-documents</a>)

Update based on Draft SEIS comment: None

### Response: City of Moorhead

- The City of Moorhead's regulatory authority is floodplain and stormwater permitting for levees that will be incorporated into the diversion project and which are within Moorhead city limits. This includes any flood mitigation infrastructure, including but not limited to levees, constructed within City limits as required to facilitate a 100-year flood stage of 37 feet.
- 2. The floodplain permitting process for levees constructed within City limits will be regulated by the City Code (Flood Fringe (FF) and Floodway (FW) standards). As required by the City

Code, conditional use permits (CUP) will be used, if required. http://www.sterlingcodifiers.com/codebook/index.php?book\_id=530&chapter\_id=31121

- The project is compatible with the City's long-term flood mitigation goals outlined within the 2009 City of Moorhead Comprehensive Plan Addendum. <a href="http://www.ci.moorhead.mn.us/home/showdocument?id=134">http://www.ci.moorhead.mn.us/home/showdocument?id=134</a> (See Strategic Initiative #3 starting on page 94)
- Permitting will be consistent with Floodplain Ordinance standards and the related Floodplain Development Permit Application. <a href="http://www.ci.moorhead.mn.us/departments/engineering/floodplain-information/floodplain-permits">http://www.ci.moorhead.mn.us/departments/engineering/floodplain-information/floodplain-permits</a>

Update based on Draft SEIS comment: None

Response: Pleasant Township

No Reply

Update based on Draft SEIS comment: None

## Response: Buffalo Red River Watershed District

- 1. Districts, govern all that we do. We are required by law to have a "Watershed Management Plan", to provide "a narrative description of existing water and water-related problems with the watershed district, possible solutions to the problems, and the general objectives of the watershed district. The watershed management plan must also conform closely with watershed management plan guidelines as adopted and amended from time to time by the Board of Water and Soil Resources." Our last plan was adopted on June 23, 2010, and is available for review on our website at www.brrw.org, under "Resources". We are just starting the process to replace this plan for the new One Watershed, One Plan (1W1P), which is scheduled to be completed by the end of December, 2019. We also adhere to the goals and principles of the Mediation Agreement, adopted on December 9, 1998 copy again attached. Since May 21, 1979, the Buffalo-Red River Watershed District (BRRWD) has had Rules regarding certain activities that can effect water. See attached. The BRRWD is in the process of adopting new Rules also see attached, with plans to have the new Rules adopted by September 1, 2018. These Rules require permit applications for particular works, including tie back levees, etc., associated with the F-M Diversion.
- 2. Probably the biggest thing we look at when evaluating permit requests, are the project's potential impacts to others. To a point, if we identify that a particular request has the potential to directly impact a neighboring landowner, we send that party a "notification" form, alerting them of the proposed project, and asking for their input in that regard. We also heavily rely on the expertise of our consulting Engineer, Erik S. Jones, Houston Engineering, Inc. (HEI) to research all applications, determine if projects are sound, have the proper design, review of impacts to neighboring properties, etc.

- 3. Probably our biggest concern is that people/project developers have to understand that water projects in general can and are "controversial" and take considerable time to materialize/develop. All ideas/concepts have to be thoroughly reviewed/vetted with all affected parties, including landowners. Project design/designers have to be flexible to incorporate other's concerns/ideas. By working together, most of the time, you end up with a "better" project in the end. A project that gets shoved down someone's throat just "because" in my opinion never works.
- 4. The BRRWD in my opinion will not be issuing any permits until all of the above referenced concerns/rules/planning goals have been met. To date, we've never been told the impacts, etc., of any tie-back levees, etc. All their planning to date, shows a "red box" where the water will be stored, and we know that water won't stay in that "box" because of elevations. Inlet channels in the storage area, culvert sizes, locations, will all have to be designed/reviewed. Impacts to others from a levee breach situation has to be considered for all neighboring properties. Seems to me, they still have a lot of work to do before they should expect to get any permits.

#### Update based on Draft SEIS comment:

The Buffalo-Red River Watershed District provided a comment letter in response to the Draft SEIS that questions whether Plan B would be compatible with the Buffalo-Red River Watershed District, Revised Watershed Management Plan (RWMP) dated 06/23/2010. The letter identified four areas of the plan that they believe maybe in conflict with Plan B. These areas include:

- Projects taking a balanced approach to managing resources, resolving issues and implementing solutions.
- Plan B may not include proper floodplain management. Although the letter does not expand
  on this topic, presumably they are referring to the proposed protection of development
  within the existing 100-year floodplain at the expense of land not currently flooded and
  protecting sparsely developed land within the 100-year floodplain.
- River bank failure and erosion from project operations could impede goals and policies for water quality.
- Lack of details about potential wetland impacts create uncertainty about how the project would interact with the plan for wetlands within the district.
- The need for the Diversion Authority to do a better job working with landowners on the Minnesota side of the Red River.

# Response: Richland County

No Reply

Update based on Draft SEIS comment: None

Response: Wilkin County

I believe that all your questions can be answered by reviewing the Wilkin County Zoning/Land Use Ordinances located on the Wilkin county website.

# https://www.co.wilkin.mn.us/index.asp?SEC=F63335D0-DC64-4B80-8C15-5983BC6D1718&DE=EFE3B1EF-6832-48D2-8249-B0AE33EFEC13&Type=B\_BASIC\_

## Update based on Draft SEIS comment:

Wilkin County provided a comment letter in response to the Draft SEIS that addressed both the County's land use ordinance and the 2008 Local Water Management Plan. These comments are summarized below:

Section 20.04 of the Wilkin County Land Use Ordinance prohibits large surface water impoundments over 640 acres in size. The only remedy identified by Wilkin County for persons desiring to construct such an impoundment is to apply for an ordinance amendment. The comment letter identifies fifteen informational items that must be submitted with an application for ordinance amendment. Although not directly stated in the letter, it is implied that Plan B would meet the ordinance's definition of the large surface water impoundment and need an ordinance amendment in order to implement the project. Project operation during 100-year flood event is estimated to inundate 3,599 acres within Wilkin County, 409 of these acres would be on land that does not currently flood during a 100-year flood event. The remaining 3,190 acres would likely experience increased depth and duration of inundation during a 100-year flood event.

The 2008 Wilkin County Local Water Management Plan emphasizes consistency and integration with other governmental unit plans, goals and objectives. The Wilkin County comment letter criticizes Clay County and Buffalo-Red Watershed District for failing to identify the need for the large surface water impoundment as part of 2008 update to this plan. The comment letter also asserts that Plan B would result in loss of agricultural lands and is therefore inconsistent with Object (d) of Goal 1, which states, "Control large land uses such as water impoundments to minimize the loss of agricultural lands." The project has the potential to affect agricultural practices within any area inundated. These effects include late planting, crop failure, and loss of crop productivity. It is uncertain if these effects would sufficient to result in a loss of agricultural land.

# New Response from City of Horace

The City of Horace provided a comment letter in response to the Draft SEIS that addresses the City's plan to improve economic development and land use diversity. According to the comment letter, the City of Horace has been making efforts to increase commercial and industrial development along County Road 14 (100<sup>th</sup> Avenue), which was identified as part of the Metropolitan Council of Government (MetroCOG) Southwest Transportation Study. Portions of this transportation corridor would be located very close, but downstream, of the southern proposed Southern Embankment high hazard dam.

Although not required, any dam safety permit for a high hazard dam would contain recommendations for limiting development within those areas of a dam breach analysis that show greater than 7 feet/sec inundation. Implementation of this recommendation would likely limit commercial and industrial development along this portion of the County Road 14 (100<sup>th</sup> Avenue).

## New Response from Diversion Authority

Although the Diversion Authority itself has no land use regulation or water management plans, the comment letter provided in response to the Draft SEIS addresses land use and plan compatibility of

jurisdictions potentially impacted by the Project. The comment letter makes four assertions about how Plan B is in compliance with local water and related land use management plans:

- Plan B significantly reduces compliance issues compared to the previous project that was denied by DNR.
- North Dakota law would allow the North Dakota State Water Commission to override any local zoning requirements as part of the commission's authority to regulate or undertake flood control projects.
- Any remaining compliance issues can be addressed.
- Any further material changes to Plan B would result in unintended compliance, environmental and safety concerns.

The Diversion Authority asserts that Plan B should not be interpreted as conflicting with regulations and plans of Holy Cross Township, Buffalo-Red River Watershed District and Wilkin County. These assertions do not comport well with comment letters received from Wilkin County and the Buffalo-Red River Watershed District. A portion of the rationale provided by the Diversion Authority asserts that federal and state laws have supremacy over local laws and plans that are inconsistent with the overarching needs of state law, public safety and welfare.

DNR contacted North Dakota State Water Commission (NDSWC) in an attempt to verify whether the Commission a) had this [supremacy] authority; and, if yes, b) would choose to act on that authority with the proposed Project. The NDSWC provided a response that did not directly respond to these two questions; therefore, the Diversion Authority's assertions remain in question. This outstanding question will come into play during the DNR's consideration of the dam safety/work in public waters permit, where, without a solid determination of this authority, DNR must assume that they will not act with this authority.

## 3.8.2.2 No Action Alternative (with Emergency Measures)

Land use plans and zoning ordinances would continue to be in place in the Project Area. These plans and regulations would be revised over time to reflect growth trends and future needs of each community, including regulation of floodplain development. Watershed management organizations would continue planning and implementing projects. Plans for emergency measures would be revised, as needed, over time and implemented during periods of flooding in the Project Area.

#### 3.8.3 Proposed Mitigation and Monitoring Measures

Along with any mitigation required by permitting, the Diversion Authority has prepared a Property Rights Acquisition and Mitigation Plan (PRAM, Appendix F). The PRAM includes a section on compensation for damages through an operations and maintenance (O&M) funding program. The program will be funded using sales tax revenues and/or a maintenance district.

## 3.8.3.1 Funding

The Diversion Authority ensures that all of the mitigation costs outlined in the Mitigation Plan would be eligible for funding through the Operation and Maintenance (O&M) Funding Program. The O&M Funding Program would also provide a mechanism for funding unforeseen mitigation needs that may arise due to Project operation.

Operation and Maintenance, including transportation elements of Plan B, would utilize three main sources of finance. This would include excess sales and use taxes. Any excess revenues of the County Sales Tax, the City Flood Control Tax, the City Infrastructure Tax or any Additional Sales and Use Tax remaining after payment of debt obligations issued for the capital costs of the Project, may be used by operations and maintenance.

Another source of revenue is a maintenance district created in FM Flood Risk Management District No. 1. The CCJWRD can levy special assessments within the district for maintenance costs (the "Maintenance Levy"). North Dakota law bases property assessment for a Maintenance Levy upon the value of the property deemed benefiting from the project. Additional detail is located in Appendix F.

The third source of revenue would be a Storm Water Maintenance Fee levied and collected monthly by the City of Moorhead, Minnesota. The City of Moorhead has agreed to levy, collect, and remit a portion of its storm water maintenance fee for the O&M of the Project.

## 3.8.3.2 Debris Clean-Up of Public Property

The Diversion Authority recognizes that public lands, such as township and county roads, drainage ditches, cemeteries, parks, etc., may experience damages and debris accumulation associated with the operation of by Plan B. As such, the Diversion Authority developed a post-operation debris clean-up plan (the Plan, part of Appendix F). The Plan is specific to clean-up of debris in the upstream mitigation area. The plan would allow LGUs to contract for the repair and clean-up work on the public lands, and submit for reimbursement to the Diversion Authority. As noted in Appendix F:

- The Plan will pattern the approach that the Federal Emergency Management Agency (FEMA) uses for post-disaster damage assessment and reimbursements.
- The Diversion Authority will declare the Project operated.
- The Diversion Authority will define the boundary of the upstream mitigation area based on the actual flood event.
- The Diversion Authority will notify public entities of eligible areas and request that the public entity identify any damage that may have been caused by the Project operation, including debris removal.
- The Diversion Authority will send a representative to meet with the public entities to verify damage on a site by site basis.
- The public entities shall solicit quotes (in conformance with procurement, legal, and regulatory requirements) for the repairs or clean-up work at each site, and submit the quotes for each site to the Diversion Authority for review.
- The Diversion Authority shall review the quotes for reasonableness, and either approve, request additional details, or deny the quote.
- The Diversion Authority will confirm the work was completed in accordance with the quote, and then reimburse the public entity.
- The Diversion Authority will also consider reimbursement of emergency repairs that may be needed in advance of following this process.

#### 3.8.3.3 Potential Permits Needed

Construction and operation of Plan B would affect multiple LGUs. Project construction may require permits and LGU approval including conditional use permits (CUPs). Additionally, the impact of the Project on the existing floodplain may require LGU review of current floodplain ordinances and maps. Zoning amendments may be considered by the LGUs prior to Project operation and impacts may be monitored and quantified.

Based on the information received during the scoping comment period and contained in the 2016 Final EIS, it appears that Plan B may have direct conflict with Pleasant Township's floodplain ordinance, which is more restrictive than the state standard. If Plan B conflicts with the Township's ordinance, a permit or variance would be required. Compared to the previously-proposed Project, Plan B might be in greater compliance with Wilkin County's surface water impoundment policy, which limits impoundments to 640 acres (Plan B would potentially add 409 acres of new inundation in Wilkin County). The Buffalo-Red River Watershed District also appears to require approval before construction.

Table 3-7 provides a summary of permits and possible approvals that may be needed for Project construction and operation. These permits and approvals have the potential to include mitigation by requiring avoidance or minimization. Prior to Project implementation, the non-Federal sponsors are required to comply with all applicable federal and state laws and regulations (USACE 2011b). The USACE has indicated applicable regulations would be followed as required by federal law, and that they would continue to work with state and LGUs during Project implementation.

Table 3-7 Local Government Permitting and Approvals That May Be Needed for Project Construction or Operation

|                                       | Project Construction Footprint  - North Dakota                                |  |
|---------------------------------------|---|--|
| Permitting Authority Potential Permit |   | Notes  |
|                                       | North Dakota  |  |
| Cass County, North Dakota             | Zoning amendment (potential)  | A zoning amendment may be required due to possible changes to existing floodplain.           |
| Harwood Township, North               | Building permit   | -  |
| Dakota                                | Floodplain permit   | -  |
| Mapleton Township, North<br>Dakota    | Conditional Use permit and Site<br>Approval                                   | Conditional Use Permit (CUP) may be needed due to severed roads during Project construction. |
| Pleasant Township, North<br>Dakota    | Conditional Use permit and Site Approval                                      | CUP may be needed due to severed roads during Project construction.                          |
| Warren Township, North<br>Dakota      | Site Approval for General<br>Ground Excavation with<br>Conditional Use Permit | CUP may be needed due to severed roads during Project construction.                          |
| City of Argusville, North Dakota      | Conditional Use permit and Site Approval                                      | -  |

|   | Project Construction Footprint  - North Dakota   |   |  |  |  |  |  |
|---|--|---|--|--|--|--|--|
| Permitting Authority  | Potential Permits  | Notes   |  |  |  |  |  |
| City of Horace, North Dakota  | Conditional Use permit and Site<br>Approval  | CUP may be needed due to severed roads during Project construction. |  |  |  |  |  |
| City of Fargo, North Dakota   | Floodplain Permit  | -   |  |  |  |  |  |
|   | Stormwater Permit  | -   |  |  |  |  |  |
| City of West Fargo, North<br>Dakota   | Conditional Use permit   | CUP may be needed due to severed roads during Project construction. |  |  |  |  |  |
| Cass County Joint Water<br>Resource District, North Dakota  | Subsurface Drain/Application to Drain  | -   |  |  |  |  |  |
|   | Application to Drain   | -   |  |  |  |  |  |
| Proj  | ect Construction Footprint – Minne   | esota   |  |  |  |  |  |
| Clay County, Minnesota  | Floodplain permit  | -   |  |  |  |  |  |
| City of Moorhead, Minnesota   | Floodplain Permit  | -   |  |  |  |  |  |
|   | Stormwater Permit  | -   |  |  |  |  |  |
| Buffalo-Red River Watershed   | Construction/Floodplain  | Permit may be needed per  |  |  |  |  |  |
| District, Minnesota   | Approval   | Rules<br>Section 8  |  |  |  |  |  |
| Two Rivers Water Resource   | Two Rivers Water Resource  | Drayton Dam mitigation project                                      |  |  |  |  |  |
| District, Minnesota   | District Application   |   |  |  |  |  |  |
| Projec  | ct Staging Area and FEMA Revision  | Reach   |  |  |  |  |  |
| Permitting Authority  | Permit Needed  | Conditions, if applicable & Comments                                |  |  |  |  |  |
|   | North Dakota   |   |  |  |  |  |  |
| the applicability. At this time, son  | ing on impacts observed during Prone<br>ne local governments are unsure wh<br>mpact of Project operation is uncert | nether or not certain permits                                       |  |  |  |  |  |
| Minnesota   |  |   |  |  |  |  |  |
| Buffalo-Red River Watershed   | Construction/Floodplain  | -   |  |  |  |  |  |
| District  | Approval   |   |  |  |  |  |  |
| Permits may be required dependent   | ing on impacts observed during Pro   | ject operation and depending on                                     |  |  |  |  |  |
| the applicability. At this time, some local governments are unsure whether or not certain permits |  |   |  |  |  |  |  |
| would be required as the actual impact of Project operation is uncertain.                         |  |   |  |  |  |  |  |

Source: Wenck, 2014/2015

#### 3.9 MINNESOTA DAM SAFETY AND PUBLIC WATERS REGULATIONS AND PERMITTING

This section summarizes the regulatory framework for dam safety and the dam safety permit and work in public waters under Minnesota Statutes and Rules and the regulatory implications to Plan B, as applicable. The DNR received a permit application for Plan B on March 16, 2018. Minnesota Rules, part 4410.3100, subpart 2a, does allow for concurrent review of draft permits prior to completion of environmental review.

Although the 2018 permit application review and environmental review for Plan B are occurring concurrently, they are separate programs and processes. In general, environmental review gathers and

analyzes environmental and socioeconomic information on a proposed project and summarizes potential impacts and proposed mitigations in an EIS. The information in the EIS should be complete and relevant enough to inform permit decisions; both by DNR and any other permitting authorities. Decisions to approve or deny a permit application are not made in an EIS. A decision to approve a project (i.e., grant a permit) cannot occur until after the EIS is deemed adequate (by way of publishing an Adequacy Decision document).

#### 3.9.1 DNR Dam Safety and Work in Public Waters Permitting Process and Permit Decision Criteria

The proposed Class I dam on the Red River is proposed upstream of the F-M urban area and would require a Minnesota Dam Safety and Work in Public Waters permit. The Eastern Tieback alignment would run near the border of Cass and Wilkin County, Minnesota, crossing Wolverton Creek, and tying into high ground at the maximum pool elevation (923.5 feet). The Wolverton Creek crossing is proposed to include a non-gated culvert structure and would also require a Minnesota Work in Public Waters permit.

For Plan B, the work in public waters permit, including permit requirements and provisions; would likely be captured under a permit combined with the dam safety permit requirements and provisions; herein referred to as the DNR combined permit or the 2018 permit application, when applicable. Denial or issuance of the DNR combined permit would extend to both. Minnesota Rules, part 6115.0240 identifies application requirements for work in public waters.

### **3.9.1.1** Dam Safety

The specific rules governing the Minnesota Dam Safety Program (the Program) are defined in Minnesota Rules, parts 6115.0300 through 6115.0520. Minnesota Rules, part 6115.0410 details the documents necessary for the dam safety permit application process. The permitting process requires the submittal of a permit application including a preliminary report. Following acceptance and agreement by the DNR of the preliminary report, a final design report along with plans and specifications must be submitted for approval (see Minnesota Rules, part 6115.0410 for more details on required submittal documents). The DNR has posted on its website many of the documents submitted with the permit application (see <a href="https://www.dnr.state.mn.us/input/environmentalreview/fm">https://www.dnr.state.mn.us/input/environmentalreview/fm</a> flood risk/index.html).

State rules require that a professional engineer registered in the state of Minnesota (or engineers who are employees of the U.S. per Minnesota Statute 3.26.13) who is proficient in dam engineering, prepare the engineering documents, plans, and specifications; inspect the construction; and establish operation and maintenance procedures for the structure(s). Application materials provided by the Diversion Authority would be required to meet this requirement.

## 3.9.1.2 Public Waters

The specific rules governing work in Minnesota public waters are defined in Minnesota Rules, parts 6115.0150 through 6115.0280. Minnesota Rules, part 6115.0240 details the information required for the public waters permit application. The permitting process requires the submittal of a complete permit application.

In evaluating work in public waters permit applications, it is the permit reviewer's job to ensure that all appropriate rules and statutes are considered. The application and proposed project must be consistent with Minnesota Statute 103G, 103F, and Rules 6115. Minnesota Rule 6115.0240, 6115.0410, and Statute 103G specifically outlines information requirements for each application.

Specifically, Minnesota Rules 6115.0220, subpart. 5, requires that proposed projects must be consistent with applicable floodplain management standards and ordinances. Minnesota Statute, section 103F.105 states that the policy of [the State of Minnesota] is to reduce flood damages through floodplain management, stressing nonstructural measures such as floodplain zoning and floodproofing, flood warning practices, and other indemnification programs that reduce public liability and expense for flood damages.

Further, a landowner is entitled to have the water or lack of water preserved in its natural state and at its accustomed level, or absence. If a project would change the water level on the land during project operation, the owner of the project is required to acquire property interests for all properties up to the water surface elevation at the maximum capacity of the dam. Minnesota Rules 6115.0240, subpart 2a, says, "a governmental agency, public utility, or corporation authorized by law to conduct the project may apply if the property rights acquired or to be acquired are fully described in the application."

Minnesota Rules 6115.0250, Subpart 1a, states that the commissioner may not issue a permit that causes pollution, impairment, or destruction of the air, water, land, or other natural resources so long as there is a feasible and prudent alternative consistent with the reasonable requirements of the public health, safety, and welfare. If the commissioner determines that a major change in public waters is justified and can be authorized under public water rules, the permit must include provisions to compensate for the detrimental aspects of the change.

Minnesota Rules 6115.0250, subpart 2, requires coordination with other agencies. It states, "Nothing in these standards is intended to supersede or rescind the laws, rules, regulations, standards, and criteria of other federal, state, regional, or local governmental subdivisions with the authority to regulate work in the beds or on the shorelands of public waters. The issuance of a permit shall not confer upon an applicant the approval of any other unit of government for the proposed project. The department shall coordinate the review with other units of government having jurisdiction in such matters."

## 3.9.1.3 Permit Approval or Denial

The approval or denial of a permit is based on the potential hazards to health, safety, and welfare of the public and the environment including probable future development of the area downstream or upstream of the dam. For a Class I dam, the DNR must determine the proposal is adequate and shows a "lack of other suitable feasible and practical alternative sites, and economic hardship which would have major adverse effect on population and socioeconomic base of the area affected" (Minnesota Rules, part 6115.0410 subpart 8).

A public-waters-work permit may be issued only "if the project will involve a minimum encroachment, change, or damage to the environment, particularly the ecology of the waterway." And "If a major change in the resource is justified, public-waters-work permits must

include provisions to compensate for the detrimental aspects of the change." (MN Statute 103G.245)

The proposal must adequately identify the need in terms of quantifiable benefits; the structural integrity of the dam and associated features under all conditions of construction and operation; discharge and storage capacity of handling the design flood; and compliance with prudent, current environmental practice throughout its existence. Minnesota Rules lists some of the general criteria that must be met for a work in public waters permit to be granted; however, it should be noted that other rules, statutes, or requirements may apply.

Other considerations for permit approval or denial include Minnesota Statutes 116D.04 subdivision 6 and Minnesota Statutes 103G.245 and 103G.315. Minnesota Statutes 116D.04 subdivision 6 reads that a permit cannot be granted where the "...action or permit has caused or is likely to cause pollution, impairment, or destruction of the air, water, land or other natural resources located within the state, so long as there is a feasible and prudent alternative consistent with the reasonable requirements of the public health, safety, and welfare and the state's paramount concern for the protection of its air, water, land and other natural resources from pollution, impairment, or destruction. Economic considerations alone shall not justify such conduct."

Minnesota Statute 103G.315 states "if the commissioner concludes that the plans of the applicant are reasonable, practical, and will adequately protect public safety and promote the public welfare, the commissioner shall grant the permit".

If a project is permitted, dam safety and work in public water work permits may have provisions, or conditions of the permit, required by the applicant to follow and monitor. Example conditions of the permit may include construction and operational restrictions, inspection schedules, construction and operational reports, operation and maintenance plans, as well as required mitigation including adaptive management.

#### 3.9.2 Affected Environment

Minnesota public water and dam safety permits pertain to waterbodies in Minnesota including the Red River and Wolverton Creek. The dam safety permit also permits the earthen embankment associated with the dam.

#### 3.9.3 Environmental Consequences

Plan B must be designed to provide the appropriate measures and factors of safety to meet the requirements of the DNR dam safety and public water rules. Failure of the embankments, control structures or its components due to inadequate design, improper operation, inadequate maintenance, or unusually larger flood events that exceed the design capacity could allow flood water into the protected area, north of the dam. The effects of failure could be catastrophic, causing loss of life and significant property damages, depending on the magnitude and timing of the flood increases. The public works permit ensures reasonable use of public waters with minimization and mitigation of both direct and indirect impacts to water recreation, navigation, and wildlife. The DNR combined permit application review and decision process helps provide assurances and safeguards from these types of impacts from occurring.

## **Dam Breach Analysis**

## **Summary**

The USACE completed a first-level dam breach analysis for the Diversion Authority's 2018 permit application. The dam breach analysis provides an idea of what risk could occur as a result of structure (e.g., levee, dam) failure under both the No Action Alternative (with Emergency Measures) and Plan B conditions. The analysis models hypothetical breaches of the Dam/Southern Embankment during flooding conditions to find out how high and far the water would rise downstream of the dam. The analysis contains maps that show the affected area and current and future projected populations that may be impacted by a dam breach which would be used in the development of an emergency action plan and for consideration in future land use development planning. A second-level, formal dam breach analysis would be conducted by the USACE at a later time as part of the Emergency Action Plan development. The hydraulic models and breach parameters employed for the formal USCAE dam breach analysis will be the same or very similar to those reported in this fist-level analysis.

## Analysis Criteria

One set of criteria for evaluating the danger to loss of life from a potential dam breach of this project are the depth of flow (D) and velocity of flow (V) from a dam breach. A rule of thumb sometimes used is that lives are at risk if the depth of flow times the velocity of flow is greater than 7 ft²/second. Deep, slow moving water (3.5 feet of water moving at 2 feet per second) would have a similar risk as shallower, faster moving water (2 feet of water moving at 3.5 feet per second). In general, a D\*V value less than 7 ft²/sec is considered "wet, but safe", meaning that structures and land would get wet and people would likely survive being subjected to the flood to safety. Areas with a D\*V greater than 7 ft²/sec are at an elevated risk, meaning that people would have a very difficult time evacuating or walking. Other factors used to assess the danger from a dam breach include the depth of water, available time to evacuate, and the area inundated.

## Analysis Setup and Boundaries

Both existing and proposed conditions were evaluated as part of the dam breach analysis. All levees and emergency measure installations surrounding the F-M urban area were assumed to be constructed. The extent of the model encompassed the population centers of Fargo, West Fargo, Horace, Oxbow, North Dakota; and Moorhead, Comstock and Oakport, Minnesota. Two events were assessed in the analysis: the 100-year flood event, and the 90,000 cubic-feet-per-second (cfs) peak inflow event, which is slightly smaller than the half-probable-maximum-flood (1/2 PMF) event, or roughly the 1,000-year flood.

#### **Breach Locations**

Five locations along the dam embankment were identified as locations where breaches should be evaluated (see Illustration 3-9, below). DNR Dam Safety and Floodplain experts approved these locations before the analysis was conducted.

- Location 1 is located at a low spot along Cass County Drain 27.
- Location 2 is considered a representative location for a majority of the dam, as it is located along relatively flat ground.
- Location 3 is located along the eastern edge of the Plan B embankment and was selected due to its proximity to Comstock, MN.
- Location 4 and 5: Additional breaches were simulated at the existing channel locations next to the Wild Rice River Structure (WRRS) and the Red River Structure (RRS).
- To assess whether a breach of the Fargo levee resulted in significantly different depths and velocities within the levee-protected area of Fargo, additional scenarios were evaluated in which the Fargo levee was breached. The Fargo levee breach location was selected based on the

hydraulic loading of the levee as well as the high density of residential structures located immediately downstream of the levee breach location.



## Illustration 9 Locations Evaluated in the Dam Breach Analysis. (Source: Appendix H)

#### **Analysis Results**

The sections below describe high level results of the dam breach analysis as they apply to the No Action Alternative (with Emergency Measures) and Plan B. The full dam breach analysis is included as Appendix

## 3.9.3.1 Plan B

In general, Plan B design, construction, and operation would be related to those proposed for the previous Project, including the construction of an embankment system and control structures.

Related to Minnesota permitting, critical Plan B components, locations and operation differences from the previously-proposed Project include the following:

- Dam/Southern Embankment alignment: Plan B contains a longer dam between the
  Diversion Inlet Control Structure (DIS) and the Red River Control Structure (RRS). In
  general, a longer dam implies greater potential risk. The shift in alignment also moves
  the dam closer to Fargo.
- Embankment in Minnesota: The Dam/Southern Embankment in Minnesota was realigned to follow a southeasterly direction from the RRS. With a realigned embankment, the City of Comstock, Minnesota, would be on the dry side of the dam and would not require a community ring levee.

- Wolverton Creek Crossing: The Eastern Tieback requires crossing Wolverton Creek using a non-gated culvert structure.
- Flows through Town: More flow through town means the project would store water less frequently and at a lower elevation. A maximum stage of 37.0 feet would be maintained at the Fargo gage until the upstream staging elevation would reach 921.0 feet, which is anticipated to occur with the 100-year flood.

Since the 2016 permit application, additional and updated studies have been received by DNR to satisfy the necessary requirements for the DNR combined permit, including a dam breach analysis (Appendix H). The draft Operating Plan is part of the Hydrology and Hydraulics attachment of the permit application (Appendix C). Some additional and updated studies would still be required. This includes development of a complete Operation, Maintenance, Repair, Replacement and Rehabilitation (OMRR&R) Plan Manual that would be completed once project designs are finalized.

The components evaluated to-date by the Diversion Authority and or the USACE includes the river control structures and some of the embankment system. The Plan B permit application received on March 16, 2018 included the following information:

- Project component maps, plans, and illustrations;
- Maps of project area features (e.g., historical properties, transportation, utilities, and survey locations)
- Subsurface conditions report, including geology and geotechnical information
- Hydrology and hydraulic modeling;
- Construction schedule
- Property acquisition plan
- Mitigation plan
- Preliminary Cost Estimate
- Operation Plan
- Plans and specifications for the diversion inlet control structure
- Draft plans and specifications for the Wild Rice River control structure

#### 3.9.3.1.1 Work in Public Waters Permit

Under the 100-year flood, Plan B removes approximately 56,882 acres of natural floodplain (i.e., the Benefited Area); about 47,247 acres of which (or 83%) from North Dakota and about 9,635 acres of which (or 17%) from Minnesota.

Along with evaluating potential environmental consequences due to the RRS and Wolverton Creek crossing, Minnesota Rules and Statutes require that the DNR consider how a proposed project may or may not be consistent with applicable federal, state and local water and land management plans and programs. To assist with this consideration, it is standard practice for the DNR to send Public Water Work permit applications to potentially-affected state and local governmental units for a 30-day review. This is typically conducted through an automated, web-based distribution using the Minnesota Permitting and Review System (MPARS) application. North Dakota entities typically would not have access to this Minnesota-based online application; therefore, potentially-affected RGUs in North Dakota received a special review request from the

DNR to access the MPARS application. A formal, 30-day permit application review was sent on June 5, 2018 and ended on July 6, 2018.

The DNR requested review from the following RGUs:

## Minnesota

- Buffalo-Red River Watershed District
- Board of Water and Soil Resources Detroit Lakes
- City of Comstock
- City of Moorhead
- City of Dilworth
- City of Wolverton
- Clay County
- Clay County Soil and Water Conservation District
- Clay County Army Corps of Engineers
- Kurtz Township
- MN Department of Natural Resources Fisheries Detroit Lakes
- MN Department of Natural Resources Wildlife Fergus Falls
- MN Department of Natural Resources Ecology Northwest Region
- MN Department of Natural Resources Nongame Northwest Region
- MN Department of Transportation Detroit Lakes
- MN Pollution Control Agency Northwest Region
- Moorhead Township
- Wilkin County
- Wilkin County Soil and Water Conservation District

#### North Dakota

- Cass County
- Cass County Joint Water Resources
- Cass County Soil and Water Conservation District
- City of Argusville
- City of Fargo
- City of Horace
- City of Oxbow
- City of West Fargo
- Harwood Township
- Mapleton Township
- North Dakota Department of Health Watershed Management
- North Dakota Department of Transportation Fargo
- North Dakota Game and Fish Department
- Pleasant Township
- Richland County Water Resource District
- Richland County Soil & Water Conservation District
- Warren Township

The DNR received six responses on the request for comment of the 2018 permit application. Brief summaries of those responses (related to permitability) are below:

# **Buffalo-Red River Watershed District (BRRWD)**

- Concerned that details about project design have not been completely formulated; making determining project impacts difficult.
- Concerned about the Eastern Tieback Embankment crossing Wolverton Creek and the impacts on the Wolverton Creek Restoration and Sediment Reduction Project.
- States that the Diversion Authority has not obtained required easements from affected landowners to warrant receiving a permit at this time.
- Concerned about a dam breach.

## Minnesota Department of Natural Resources Fisheries – Detroit Lakes

- Project continues to be a barrier to fish passage on Red River.
- Conflicts with several state and provincial management plans.
- Mitigation should include Drayton Dam, and should occur before or concurrent with construction of project.
- A final operation plan should be required prior to construction.
- Needs more detail for monitoring and adaptive management.

## Minnesota Department of Natural Resources Ecology – Northwest Region

- Wolverton Creek should be avoided. Box culverts currently undersized and misaligned, needs a low-flow culvert, needs better figures and tables, must comply with Minnesota Department of Transportation (MNDOT) bridge and culvert general permit standards.
- Red River structure consider a low-flow culvert, needs better figures and tables and velocity data for non-operation events.
- Needs justification for the "dry construction" technique on the Red River structure.
- Concerned about attracting additional development within the currently undeveloped lands in the benefitted area and the life, health, and safety issues for an additional population should the levee and structures fail.
- Mitigation needs further information on the following topics:
  - Non-forested wetland mitigation Using the diversion channel as mitigation for impacts to the Rush/Lower Rush may limit access by wildlife.
  - Forested Mitigation Rather than seeding tree species that already spread on their own, we recommend planting bare root tree seedlings to supplement wind-blown species and that are consistent with MN Native Plant Communities.
  - Aquatic Mitigation –Wolverton Creek Crossing and effects/indirect effects on culverts, newly constructed channels are counted as mitigation and need to be evaluated, geomorphology impacts need to be mitigated (not monitored), aquatic organism stranding in staging area is a concern.

Minnesota Department of Natural Resources Nongame- Northwest Region

- More details needed on structures and structure openings, associated rip-rap, baffles, and wing walls to determine potential hazards and blockage of migration to species such as turtles and amphibians along riparian corridors. Low flow channels would help alleviate these concerns.
- Flashy flows along the diversion channel will limit the use of the channel by wildlife, and also promote invasive species. With high flow events the vegetation will scour and be killed/removed and what will return will likely be cattail and reed canary, which would not be much of a benefit for wildlife.
- If the channel was created in such a way that braided features developed through time where there were deeper and shallower areas that hold water, it is possible that good quality habitat will be created. Additionally, if water were allowed through this area on a somewhat regular basis, then perhaps some riparian/oxbow habitats would be formed. Several complimentary things may be done to facilitate the use of constructed channels by wildlife species.

#### Richland County Water Resource District

- Believes the project runs counter to state, national and local flood control policies.
- Not enough detail has been provided regarding upstream community impacts.
- The Permit Applicant has failed to establish that there is a "lack of other suitable feasible site[s]" as required by Minn. R. 6115.0410, subpart 8A. (2015).
- The proposed Project does not preserve or rely on natural floodplain storage and is inconsistent with the underlying intent of E.O. 11988 and E.O. 13690.
- It is the policy of the State to reduce flood damage first through floodplain management and nonstructural measures such as floodplain zoning, flood proofing, and flood warnings.
- Violation of Regional Regulatory requirements: Section 5 of the BRRWD Rules
  provides: "Surface water shall not be artificially removed from the upper land to
  and across lower land without adequate provision being made on the lower
  land for its passage, nor shall the natural flow of surface water be obstructed so
  as to cause an overflow onto the property of others."
- Inconsistency with Federal, State and Local requirements.

## Wilkin County (Wilkin County and the Richland/Wilkin Joint Powers Authority (JPA))

- Plan B, like the previous submission is not the least impact solution.
- Plan B removes too much natural floodplain.
- No effort has been made by Diversion Authority to initiate permit reviews in the local and regional permitting authorities.
- The Permit Applicant has failed to establish that there is a "lack of other suitable feasible site[s]" as required by Minn. R. 6115.0410, subpart 8A. (2015).
- The proposed Project does not preserve or rely on natural floodplain storage and is inconsistent with the underlying intent of E.O. 11988 and E.O. 13690.
- It is the policy of the State to reduce flood damage first through floodplain management and nonstructural measures such as floodplain zoning, flood proofing, and flood warnings.
- Violation of Regional Regulatory requirements: Section 5 of the BRRWD Rules provides: "Surface water shall not be artificially removed from the upper land to and across lower land without adequate provision being made on the lower

- land for its passage, nor shall the natural flow of surface water be obstructed so as to cause an overflow onto the property of others."
- JPA is also concerned that inadequate information has been supplied regarding the Diversion Authority's plans respecting the Wolverton Creek area.

# 3.9.3.1.2 Dam Safety Permit Review and Environmental Review – Public Input

The most fundamental dam safety permit requirements focus on public safety. That is because the purpose of the Dam Safety Program is to safeguard against risk of failure and to ensure that dams are safe. It should be clarified that "risk" is the probability of failure times the consequences of failure.

Unlike environmental review, the dam safety permit application process does not typically include a public review component nor does it necessarily involve or include access to all decision makers. A public hearing on a permit application could occur, though the hearing is typically waived per Minnesota Statute, section 103G3.11, subdivision 4. For projects that require an environmental review, such as this one, the environmental review process offers an opportunity for the public and other interested parties to participate through public review and comment periods.

## 3.9.3.1.3 Dam Breach Analysis—Plan B

The dam breach analysis methodology, criteria and inputs are summarized above in SEIS Section 3.9.3. This subsection provides a high-level summary of the dam breach analysis results for Plan B. The full dam breach analysis, including maps, is included as Appendix H.

- The 90,000 cfs Event (with breach) would completely flood the area between Plan B
   Southern Embankment and the Fargo Levee. This event would overtop the Fargo
   Levee, leaving conditions in the Project Area in the same flood scenario as would be
   experienced with the No Action Alternative (with Emergency Measures).
- The 90,000 cfs Event (without breach) would benefit the F-M urban area.
- A breach at Location 1 during the 90,000 cfs Event would flood a portion of eastern Horace in a range of 0-2 feet.
- Because Location 2 is a typical section of the dam, the results of a failure of the dam
  at this location represent what might occur at most areas along the embankment. A
  breach at Location 2 showed a D\*V zone greater than 7 ft2/sec for about ¼ mile
  downstream of the embankment.
- The depth of water behind the dam at Location 3 during the 90,000 cfs Event (with breach) would range from 2-6 feet. A breach at this location is not likely to impact Comstock, which is approximately ½-mile east of the dam (Table 3-8, below).
- During a 90,000 cfs event, a breach at Location 3 would not cause the Fargo levees to be overtopped. All other breach locations would result in overtopping of the Fargo Levees during the 90,000 cfs flood event.
- The dam breach with the greatest flooding extent during the 90,000 cfs Event would be at the RRS. Under this scenario, flooding in the FM urban area would be approximately the same as the No Action Alternative (with Emergency Measures).
- During a 100-year dam breach (i.e., 34,700 cfs) at the RRS, the Fargo Levee would overtop, and the majority of the FM urban area would see flood depths of 0-6 feet and D\*V of less than 7ft²/sec. Under this scenario, flooding in the FM urban area

- would be worse than the No Action Alternative (with Emergency Measures). In other words, during a 100-year event, Fargo would end up in a worse situation if Plan B were built and breached than if the Fargo levees were to breach. However, the Fargo levees are more likely to breach than is Plan B, as designed.
- The dam/Southern Embankment, Eastern Tieback, and Western Tieback would be constructed of a clay, which has a very slow erosion rate. As such, a dam breach would likely occur very slowly over time (i.e., getting bigger and bigger over time), allowing an evacuation notice in the range of 10-100 hours, based on breach location (see Table 3-9, below).

Table 3-8 Summary of D\*V Values for Populated Areas near Dam Alignment during 90,000 cfs Event

| Populated Area   | Are D*V values greater than 7 ft <sup>2</sup> /s at any property within the populated area for any of the breaches simulated?  |
|------------------|--|
| Comstock, MN     | No   |
| Rustad, MN       | No   |
| St. Benedict, ND | While none of the breach scenarios resulted in D*V values greater than 7 ft²/s in St. Benedict, it is assumed that because most of the properties within St. Benedict are located within 0.25 miles of the embankment, D*V values would be greater than 7 ft²/s at these properties. |
| Wild Rice, ND    | No   |
| Horace, ND       | No   |

Table 3-9 Time Difference Between Dam Breach and Fargo Levee Overtopping for 90,000 cfs Event Under Proposed Conditions Dam

| Breach Location         | Time Difference Between Dam Breach and Fargo Levee |
|-------------------------|--|
|                         | Overtopping (hours)                                |
| Breach Location 1       | 71 hours   |
| Breach Location 2       | 100 hours  |
| Breach Location 3       | Levee not Overtopped                               |
| Breach Location at WRRS | 39 hours   |
| Breach Location at RRS  | 10 hours   |

# 3.9.3.1.4 Water Control Manual; Draft Operation Maintenance, Repair, Replacement and Rehabilitation (OMRR&R) Plan; and Operation Plan

An Operation Plan is being prepared by the USACE in order to provide a summary of water control management activities associated with the Project. The Operation Plan was not complete at the time of this SEIS publication. The Operation Plan will relate to the hydraulic and hydrologic aspects of Plan B, and will identify actions that will be included in the Water Control Manual for the project prior to completion of the project. The water control management activities may be revised as detailed design proceeds, or through the Adaptive Management Monitoring Plan (AMMP) that would be included for Plan B.

A summary of project operations was included within the Hydrology and Hydraulics Report (Appendix C) attachment of the 2018 permit application as well as summarized in SEIS section 2.1.1.14.

The Water Control Manual is required by USACE regulation ER 1110-2-240, "Water Control Management." As stated in the regulation:

"Water control plans include coordinated regulation schedules for project/system regulation and such additional provisions as may be required to collect, analyze and disseminate basic data, prepare detailed operating instructions, assure project safety and carry out regulation of projects in an appropriate manner."

The Water Control Manual is developed in accordance with DIVR 1110-2-240 "Preparation of Water Control Plans & Manuals" and ER 1110-2-8156 "Preparation of Water Control Manuals".

Operation and maintenance activities not directly related to the water control management activities will be included in an Operation, Maintenance, Repair, Replacement and Rehabilitation (OMRR&R) Manual, which would be considered complete at the end of construction of the entire project. The OMRR&R Manual is required by Corps regulation ER 1110-2-401, "Operation, Maintenance, Repair, Replacement and Rehabilitation Manual for Projects and Separable Elements Managed by Project Sponsors." A typical manual includes the following sections and appendices:

Section 1. General

Section 2. Authorization

Section 3. Location

Section 4. Pertinent Information

Section 5. Construction History

Section 6. Project Performance

Section 7. Project Cooperation Agreement

Section 8. Operation

Section 9. Emergency Operations

Section 10. Maintenance and Inspection

Section 11. Surveillance

Section 12. Repair, Replacement, and Rehabilitation

Section 13. Notification of Distress

Appendix A. As-Built Information

Appendix B. Project Cooperation Agreement

The USACE provides that a large, complex project such as proposed would also typically have interim manuals developed for each large feature of the overall project (such as for the DIS) as the feature is constructed and turned over to the non-federal sponsors for operation and maintenance purposes. These manuals would be prepared during construction of the feature, with the final interim manual completed after completion of construction. This is necessary since the manuals include as-built information such as construction history, as-built drawings and shop drawings.

## 3.9.3.2 No Action Alternative (with Emergency Measures)

Under the No Action Alternative (with Emergency Measures), the F-M urban area would rely on levees for flood projection. Flooding would continue in other parts of the Project Area. A Class I dam on the

Red River and Wild Rice River would not be constructed. Potential flood risk reduction from Plan B would not be realized.

Sandbagging, temporary levees and floodwall closures would continue along the Red River through the F-M urban area. Sandbagging and temporary levees, although providing some level of protection from flood waters, may increase the risk to human health and safety due to the increased likelihood of failure of emergency measures.

## 3.9.3.2.1 Levee Breach Analysis—No Action Alternative (with Emergency Measures)

The dam breach analysis methodology, criteria and inputs are summarized above in Draft SEIS Section 3.7.3. This subsection provides a high-level summary of the dam breach analysis results for the No Action Alternative (with Emergency Measures). The full dam breach analysis, including maps, is included as Appendix H.

- Under a 90,000 cfs Event, the Fargo Levees would overtop and the majority of Fargo would flood.
- Under a 100-year flood (34,700 cfs), the Fargo Levees would not overtop and the majority of the F-M urban area would be protected.
- Under a 90,000 cfs event (with levee breach) there would be dangerous depths and velocities approximately 200 feet downstream.
- Under a 100-year flood (34,700 cfs) with levee breach, the majority of downstream flooding would be 0-2 feet and located in Fargo.

## 3.9.4 Proposed Mitigation and Monitoring Measures

There are no specific dam-safety- or public-waters-related mitigation or monitoring measures proposed. Proposed mitigation and monitoring proposals and recommendations are detailed under each topic area within Chapters 3, 5, and 6; and Appendix F this Draft SEIS. The DNR combined permit may require — through permit conditions - additional mitigation above and beyond that which is proposed or may require plans already in place to address impacts that may occur.

As stated above, a permit application was received by the DNR on March 16, 2018. Information presented within this DSEIS and associated environmental review documents was included with that submittal and will continue to be used as a guide as part of the decision process, along with any other addition documents or details necessary by DNR permitting staff. The 2018 permit application is currently undergoing a review, which includes a thorough review by DNR staff and other technical agencies, local government, or organization staff as deemed necessary. Additional discussions would occur between the USACE, Diversion Authority, their representatives, and DNR permitting staff to assess the dam safety and work in public waters permit requirements specific to this project. As discussed above, a permit cannot be granted until the Final SEIS is deemed adequate (Minnesota Rules, part 4410.3100, subpart 1).

### 3.10 SOCIOECONOMICS

This section includes an evaluation of impacts to structures, lands, cemeteries and organic farms. It also includes a discussion of proportional impacts between the two states impacted by the Project, the benefited/unbenefited area, and the concept of flood risk transfer. Information here focuses on the

areas that would be affected most by Plan B, which are the rural areas located south of the Dam/Southern Embankment within and adjacent to the staging area.

This section does not include a reevaluation of the cost-benefit analysis that was conducted in the 2016 Final EIS. The USACE has also indicated that an updated cost-benefit analysis is not required at this time for Plan B.

This section also does not include a reevaluation of the regional economic impact nor demographic analysis. The changes proposed with Plan B should not result in significantly different regional socioeconomic or demographic benefits or impacts. The regional economic and demographic analyses that were completed for the previously-proposed Project in the 2016 Final EIS would still apply to Plan B and the No Action Alternative (with Emergency Measures). The model that was used for the socioeconomic analysis was not set up to produce benefits/impacts by an individual community. In addition, inputs were only available at the county level, and no community-specific input information is available. It is standard practice to conduct regional impact analyses at this level and not specific to individual communities.

#### 3.10.1 Affected Environment

Plan B does not significantly change the major socioeconomic trends (demographics, employment and income, housing, and fiscal resources) for the four counties that comprise the project area: Cass and Richland County, North Dakota; and Clay and Wilkin County, Minnesota. The evaluation in the 2016 Final EIS section 3.15.1 would still apply to Plan B.

Changes to the Dam/Southern Embankment and the Eastern and Western Tieback would change the number and extent of impacted structures, parcels and cemeteries near those features, as well as the geographic extent of impacts between Minnesota and North Dakota and the upstream mitigation area. Plan B also allows more flows through town, which would slightly change the extent of impacts in the Benefited Area. Details on these potential impacts are described below in the Environmental Consequences section.

#### 3.10.2 Environmental Consequences

This subsection evaluates the impacts and benefits of Plan B that are different from what was proposed in the 2016 Final EIS.

For structure and parcel counts provided below in sections 3.10.2.1.1 and 3.10.2.2.1, the DNR completed an ArcGIS analysis in order to obtain individual structure and/or structure parcel data specifically for the upstream inundation area (i.e., Unbenefited Area) as this is the area that would experience the majority of the negative effects resulting from Plan B. The structure analysis was completed to provide a more detailed assessment of structures within the Unbenefited Area that currently experience flood impact under Plan B and the No Action Alternative (with Emergency Measures).

Structure data was obtained from the USACE and included point location and structure type (residential or non-residential) that was completed through a GIS desktop exercise in 2017. Residential structures were defined as structures that were used as living spaces (e.g., apartment complexes, townhomes, and single family homes). Non-residential structures are all other structure types including garages, barns,

sheds, pole-sheds, and commercial structures. The inundation area was modeled for Plan B and the No Action Alternative (with Emergency Measures) at four different flooding events—20-, 50-, 100-, and 500-year floods. Structures were "counted" where a flood impact was observed. Impact was defined for this analysis as a flood level greater than zero measured at the structure location. County parcel data obtained from the respective counties (Clay and Wilkin Counties, Minnesota; and Cass and Richland Counties, North Dakota) were then layered with the USACE structure inventory data and inundation areas modeled for scenario and flood events.

#### 3.10.2.1 Plan B

# 3.10.2.1.1 Impacts to Structures and Parcels

Compared to the previously-proposed Project, Plan B would reduce the frequency of induced flooding in the upstream mitigation areas with the changes made to allow 37-feet of floodwaters to pass through the Red River between Fargo and Moorhead before the Project would be allowed to operate. This change reduces the frequency of Project operation from the 10-year return frequency to the 20-year return frequency, or once in 10 years to once in 20-years, on average.

The DNR completed an ArcGIS analysis in order to obtain individual structure and/or structure parcel data specifically for the upstream inundation area (i.e., Unbenefited Area). Impact was defined for this analysis as a flood level greater than zero measured at the structure location. The results are presented in Table 3-10 and Table 3-11 by county, parcel, structure type, and flood event. Figure 14 depicts potentially impacted structures under Plan B for the 100-year flood. Figure 15 depicts potentially impacted parcels under Plan B for the 100-year flood.

Table 3-10 Plan B: Number and Type of Structures Impacted under 20-year, 50-year, 100-year, and 500-year Floods within the Upstream Inundation Area

| Return Period: Scenario             | 20-year Flood | 50-year Flood | 100-year Flood | 500-year Flood |
|-------------------------------------|---------------|---------------|----------------|----------------|
|                                     |               |               |                |                |
| Cass County Non-Residential         | 92            | 346           | 400            | 522            |
| Cass County Residential             | 4             | 51            | 61             | 72             |
| Richland County Non-Residential     | 5             | 27            | 55             | 305            |
| Richland County Residential         | 0             | 0             | 3              | 59             |
| Total Non-Residential -North Dakota | 97            | 373           | 455            | 827            |
| Total Residential – North Dakota    | 4             | 51            | 64             | 131            |
| Clay County<br>Non-Residential      | 7             | 80            | 125            | 221            |
| Clay County<br>Residential          | 0             | 9             | 11             | 15             |
| Wilkin County Non-Residential       | 9             | 21            | 41             | 172            |
| Wilkin County Residential           | 0             | 0             | 2              | 49             |
| Total Non-Residential -Minnesota    | 16            | 101           | 166            | 393            |
| Total Residential - Minnesota       | 0             | 9             | 13             | 64             |

| Return Period: Scenario           | 20-year Flood | 50-year Flood | 100-year Flood | 500-year Flood |
|-----------------------------------|---------------|---------------|----------------|----------------|
| Total Non- Residential Structures | 113           | 474           | 621            | 1220           |
| Total Residential Structures      | 4             | 60            | 77             | 195            |
| Total Structures                  | 117           | 534           | 698            | 1415           |

Source: DNR, 2018; HMG, 2017

#### Notes:

- Structures included within the analysis are those found within the counties identified and limited to the upstream inundation area.
- Impact is not defined by a set flood depth. If a structure is impacted by water by any extent, it is considered an
  impact.
- Structures impacted are not differentiated by currently inundated and newly inundated structures.
- GIS structure data obtained and provided by the USACE through a GIS desktop analysis.
- Non-residential includes all other structures that are not used for residential purposes, including commercial structures.
- Structure numbers and type should not be compared to those represented in the Final EIS. Methods and data sources
  applied were different.

Table 3-11 Plan B: Number of Parcels Impacted under 20-year, 50-year, 100-year, and 500-year Floods within the Upstream Inundation Area

| Return Period: Scenario     | 20-year Flood:<br>Plan B | 50-year Flood:<br>Plan B | 100-year Flood:<br>Plan B | 500-year Flood:<br>Plan B |
|-----------------------------|--------------------------|--------------------------|---------------------------|---------------------------|
| Cass County                 | 143                      | 173                      | 173                       | 192                       |
| Richland County             | 61                       | 91                       | 111                       | 179                       |
| Total Parcels -North Dakota | 204                      | 264                      | 284                       | 371                       |
| Clay County                 | 51                       | 55                       | 59                        | 78                        |
| Wilkin County               | 48                       | 50                       | 62                        | 126                       |
| Total Parcels -Minnesota    | 99                       | 105                      | 121                       | 204                       |
| Total Parcels               | 303                      | 369                      | 405                       | 575                       |

Source: DNR, 2018

#### Notes:

- Structures used for determining parcel inclusion are those found within the counties identified and limited to the upstream inundation area.
- Impact is not defined by a set flood depth. If a structure is impacted by water by any extent, it is considered an impact.
- Parcels impacted are not differentiated by currently inundated and newly inundated parcels.
- Parcels included in counts were those found to contain impacted structures. Undeveloped land was not included in this analysis.
- Structures used in analysis were identified and provided by the USACE through a GIS desktop analysis, 2017.

## 3.10.2.1.2 Effects on Cemeteries and Churches

Under Plan B, there are five cemeteries upstream of the Dam/Southern Embankment that may experience additional flood depths (ranging from 0.3 feet to 6.3 feet) due to operation of Plan B in a 100-year flood. The potentially-impacted cemeteries are Clara Cemetery, Roen Family Cemetery, North Pleasant Cemetery, Eagle Valley Evangelical Cemetery, and Wolverton Cemetery.

Four cemeteries (Comstock, Hemnes, South Pleasant and South Pleasant Church) would experience no change in anticipated flood depth, and three cemeteries (Hoff, Lower Wild Rice and Red River, and St. Benedict's) would experience reduced inundation due to operation of Plan B in a 100-year flood.

Under the previously-proposed Project, there were 11 potentially impacted cemeteries upstream of the Diversion Project (a total of 12, including St. Benedicts Church described under the Northern Alignment Alternative). Figure 13 indicates the locations of the upstream cemeteries, and indicates which cemeteries would be impacted, benefitted or experience no change.

Compared to the previously-proposed Project, Plan B would reduce the depth, duration, and frequency of the potential impacts to most upstream cemeteries that remain potentially impacted. The frequency of induced flooding in the upstream mitigation area is expected to be reduced with the changes made to allow 37-feet of floodwaters to pass through the Red River between Fargo and Moorhead before the Project would be allowed to operate. This change reduces the frequency of operation from the 10-year return frequency to the 20-year return frequency, or once in 10 years to once in 20-years, on average. The elevations, existing water depths, Plan B water depths, and the additional depths for the upstream cemeteries, including St. Benedicts, are presented for Plan B in Table 3-12.

Table 3-12 Upstream Mitigation Area Cemetery Impacts, 100-year Flood, Plan B

| Cemetery                         | Approx.<br>Lowest Site<br>Elevation | Existing<br>Peak<br>Elevation | Existing<br>Total<br>Depth<br>(feet) | Plan B Peak<br>Water<br>Surface<br>Elevation | Plan B<br>Total<br>Depth<br>(feet) | Depth<br>Difference<br>(feet) |
|----------------------------------|-------------------------------------|-------------------------------|--------------------------------------|--|------------------------------------|-------------------------------|
| Clara                            | 915.0                               | 914.5                         | 0.0                                  | 921.3  | 6.3                                | 6.3                           |
| Comstock                         | 922.0                               | 921.0                         | 0.0                                  | 920.9  | 0.0                                | 0.0                           |
| Eagle Valley                     | 924.0                               | 924.2                         | 0.2                                  | 925.2  | 1.2                                | 1.0                           |
| Hemnes                           | 922.0                               | 918.3                         | 0.0                                  | 922.0  | 0.0                                | 0.0                           |
| Hoff                             | 908.0                               | 913.8                         | 5.8                                  | 911.9  | 3.9                                | -1.9                          |
| Lower Wild Rice<br>and Red River | 908.0                               | 913.1                         | 5.1                                  | 910.9  | 2.9                                | -2.2                          |
| North Pleasant                   | 921.0                               | 920.2                         | 0.0                                  | 921.3  | 0.3                                | 0.3                           |
| Roen Family                      | 917.0                               | 916.4                         | 0.0                                  | 921.6  | 4.6                                | 4.6                           |
| South Pleasant                   | 923.0                               | 924.4                         | 1.4                                  | 924.4  | 1.4                                | 0.0                           |
| South Pleasant<br>Church         | 927.0                               | 927.3                         | 0.3                                  | 927.3  | 0.3                                | 0.0                           |
| St. Benedict's                   | 909.0                               | 911.8                         | 2.8                                  | 909.7  | 0.7                                | -2.1                          |
| Wolverton                        | 923.0                               | 925.6                         | 2.6                                  | 926.3  | 3.3                                | 0.7                           |

Source: HMG, 2018

#### **Non-inundation Impacts to Cemeteries**

There are two cemeteries that, although would be benefited by Plan B, might experience viewshed buffer impacts due to their proximity to the Plan B Southern Embankment. Those cemeteries with potential viewshed buffer impacts include: St. Benedict's Cemetery and the Lower Wild Rice and Red River Cemetery. A discussion of potential viewshed impacts and an illustration of viewshed buffers are included in Section 3.6.2 (Cultural Resources; Illustration 3-5).

#### Impacts to Churches

Due to the number of structures that would require removal in the staging area, and considering that some of them may be members of St. Benedict's Church, Plan B has the potential to impact the number of current and future parishioners at St. Benedict's Church. DNR consulted with a national Worship Specialist in the Twin Cities area whose specialty is helping churches grow. The Specialist has expertise in spatial and demographic patterns and ministry programming related to church attendance and expansion. In the Specialist's opinion, it is likely that St. Benedict Church would lose some members because of Plan B. It would also be predictable that most displaced members would still remain part of St. Benedict's congregation. It is unlikely that St. Benedict will get many new members without making changes to their ministry in order to grow. The exact impact Plan B would have on St. Benedicts is difficult to determine.

## 3.10.2.1.3 Agricultural Impacts

Compared to the previously-proposed Project, Plan B would reduce the frequency of induced flooding in the upstream mitigation with the changes made to allow 37-feet of floodwaters to pass through the Red River between Fargo and Moorhead before it would be allowed to operate.

Plan B impacts related to organic farms would results in different impacts compared to the previously-proposed Project. Table 3-13 provides a rough estimate of identified organic farm acres benefited or impacted at the 100-year event. Figure 16 depicts the areas of organic farm flood inundation associated with the operation of Plan B during the 100-year flood.

Table 3-13 Organic Farm Impacted Acreage for 100-Year Flood Event

| Farm                |             | Acres within No<br>Action (with<br>Emergency<br>Measures) | Acres<br>Removed from<br>Impact with<br>Plan B | Acres<br>Impacted<br>with or<br>without Plan<br>B | Acres newly-<br>impacted with<br>Plan B |
|---------------------|-------------|---|--|---|---|
| Farm 1: 998 acres   | Flooded     | 78  |  | 62  | 55                                      |
|                     | Non-flooded | 920   | 16   |   |   |
| Farm 2: 1,330 acres | Flooded     | 387   |  | 368   | 0                                       |
|                     | Non-flooded | 943   | 19   |   |   |
| Farm 3: 835 acres   | Flooded     | 29  |  | 29  | 0                                       |
|                     | Non-flooded | 806   | 0  |   |   |
| Farm 4: 1,208 acres | Flooded     | 22  |  | 15  | 16                                      |
|                     | Non-flooded | 1186  | 7  |   |   |
| TOTAL: 4,371 acres  | Flooded     | 516   |  | 474   | 71                                      |
|                     | Non-flooded | 3855  | 43   |   |   |

Source: Wenck, 2015; USACE 2017

Notes:

- Total acres for each farm are based on the total acreage in the parcel, not the total acres that are actually farmed.
   Acreages were rounded to the near acre. Totals and percentages provided are rough estimates based on rounded acreage.
- Flooded and Non-flooded conditions are based on the USACE POR elevations modeled for the 100-year flood. Flood indicates the estimated acreage that is anticipated to be inundated during the 100-year. Non-flood indicates the estimated acreage that is anticipated to not be inundated during the 100-year flood.
- Plan B 100-year flood refers to the additional area that would flood for the 100-year flood (using POR) during
  operation.
- Total farm acreage is based on total parcel acreage for the PIDs provided by the farmers, which includes their reported organic farm acreage.
- In all cases the organic farm acreage reported by the farmer is less than the total parcel acreage associated with the farmed PIDs. ArcGIS was used to map and evaluate the organic farm acreage using the available PIDs data. Surveys and delineations of actual organic farm acreage were not available, and therefore, the PID information was the best available information at the time of EIS publication.

# 3.10.2.1.4 Geographic Extent Impacts: Minnesota and North Dakota, Benefited and Unbenefited Areas

Modifications to the Eastern Tieback, Western Tieback and Dam/Southern Embankment alignment for Plan B result in different flood damages for each state as those described for the previously-proposed Project.

Under Plan B, Minnesota would experience fewer acres of new inundation compared to the previously-proposed Project, particularly in the area east of Highway 75. Comstock, Minnesota, would now be on the dry side of the dam and would not require a community ring levee.

North Dakota would experience greater new inundation compared to the previously-proposed Project, particularly in the area west of St. Benedict's Church/southeast of the city of Horace and west of North Dakota County Road 17. The Plan B Southern Embankment would be in relatively close proximity to the City of Horace's County Road 17 and 100<sup>th</sup> Avenue area. This area is identified for future industrial and commercial land use in the Fargo-Moorhead Metropolitan Council of Government (Metro COG) Southwest Metro Transportation Plan. While the Southern Embankment would not directly impact the transportation corridors, the relatively close location of the Southern Embankment could decrease the desire for businesses to locate there. Additionally, if the Southern Embankment carried downstream development restrictions (to promote public safety in the event of a dam break), it could pose a development restriction to the City of Horace.

The Plan B proportion of new flood impacts would be closer to what is experienced for each state under the No Action Alternative (with Emergency Measures). For the 100-year flood, Minnesota would experience approximately 27% of the inundation impact, and North Dakota would experience approximately 73%. For the same flood event, Minnesota would experience 17% of the benefit (i.e., protection) of Plan B, and North Dakota would experience about 83% of the benefit. In other words, Minnesota ends up with slightly more impacts than benefits under the 100-year flood scenario with the Plan B proposal. Table 3-14, below, outlines the 100-year anticipated floodplain impacts and benefits within the Project Area for Plan B by state and county. This table includes total inundation and does not account for acres that may be newly-inundated or have current flooding. It also doesn't report total number of acres that are currently flooded and that may experience increased depth or duration of inundation under Project operation.

Table 3-14 Plan B, 100-year flood, Total Acres Impacted and/or Protected in the Project Area

| Area Inundated or Benefited                       | Number of Acres    |
|---|--------------------|
| Total Inundated Acres in Project Area             | 123,954 acres      |
| Minnesota Total Inundation                        | 33,545 acres (27%) |
| Wilkin County Total Inundation                    | 3,599 acres        |
| Clay County Inundation Impacts                    | 29,946 acres       |
| North Dakota Total Inundation                     | 90,409 acres (73%) |
| Richland County Inundation Impacts                | 8,697 acres        |
| Cass County Inundation Impacts                    | 81,712 acres       |
| Total Acres Removed from Flooding in Project Area | 56,882 acres       |
| Minnesota Removed from Flooding                   | 9,635 acres (17%)  |
| Wilkin County Removed from<br>Flooding            | 5 acres            |
| Clay County Removed from Flooding                 | 9,630 acres        |
| North Dakota Removed from Flooding                | 47,247 acres (83%) |
| Richland County Removed from Flooding             | 4 acres            |
| Cass County Removed from Flooding                 | 47,243 acres       |

Source: HMG, 2018

Note:

• Total inundation includes new inundation, existing inundation and removed inundation.

The above table notes a total of 3,599 acres of total impact in Wilkin County, of which 409 is newly-inundated. Similarly, Richland County notes 8,697 acres of total potential impact, of which 576 is newly-inundated.

# 3.10.2.2 No Action Alternative (with Emergency Measures)

The No Action Alternative (with Emergency Measures) includes the potential flood risk reduction impact of existing and currently funded permanent projects such as levee construction and property buyouts. This alternative also assumes that emergency measures similar to those that have been historically implemented in the project area would continue to be implemented as necessary due to flooding.

## 3.10.2.2.1 Impacts to Structures and Parcels

The DNR completed an ArcGIS analysis in order to obtain individual structure and/or structure parcel data specifically for the upstream inundation area (i.e., Unbenefited Area). Impact was

defined for this analysis as a flood level greater than zero measured at the structure location. The results are presented in Table 3-15 and Table 3-16 by county, parcel, structure type, and flood event.

Table 3-15 Number and Type of Structures Impacted under the No Action Alternative (with Emergency Measures) at 20-year, 50-year, 100-year, and 500-year Floods within the Upstream Inundation Area

| Return Period: Scenario             | 20-year Flood | 50-year Flood | 100-year Flood | 500-year Flood |
|-------------------------------------|---------------|---------------|----------------|----------------|
| Cass County Non-Residential         | 98            | 271           | 343            | 459            |
| Cass County Residential             | 5             | 22            | 29             | 79             |
| Richland County  Non-Residential    | 5             | 22            | 40             | 296            |
| Richland County Residential         | 0             | 0             | 1              | 56             |
| Total Non-Residential -North Dakota | 103           | 293           | 383            | 755            |
| Total Residential – North Dakota    | 5             | 22            | 30             | 135            |
| Clay County Non-Residential         | 9             | 49            | 91             | 215            |
| Clay County Residential             | 0             | 3             | 4              | 16             |
| Wilkin County<br>Non-Residential    | 9             | 13            | 30             | 168            |
| Wilkin County Residential           | 0             | 0             | 1              | 47             |
| Total Non-Residential - Minnesota   | 18            | 62            | 121            | 383            |
| Total Residential - Minnesota       | 0             | 3             | 5              | 63             |
| Total Non- Residential Structures   | 121           | 355           | 504            | 1138           |
| Total Residential Structures        | 5             | 25            | 35             | 198            |
| Total Structures                    | 126           | 380           | 539            | 1336           |

Source: DNR, 2018; HMG 2017

Notes:

- Structures included within the analysis are those found within the counties identified and limited to the upstream inundation area.
- Impact is not defined by a set flood depth. If a structure is impacted by water by any extent, it is considered an impact.
- GIS structure data obtained and provided by the USACE through a 2017 GIS desktop analysis.
- Non-residential includes all other structures that are not used for residential purposes, including commercial structures.
- Structure numbers and type should not be compared to those represented in the Final EIS. Methods and data sources applied were different.

Table 3-16 Number of Parcels Impacted under the No Action Alternative (with Emergency Measures) at 20-year, 50-year, 100-year, and 500-year Floods within the Upstream Inundation Area

| Return Period: Scenario     | 20-year Flood:<br>Base No Action<br>Alt. | 50-year Flood:<br>Base No Action<br>Alt. | 100-year Flood:<br>Base No Action<br>Alt. | 500-year Flood:<br>Base No Action Alt. |
|-----------------------------|--|--|---|--|
| Cass County                 | 147                                      | 185                                      | 186                                       | 190                                    |
| Richland County             | 61                                       | 78                                       | 97  | 175                                    |
| Total Parcels -North Dakota | 208                                      | 263                                      | 283                                       | 365                                    |

| Return Period: Scenario  | 20-year Flood:<br>Base No Action<br>Alt. | 50-year Flood:<br>Base No Action<br>Alt. | 100-year Flood:<br>Base No Action<br>Alt. | 500-year Flood:<br>Base No Action Alt. |
|--------------------------|--|--|---|--|
| Clay County              | 50                                       | 62                                       | 72  | 101                                    |
| Wilkin County            | 48                                       | 50                                       | 56  | 126                                    |
| Total Parcels -Minnesota | 98                                       | 112                                      | 128                                       | 227                                    |
| Total Parcels            | 306                                      | 375                                      | 411                                       | 592                                    |

Source: DNR, 2018

#### Notes:

- Structures used for determining parcel inclusion are those found within the counties identified and limited to the upstream inundation area.
- Impact is not defined by a set flood depth. If a structure is impacted by water by any extent, it is considered an impact.
- Parcels included in counts were those found to contain impacted structures. Undeveloped land was not included in this analysis.
- Structures used in analysis were identified and provided by the USACE through a GIS desktop analysis.

#### 3.10.2.2.2 Effects on Cemeteries

Under the No Action Alternative (with Emergency Measures), impacts to cemeteries would be similar to those described in the 2016 Final EIS. However, additional cemeteries may be impacted under the No Action Alternative (with Emergency Measures) due to use of the updated Period of Record hydrology in this SEIS. Table 3-17, below, outlines existing inundation depth for each of the 12 cemeteries identified in the 2016 Final EIS near the Upstream Mitigation Area.

Table 3-17 Upstream Mitigation Area Cemetery Impacts, 100-year Flood, No Action Alternative (with Emergency Measures)

| Cemetery                      | Approximate Lowest<br>Site Elevation | Existing Peak<br>Elevation | Existing Total Depth (feet) |
|-------------------------------|--------------------------------------|----------------------------|-----------------------------|
| Clara                         | 915.0                                | 914.5                      | 0.0                         |
| Comstock                      | 922.0                                | 921.0                      | 0.0                         |
| Eagle Valley                  | 924.0                                | 924.2                      | 0.2                         |
| Hemnes                        | 922.0                                | 918.3                      | 0.0                         |
| Hoff                          | 908.0                                | 913.8                      | 5.8                         |
| Lower Wild Rice and Red River | 908.0                                | 913.1                      | 5.1                         |
| North Pleasant                | 921.0                                | 920.2                      | 0.0                         |
| Roen Family                   | 917.0                                | 916.4                      | 0.0                         |
| South Pleasant                | 923.0                                | 924.4                      | 1.4                         |
| South Pleasant Church         | 927.0                                | 927.3                      | 0.3                         |
| St. Benedict's                | 909.0                                | 911.8                      | 2.8                         |
| Wolverton                     | 923.0                                | 925.6                      | 2.6                         |

## 3.10.2.2.3 Agricultural Impacts

Under the No Action Alternative (with Emergency Measures), impacts to agriculture would be similar to those described for the previously-proposed Project in the 2016 Final EIS. However, additional acres of agricultural land may be impacted under the No Action Alternative (with

Emergency Measures) due to use of the updated Period of Record hydrology. Table 3-18 provides a rough estimate of identified organic farm acres that experience varying degrees of flooding at the 100-year event under the No Action Alternative (with Emergency Measures).

Table 3-18 Organic Farm Acreage By 100-Year Flood Event for Plan B

| Farm                |             | Acres within No<br>Action (with<br>Emergency<br>Measures) | Acres<br>Removed from<br>Impact with<br>Plan B | Acres<br>Impacted<br>with or<br>without Plan<br>B | Acres newly-<br>impacted with<br>Plan B |
|---------------------|-------------|---|--|---|---|
| Farm 1: 998 acres   | Flooded     | 78  |  | 62  | 55                                      |
|                     | Non-flooded | 920   | 16   |   |   |
| Farm 2: 1,330 acres | Flooded     | 387   |  | 368   | 0                                       |
|                     | Non-flooded | 943   | 19   |   |   |
| Farm 3: 835 acres   | Flooded     | 29  |  | 29  | 0                                       |
|                     | Non-flooded | 806   | 0  |   |   |
| Farm 4: 1,208 acres | Flooded     | 22  |  | 15  | 16                                      |
|                     | Non-flooded | 1186  | 7  |   |   |
| TOTAL: 4,371 acres  | Flooded     | 516   |  | 474   | 71                                      |
|                     | Non-flooded | 3855  | 43   |   |   |

Source: Wenck, 2015; USACE 2017

Notes:

- Total acres for each farm are based on the total acreage in the parcel, not the total acres that are actually farmed.
   Acreages were rounded to the near acre. Totals and percentages provided are rough estimates based on rounded acreage.
- Flooded and Non-flooded conditions are based on the USACE POR elevations modeled for the 100-year flood. Flood
  indicates the estimated acreage that is anticipated to be inundated during the 100-year. Non-flood indicates the
  estimated acreage that is anticipated to not be inundated during the 100-year flood.
- Plan B 100-year flood refers to the additional area that would flood for the 100-year flood (using POR) during
  operation.
- Total farm acreage is based on total parcel acreage for the PIDs provided by the farmers, which includes their reported organic farm acreage.
- In all cases the organic farm acreage reported by the farmer is less than the total parcel acreage associated with the farmed PIDs. ArcGIS was used to map and evaluate the organic farm acreage using the available PIDs data. Surveys and delineations of actual organic farm acreage were not available, and therefore, the PID information was the best available information at the time of EIS publication.

# 3.10.2.2.4 Geographic Extent Social and Economic Impacts: Minnesota and North Dakota, Benefited and Unbenefited Areas

# Minnesota and North Dakota

Under the No Action Alternative (with Emergency Measures), the flooding conditions in Minnesota and North Dakota would remain the same and would not be influenced by a large-scale flood control project. Flood damages and the social and economic effects resulting from large flood events would continue as would flood-fighting efforts.

Total inundation in the project area under the No Action Alternative (with Emergency Measures) at the 100-year flood event is approximately 168,786 acres. Of that total inundation, Minnesota experiences 39,503 acres of inundation (or approximately 23%), and North Dakota experiences approximately 129,282 acres of inundation (or approximately 77%).

### Benefited and Unbenefited Areas

Under the No Action Alternative (with Emergency Measures), there are areas within the F-M urban area that are protected by permanent levees and floodwalls, plus implementation of temporary levees and floodwalls, floodwall closures and sandbagging, which would reduce the flood inundation in the F-M urban area. In general, implementation of emergency measures could protect the F-M urban area to at least a 50-year flood. However, there is high risk involved with relying on temporary measures for protection, which could result in catastrophic failure.

Areas outside of the F-M urban area are considered Unbenefited. These areas are primarily rural where permanent and emergency measures have limited use. Small communities may implement flood-fighting measures depending on the flood, as well as some individual property owners may implement some measures to protect their homes or other property. Depending on the magnitude of the flood, the Unbenefited Areas would be impacted by flood inundation, which would cause damage to property, potential income loss, and effects on the emotional and physical well-being of individuals, families, and communities. During flood events, many communities and rural properties located within the Unbenefited Area would be flooded by the Red River and its tributaries.

## 3.10.3 Proposed Mitigation and Monitoring Measures

Below is an overview of proposed mitigation for impacts to structures, land, cemeteries and organic farms. Proposed mitigation for other potential impacts, such as flood debris, excess property, historic properties, the OHB Levee, in-town levee mitigation projects, medical hardship, and funding can be found in the 2018 Property Rights Acquisition and Mitigation Plan (PRAM, Appendix F).

#### 3.10.3.1 Terms, Definitions and Boundaries

The proposed structure and land mitigations are based on anticipated flood depths and locations using the 100-year flood event, and fall into different boundaries, zones and categories (see Figures 11 and 12). In some cases, these areas and categories have new names from what was described in the 2016 Final EIS. This subsection describes the new boundaries, zones and categories and, where appropriate, identifies a previously-known name for the boundary. Most of these boundaries are also described in the 2018 USACE/FEMA Coordination Plan (Appendix E) and/or the PRAM (Appendix F).

# 3.10.3.1.1 Upstream Mitigation Area (new term)

The upstream mitigation area is a new term used to refer to areas where planned mitigation is proposed at varying levels based on location and inundation depth. It is defined using two areas: (1) Revision Reach Area and (2) Property Rights Area.

## 3.10.3.1.2 Revision Reach Area (same as described in the 2016 Final EIS)

The Revision Reach Area is defined as part of the Conditional Letter of Map Revision (CLOMR) that will be developed following the 2018 USACE/FEMA Coordination Plan. In general, the Revision Reach Area is where the 100-year floodplain will be revised as a result of the Project. The Revision Reach is developed in coordination with FEMA. The Coordination Plan defines the revision reach for the CLOMR as follows:

"The extent of the revision is defined by an effective tie-in at the upstream and downstream limits for each flooding source. An effective tie-in is obtained when the revised base flood elevations from the post-project conditions model are within 0.5 feet of the pre-project conditions model at both the upstream and downstream limits."

Currently, the Revision Reach is defined using existing property boundaries. When obtaining the actual flowage easements, the actual easement would be defined by describing by survey the actual inundation on the parcel. The Revision Reach will be finalized as part of the CLOMR.

# 3.10.3.1.3 Property Rights Area (new boundary)

The Property Rights Area is defined by using the probable maximum flood (i.e., the maximum elevation of the spillway, which is expected to be no higher than 923.5 feet (NAV88)). Currently, the boundary of the Property Rights Area is extended beyond the 923.5-foot contour to the existing parcel boundaries. The Property Rights Area will be finalized based on the final design of the Project, and the final boundary could be defined by describing by survey the actual contour on the parcel. All land within this boundary will receive a flowage easement, the value of which will be based on appraisal. Information on the easement value and appraisal is provided below in subsection 3.10.3.6 (Flowage Easement Value).

As part of the permitting process for the Project, the North Dakota State Water Commission (NDSWC) and DNR have indicated the following requirements:

- NDSWC Permit to Construct or Modify: "Evidence establishing a property right for all lands affected as a result of the final design elevation of the Limited Service Spillway". It is expected that the Limited Service Spillway will be constructed at elevation no greater than 923.5 feet (NAVD88). As such, for the purposes of this Mitigation Plan, a maximum elevation of 923.5 feet is used to define the area where the NDSWC will require the Diversion Authority to obtain property rights in North Dakota.
- DNR Public Waters Work and Dam Safety: "Minnesota will require property rights up to the water surface elevation at the maximum capacity of the dam..." NOTE: Based on hydraulic modeling and preliminary design for the new Project, the water surface elevation at the maximum capacity of the dam is expected to be 923.5 feet (NAVD88).

# 3.10.3.1.4 Flowage Easement (same as defined in the 2016 Final EIS)

A flowage easement provides the legal ability to inundate property as part of the operation of the Project. The value of a flowage easement on an individual property would be determined by appraisal. Factors that would be considered are depth, duration, frequency of additional flooding, and the highest and best use of the property. USACE policy defines a flowage easement as a one-time payment made at the time that the easement is acquired. Information on the easement value and appraisal is provided below in subsection 3.10.3.6 (Flowage Easement Value).

## 3.10.3.1.5 Zone 1 and Zone 2 (i.e., Staging Area)

Zone 1 and Zone 2 comprise the area formerly known as the staging area. These areas will be used to define the federal requirements for land mitigation. The USACE would impose use and development limitations on lands where Project impacts produce more than 1 foot of stage for either the 100-year or the 500-year flood event. Zone 1 is a more restrictive inner area, while Zone 2 is a less restrictive outer area. The specific requirements to be imposed on Zone 1 and Zone 2 are as follows:

#### Zone 1

- Most restrictive zone.
- Defines the operating pool extents required to ensure the operation of the Project as planned, which includes minimizing downstream impacts.
- Provides sufficient volume to operate the Project as planned up to the 500-year event.
- Limited to Cass and Clay Counties as much as possible, except for corridors along the Red River and Wild Rice River in Richland County and Wilkin County.
- Development would not be allowed.
- Placement of fill would not be allowed (e.g., roads/driveways cannot be raised).
- Flowage easements would be acquired.
- Will be mapped as floodway.

## Zone 2

- Less restrictive zone.
- Portion of the staging area outside of Zone 1.
- Limited placement of fill would be allowed, within the terms and conditions of the flowage easement.
- Development would be allowed, but structures must be constructed at least 1foot higher than the elevation of the maximum pool elevation or above the 500year water surface elevation (for planning purposes, this is currently 923.5).
- Flowage easements would be acquired.
- Will be mapped as floodplain.

## 3.10.3.1.6 Floodway (not new term, but not previously defined)

The floodway is the portion of the staging area that is required to mitigate downstream impacts from the Project. According to FEMA, a "Regulatory Floodway" means the channel of a river or other watercourse and the adjacent land areas that must be reserved in order to discharge the base flood without cumulatively increasing the water surface elevation more than a designated height.

# 3.10.3.1.7 Floodplain (same as defined in the 2016 Final EIS)

Floodplain is any land area susceptible to being inundated by flood waters from any source.

## 3.10.3.1.8 Operating Pool (not new term, but not previously defined)

The Operating Pool is required to ensure the operation of the Project as planned, which includes minimizing downstream impacts. The Operating Pool provides sufficient volume to operate the Project as planned up to the 500-year event without increasing

pool levels above the maximum pool levels that occur during the Probable-Maximum Flood (PMF) inflow design event.

## 3.10.3.1.9 Taking (same as defined in the 2016 Final EIS)

The Fifth Amendment of the U.S. Constitution prohibits the federal government from taking property for a public purpose without first paying the landowner just compensation for the taking of his or her property. The Fourteenth Amendment of the U.S. Constitution makes the Fifth Amendment takings requirement applicable to the individual states. In addition, Article I § 13 of the Minnesota Constitution expressly provides: "Private property shall not be taken, destroyed or damaged for public use without just compensation therefor, first paid or secured." The North Dakota Constitution also contains a taking provision which provides in part that "private property shall not be taken or damaged for public use without just compensation having been first made. . ." North Dakota Constitution, Art. I § 16. Thus, neither a Minnesota governmental unit nor a governmental unit in North Dakota can acquire property for the Project without meeting the takings requirements of both the U.S. Constitution and their individual state constitutions.

The USACE would perform an analysis to determine if a taking has occurred on a case-by-case-basis for any land with additional impacts caused by the Project outside of the Property Rights Area. This analysis would be used to define any additional mitigation needs. Flowage easements would be obtained where the USACE analysis determines that an impact rises to the level of a taking under the Fifth Amendment of the U.S. Constitution. The USACE would also perform an analysis to determine if there is a taking for all structures impacted by the Project that are located outside of the Revision Reach. The USACE would determine mitigation needs on a case-by-case basis through the takings process.

#### 3.10.3.2 Structure Mitigation

Mitigation for structures is proposed to be a combined effort between the USACE and the Diversion Authority. Impacts to structures in the Upstream Mitigation Area would be mitigated following the criteria outlined below.

- The CLOMR-approved hydraulic model would be used to determine the flood water depth at the structure under a 100-year flood event with Project and under existing conditions. For the purposes of structure mitigation, potential impacts are based on the total depth of flood water (existing plus additional) during a 100-year flood event.
- The CLOMR-approved hydraulic model would be used to determine the Operating Pool (Zone 1) in the Upstream Mitigation Area. It is expected that the Floodway will be the same as Zone 1.
- Aerial photography of the upstream mitigation area would be taken before, during, and after flood events, and high-water marks would be surveyed to check and improve the hydraulic model for its use in the mitigation programs.

The potentially impacted structures under Plan B have been classified into five mitigation categories. These structures are identified by category and color on Figure 12 and listed in Table 3-19. Most of the structure mitigation will be carried out by the USACE, except where noted in the table.

- 1. Category 1 (red): If the structure is located within the floodway, it will be acquired via the typical acquisition process (Appendix F, see the Typical ND/MN Property Acquisition Process sections), and then removed from the floodway.
- 2. Category 2 (orange): If the flood water depth at the structure is greater than or equal to two-feet, the structure will be acquired via the typical acquisition process (Appendix F, see the Typical ND/MN Property Acquisition Process sections), and then removed from the mitigation area.
- 3. Category 3 (yellow): If the flood water depth at the structure is between 0.5 foot and two-feet, and if the structure is outside the floodway and within the Revision Reach, the Diversion Authority will consider, with the property owner, non-structural measures for the structure as well as offer to acquire the structure via the typical acquisition process following an appraisal. Non-structural measures for residential structures may include elevation, ring levees, relocation, or acquisition. Non-structural measures non-residential structures may include dry flood proofing, wet flood proofing, elevation, ring levees, relocation, and acquisition. Wells and septic systems serving residences that will remain will be modified to prevent impacts from flooding. Each of these structures will be considered on a case-by-case basis, in coordination with the property owner.
- 4. Category 4 (green): If the flood water depth at the structure is less than 0.5-feet, and if the structure is outside the floodway and within the Revision Reach, the Diversion Authority will field verify the structure elevation via a topographical survey to confirm the impacts. The field verification will result in the production of a FEMA Elevation Certificate. If the field verification confirms that the structure is impacted (for the purposes of structure mitigation, an impact is defined as any total depth greater than 0.01-feet during a 100-year flood event), the Diversion Authority, with the property owner, will consider non-structural measures for the structure as well as offer to acquire the structure via the typical acquisition process following an appraisal. Non-structural measures for residential structures may include elevation, ring levees, relocation, or acquisition. Non-structural measures for non-residential structures may include dry flood proofing, wet flood proofing, elevation, ring levees, relocation, and acquisition. Wells and septic systems serving residences that will remain will be modified to prevent impacts from flooding. Each of these structures will be considered on a case-by-case basis, in coordination with the property owner.
- 5. Category 5 (white): The USACE proposes to conduct a legal analysis for land and structures for which the impacts are not mitigated as described above in order to determine if the impacts rise to the level of a "taking" under the Fifth Amendment of the U.S. Constitution. If the USACE takings analysis determines that mitigation would be required, the Diversion Authority would be responsible for performing the mitigation in accordance with the 2018 Property Rights Acquisition and Mitigation Plan.

Table 3-19 Structure Mitigation Matrix Proposed by USACE or Fargo-Moorhead Diversion Authority (FMDA)

| Upstream<br>Structure<br>Mitigation<br>Area | Mitigation<br>Category 1<br>(Structures in<br>Floodway) | Mitigation Category 2 (Total depth greater than 2-foot)  | Mitigation Category 3 (Total depth between 2-feet and 0.5- feet)  | Mitigation<br>Category 4<br>(Total depth less<br>than 0.5-feet)   | Mitigation<br>Category 5<br>(Outside Revision<br>Reach)   |
|---|---|--|---|---|---|
| USACE<br>Zone 1                             | Structure<br>Acquisition<br>and Removal                 | Not Applicable   | Not Applicable  | Not Applicable  | Not Applicable  |
| USACE<br>Zone 2                             | Not<br>Applicable                                       | Structure<br>Acquisition and<br>Removal  | Mitigation via<br>Non-structural<br>Measures or<br>Acquisition and<br>Removal   | Mitigation via<br>Non-structural<br>Measures or<br>Acquisition and<br>Removal   | Not Applicable  |
| Outside of<br>USACE<br>Zones                | Not<br>Applicable                                       | <ul> <li>FMDA:         <ul> <li>Structure</li> <li>Acquisition</li> <li>and Removal</li> </ul> </li> <li>USACE: Not         <ul> <li>Applicable</li> </ul> </li> </ul> | <ul> <li>FMDA: Non-structural         Measures or         Acquisition         and Removal</li> <li>USACE: Not         Applicable</li> </ul> | <ul> <li>FMDA: Non-structural         Measures or         Acquisition         and Removal</li> <li>USACE: Not         Applicable</li> </ul> | <ul> <li>FMDA: To be determined by USACE Takings         Analysis</li> <li>USACE: Takings         Analysis</li> </ul> |

## 3.10.3.3 Land Mitigation

Mitigation for land is proposed to be a combined effort between the USACE and the Diversion Authority. All land within the Property Rights Area (up to the Probable Maximum Flood elevation of 923.5) will receive a flowage easement. Easement values will vary based on appraisal (more information on easement value is described below in section 3.10.3.6). Full details on land mitigation can be found in the PRAM Plan (Appendix F). Impacts to land in the upstream mitigation area will be mitigated following the criteria outlined below.

- The CLOMR-approved hydraulic model will be used to define the 'existing' and 'with-project' flood water depths and durations within the upstream mitigation area.
- The CLOMR-approved hydraulic model will be used to determine the Operating Pool (Floodway, Zone 1) in the upstream mitigation area.

The boundaries for land mitigation are identified in Figure 11 and listed in Table 3-20. Flowage easement conditions, restrictions, and value would vary as follows:

- Properties within the Operating Pool (Floodway, Zone 1): This is a Federal requirement, and the
  flowage easement in this area will restrict all development. The Operating Pool (Floodway, Zone
  1) is the area required for Project operation to mitigate downstream impacts. This area will be
  mapped as Floodway.
- Properties within the Revision Reach Area, but outside of the Floodway: As noted above, the Revision Reach is defined through coordination with FEMA. Flowage easements in this area will require that structures be constructed at least 1-foot higher than the elevation of the maximum pool elevation controlled by the Limited Service Spillway, which is expected to be no greater than 923.5 feet (NAV88), or above the 500-year water surface elevation, whichever is higher.

- Properties outside the Revision Reach, but within the Property Rights Area, which includes properties with an elevation less than the elevation of the maximum pool elevation controlled by the Limited Service Spillway, which is expected to be no greater than 923.5 feet (NAV88): Flowage easements in this area will require that structures be constructed at least 1-foot higher than the elevation of the maximum pool elevation controlled by the Limited Service Spillway, which is expected to be no greater than 923.5 feet (NAV88), or above the 500-year water surface elevation, whichever is higher.
- The southern end of the flowage easement boundary along existing river channels: will be limited to where the 923.5-foot elevation meets the existing 100-year flood elevation. This boundary will be used so the Diversion Authority is not obligated to obtain property rights within the existing river channels.

Table 3-20 Land Mitigation Matrix Proposed by USACE or Fargo-Moorhead Diversion Authority (FMDA)

| <u> </u>                               |  |  |  |   |
|--|--|--|--|---|
| Upstream<br>Land<br>Mitigation<br>Area | Land Inside<br>Revision Reach and<br>within Floodway | Land Inside<br>Revision Reach but<br>Outside Floodway                          | Land Inside<br>Property Rights<br>Area but Outside<br>Revision Reach           | Land Outside<br>Property Rights<br>Area and Revision<br>Reach                                     |
| USACE<br>Zone 1                        | Flowage Easement                                     | Not Applicable   | Not Applicable   | Not Applicable  |
| USACE<br>Zone 2                        | Not Applicable                                       | Flowage Easement   | Flowage Easement   | Not Applicable  |
| Outside of<br>USACE<br>Zones           | Not Applicable                                       | <ul><li>FMDA: Flowage<br/>Easement</li><li>USACE: Not<br/>Applicable</li></ul> | <ul><li>FMDA: Flowage<br/>Easement</li><li>USACE: Not<br/>Applicable</li></ul> | <ul> <li>FMDA: Dispute         Resolution Board</li> <li>USACE: Not         Applicable</li> </ul> |

Outside of flowage easement compensation for property owners that experience impacts caused by Plan B, the Diversion Authority developed a post-operation debris (e.g., logs, straw, trash), private land clean-up plan. This plan is specific to clean-up of debris in the upstream mitigation area from operation of the Plan B Project. As described in Appendix F:

- The plan will pattern the "clean-up week" approach used throughout the metro area.
- The Diversion Authority will declare the Project operated.
- The Diversion Authority will define the boundary of the upstream mitigation area based on the actual flood event.
- The Diversion Authority will notify affected property owners in the area eligible via posting of a
  map on the Project website (<u>FM Area Diversion Project Website (www.fmdiversion.com)</u>) for
  clean-up assistance and provide direction on clean-up procedures.
- The Diversion Authority will solicit quotes from contractors for clean-up of flood debris in the upstream mitigation area.
- Upon receipt of quotes, the Diversion Authority will retain one or more contractors to conduct the flood debris clean-up operations in the upstream mitigation area.

- Property owners will be responsible for moving debris to established field entrances or access points that the contractors can access without impacting farm operations.
- Contractors will only enter upon established field entrances or access points to pick up the debris.
- After each occurrence, property owners could voluntarily sign a "right of entry" to allow the contractors to enter and access other portions of their private property.
- Eligible debris for pick-up will be limited to debris caused by the flood event.
- The contractors will be responsible for ultimate disposal of the debris.

## 3.10.3.4 Cemetery and Church Mitigation

Mitigation for cemeteries is proposed to be a combined effort between the USACE and the Diversion Authority. Full details on each impacted cemetery can be found in the PRAM Plan (Appendix F). As described above in section 3.10.2.2.2, there are five cemeteries in the upstream mitigation area that are anticipated to have impacts with Plan B. Proposed mitigation for these cemeteries is outlined below in Table 3-21 and descriptions of these mitigations follows. If a cemetery in the project area is not listed in Table 3-21, it is not anticipated to receive new inundation impacts for the 100-year flood.

Table 3-21 Proposed Cemetery Mitigation for Inundation Under Plan B, 100-year flood.

| Cemetery       | Would it  | Would it be      | Is it NRHP | Potential Mitigation          |
|----------------|-----------|------------------|------------|-------------------------------|
|                | Receive a | eligible for the | Eligible?  | Alternatives (Note: There is  |
|                | Diversion | Repair and       |            | no uniform solution for all   |
|                | Authority | Debris Clean-    |            | cemeteries. The Diversion     |
|                | Flowage   | up Program?      |            | Authority will meet with each |
|                | Easement? |                  |            | cemetery representative to    |
|                |           |                  |            | discuss the technically       |
|                |           |                  |            | feasible options for each     |
|                |           |                  |            | specific location.)           |
| Clara          | Yes       | Yes              | Yes        | Berm, Offsite Access, Debris  |
|                |           |                  |            | Fence, Anchoring Headstones,  |
|                |           |                  |            | Elevating Low Areas           |
| Eagle Valley   | Yes       | Yes              | No         | Berm, Offsite Access, Debris  |
|                |           |                  |            | Fence, Anchoring Headstones,  |
|                |           |                  |            | Elevating Low Areas           |
| North Pleasant | Yes       | Yes              | No         | Berm, Offsite Access, Debris  |
|                |           |                  |            | Fence, Anchoring Headstones,  |
|                |           |                  |            | Elevating Low Areas           |
| Roen Family    | Yes       | Yes              | No         | Berm, Offsite Access, Debris  |
|                |           |                  |            | Fence, Anchoring Headstones,  |
|                |           |                  |            | Elevating Low Areas           |
| Wolverton      | Yes       | Yes              | No         | Berm, Offsite Access, Debris  |
|                |           |                  |            | Fence, Anchoring Headstones,  |
|                |           |                  |            | Elevating Low Areas           |

There is no proposed mitigation for impacts to the size of St. Benedict's current and future congregation.

#### 3.10.3.4.1 Federal Mitigation Plan and Requirements

The USACE completed a Draft Cemetery Mitigation Plan for the potentially impacted cemeteries in June 2015 that more fully evaluated impacts under the previously-proposed Project, proposed mitigation, and potential mitigation impacts. The 2015 Draft Cemetery Mitigation Plan is available online at:

https://fmdiversion.com/pdf/150601%20FMM%20Draft%20Cemetery%20Mitigation%2 OPlan.pdf. The Draft Cemetery Mitigation has not been updated since the 2016 Final EIS; thus, the description of those measures in the 2016 Final EIS remains the same. For the cemeteries which may be impacted by operation and which occur within Zones 1 or 2 (i.e., staging area), required federal mitigation would be satisfied by establishing flowage easements. There are no federal mitigation requirements for the other potentially-impacted cemeteries located outside the staging area.

The USACE has stated that impacts to cemeteries are not considered a taking. The previously-completed cemetery studies can be found online at <a href="https://www.fmdiversion.com/studies-technical-documents/">www.fmdiversion.com/studies-technical-documents/</a>. Their analysis will be amended with data from the Plan B configuration.

#### 3.10.3.4.2 Diversion Authority Flowage Easements

Additional mitigation for impacts to cemeteries has been proposed by the Diversion Authority and extends beyond the federal easement limits. For cemeteries within the Property Rights Area and outside of Zones 1 and 2, the Diversion Authority has committed to obtaining flowage easements.

#### 3.10.3.4.3 Clean-Up Assistance

The Diversion Authority proposes to adopt a post-operation repair and debris clean-up program and ensure the cemeteries within the Property Rights Area are eligible to take part in the repair and clean-up assistance program. The program would accommodate collection of debris that accumulates on the cemetery sites, and also provides for reimbursement of repair costs that may be necessary to correct physical damage to the cemetery caused by operation of the Project. Details on this program are outlined in the public lands repair and debris clean-up section in the PRAM Plan (Appendix F).

#### 3.10.3.4.4 National Register of Historic Places

For the cemeteries that are eligible to be listed on the National Register of Historic Places (NRHP) and are potentially-impacted by Plan B under the 100-year flood (this includes the Clara Cemetery and any additional cemetery that may be identified on the NRHP), USACE and the Diversion Authority propose to work with each respective State Historic Preservation Office (SHPO) to assure compliance with Section 106 and 36 C.F.R. 800 prior to operation of the Project.

#### 3.10.3.4.5 Cemetery Mitigation Alternatives

In addition to the flowage easements and clean-up assistance, the Diversion Authority proposes to meet with a representative from each cemetery to discuss technically-feasible options for each location. These meetings would be conducted in conjunction

with the Local Cemetery Mitigation Team comprised of representatives from entities in Minnesota and North Dakota. The Federal Cemetery Mitigation Plan that was completed in 2015 included a table of mitigation alternatives for each of the impacted sites. The mitigation alternatives included: berms, offsite access, debris fencing, anchoring of headstones, and raising the elevation of the land itself.

It should be noted that the federal study identified a number of cost-prohibitive actions, technical aspects and potentially-adverse effects on historic integrity that may make one or more of the mitigation alternatives infeasible to be utilized on some sites. Thus, the Diversion Authority has indicated that the approach to cemetery mitigation will be site-specific, since each site provides a unique situation and must be handled individually. In addition, the information and feasible options for each site may also vary, and the Diversion Authority will respect both when developing the appropriate mitigation for each cemetery. Consideration for impacts associated with floods larger than the 100-year flood event will be made when developing final mitigation decisions. Those considerations should include adequate design, technical feasibility, and cost.

#### 3.10.3.5 Organic Farm Mitigation

The PRAM Plan (Appendix F) outlines proposed mitigation for traditional and organic agricultural lands. For traditional farmland in the upstream mitigation area, the Project will need to obtain a flowage easement on the property. For organic farmland, there is a chance that flooding could result in loss of organic certification, which requires three to five years to establish. To address these organic farm impacts, the Diversion Authority has developed an Organic Farmland Acquisition Plan.

#### **Organic Farmland Acquisition Plan**

The Diversion Authority proposes offering early acquisition of organic farmlands in the upstream mitigation area so that the organic farmers would have the opportunity to establish organic certification on new lands outside of the upstream mitigation area well in advance of Project operations. Upon acquisition of existing organic farmland, the Diversion Authority would enter into a rental agreement with the current organic farm operator to rent the existing organic farmland during the timeframe in which the organic certification is being established on new lands, which is typically three to five years.

As described above in section 3.10.2.2, there are four organic farming operations within the vicinity of the upstream mitigation area of the Project, two of which will be newly-inundated under Plan B.

If desired by the organic farmland property owner, the Diversion Authority would initiate the Organic Farmland Acquisition process by ordering an appraisal of the property. The appraisal would be prepared following state and federal rules for valuing property rights, and the appraisal would establish the minimum value for acquiring the property in fee title. Representatives from the Diversion Authority would present the appraisal and initial purchase offer to the property owner for consideration and to begin negotiations. The purchase agreement would be structured to allow a 1031 type tax exchange transaction.

The Diversion Authority would attach a flowage easement to the property upon acquisition. The Diversion Authority would engage its farmland management firm to develop a farmland rental

agreement with the organic producer. Ultimately, after allowing sufficient time for the organic producer to establish new organic certified farmland, the Diversion Authority would conduct a public sale of the property.

If the organic farmland owner declines to participate in this program, the typical land mitigation approach would be used for the organic farmlands.

#### 3.10.3.6 Flowage Easement Value

The Diversion Authority is currently creating a Flowage Easement Valuation Study that will help gather data for establishing flowage easement values. Establishing appropriate values for flowage easements depends on the final configuration of the Project, which includes defining the exact location of the Upstream Mitigation Area, further detailed technical analysis, hydraulic modeling, and permitting. The Diversion Authority commissioned Phase 1 of a customized flowage easements valuation study in December 2017. Phase 1 of the flowage easement valuation study is a research and development effort with an expected delivery date of August 31, 2018.

Phase 1 of the Flowage Easement Valuation Study includes researching land sales in the Red River Valley and from other markets across the country. The research of land sales includes finding sales of land with and without flood risk so that a "matched pairs" analysis can be conducted to determine the extent that flooding risk changes the value of the sale. In addition, due to the amount of data and the numerous variables that impact land values, a computer model will be created to assist the appraisal team to isolate market factors that cause a differentiation of value. The computer model will also incorporate hydrological data from various flood events and agronomic data such as seasonal planting times.

The Phase 1 study is being conducted prior to final definition of the Project location, boundaries, and operation of the Property Rights Area. Phase 1 of the study was commissioned to proceed in a parallel timeframe to the development of Project refinements and permitting reviews. Future phases of the Flowage Easements Valuation Study are expected to incorporate the final hydraulic modeling and design of the Project, and will allow the Diversion Authority to provide an easement valuation unique to each parcel. It is expected that future phases will be commissioned if Plan B is confirmed.



## 4.0 Cumulative Potential Effects

#### 4.1 CUMULATIVE POTENTIAL EFFECTS: PLAN B UPDATES

Cumulative potential effects (CPE) are environmental or social effects that result from the proposed project in conjunction with other projects in a given area. The effects from any one project may be small; however, the aggregated effects from all the projects together may be significant. (Minn. R. 4410.0200, subpart 11a.) This chapter builds off the CPE analysis that was conducted as part of the 2016 Final EIS. The extent of the CPE update is an evaluation of reasonably foreseeable projects that could potentially have environmental interactions with the proposed Project and descriptions of CPE that have changed due to identification of different reasonably foreseeable projects. Portions of the 2016 Final EIS that do not require updates include:

- Differences between state and federal CPE requirements
- Minnesota CPE analysis methodology
- Environmental Resource Categories that are analyzed for CPE
  - Aquatic Habitat
  - Wildlife Resources
  - Fish Passage/Biological Connectivity
  - Cultural Resources
  - Socioeconomics
  - Stream Stability
  - Hydrology and Hydraulics
  - Wetlands

#### 4.1.1 Proposed Reasonably Foreseeable Projects

The 2016 Final EIS identified five reasonably foreseeable projects as part of the CPE evaluation:

- Wolverton Creek Restoration and Sediment Reduction Project.
- Manston Slough Wildlife Pool Management.
- Cass County Drain 21 Improvements.
- Cass County Drain 45 Improvements.
- Cass County Drain 30 Channel Improvements.

The Wolverton Creek Restoration and Sediment Reduction Project is the only reasonably foreseeable project identified in the 2016 Final EIS that has not been completed. For this Supplemental EIS, the other four projects will not be included for evaluation of CPE, as these projects now represent the existing environment.

The Diversion Authority reached out to other jurisdictions within the Project Area to identify if there are any new reasonably foreseeable projects that need to be included for this updated CPE. This effort only identified one reasonably foreseeable project by the Buffalo-Red River Watershed District (BRRWD). The BRRWD has received an improvement petition for Clay-Wilkin Judicial Ditch (J.D.) No. 1. The improvement would begin at the outlet of the main ditch into Wolverton Creek in Section 27 of Holy Cross Township and proceed upstream for approximately 3.2 miles ending in Section 30 of Alliance Township. It is anticipated that this project could be built in 2019.

The lack of reasonably foreseeable projects identified by this effort could be the result of local engineering staff or others contacted not fully understanding how environmental effects from a different types of projects can interact.

DNR determined that planned projects within the cities of Fargo and Moorhead to address flood risk constitute reasonably foreseeable projects subject to cumulative potential effects analysis.

**Table 4-1 Reasonably Foreseeable Projects** 

| Reasonably Foreseeable       | Project Location                      | Applicable Environmental |
|------------------------------|---------------------------------------|--------------------------|
| Project                      |                                       | Impact Category          |
| Wolverton Creek Restoration  | Holy Cross Township, Clay County; and | Hydrology                |
| and Sediment Reduction       | Wolverton Township, Roberts           | Stream Stability         |
| Project                      | Township, and Mitchell Township,      | Wetlands                 |
|                              | Wilkin County                         | Fish Passage             |
|                              |                                       | Wildlife Resources       |
|                              |                                       | Cultural Resources       |
|                              |                                       |                          |
| J.D. No. 1 Improvements      | Holy Cross and Alliance Townships,    | Hydrology                |
|                              | Clay County                           | Stream Stability         |
|                              |                                       | Wetlands                 |
|                              |                                       | Socioeconomic            |
| In-town Flood Risk Reduction | Cities of Fargo and Moorhead          | Hydrology                |
| Projects                     |                                       | Socioeconomics           |

Source: Diversion Authority

#### 4.1.1.1 Wolverton Creek Restoration and Sediment Reduction Project

Wolverton Creek is the outlet for numerous ditch systems and drainage systems that contributes to high sediment loading and increased turbidity in the Red River. The BRRWD, with cooperation from Clay and Wilkin County Soil and Water Conservation Districts and Minnesota Board of Water and Soil Resources (BWSR), has been planning and developing the Wolverton Creek Restoration and Sediment Reduction project (Wolverton Project) over the past several years.

The intent of the Wolverton Project to is to reduce erosion and sedimentation along the portions of the restored stream channel and areas downstream. The Wolverton project would be a restoration of Wolverton Creek from United States (U.S.) Highway 75 upstream to the east boundary of Section 17, Township 135 North, Range 47 West (Mitchell Township), Wilkin County. The Wolverton project includes channel restoration to stabilize slopes and establish vegetation, side inlet sediment controls on gullies and ditches, buffer strips, channel grade control, and instituting conservation tillage programs, all to reduce erosion and sedimentation.

The BRRWD received the work in public waters permit from the DNR early in 2015 and expected to start construction in 2018.

#### 4.1.1.2 J.D. No. 1 Improvement Project

The petition received by the BRRWD identifies the location and need for the J.D. No. 1 Improvement Project. The proposed drainage improvement would be for that portion of the main ditch located in Sections 25, 26 and 27, Holy Cross Township, Clay County, T137N, R40W, and the West ½ of Section 30, Alliance Township, Clay County, T137N, R47W. The proposed improvement would be approximately 16,833 feet beginning at Wolverton Creek and continuing upstream (within the ditch) to the east where the main drain meets with Branch No. 1 of Clay-Wilkin J.D. No. 1

#### 4.1.1.3 In-town Flood Risk Reduction Projects

The Diversion Authority has identified the following flood risk reduction projects that are planned, but not constructed:

#### <u>Fargo</u>

- Drain 27 inlet culvert replacement
- North Side Protection Drain 10
- Royal Oaks Levee
- Elm Circle
- Riverwood
- Woodcrest
- Oak Grove
- 1-29 Ditch
- Oakcreek, Copperfield Court
- Belmont
- Harwood, Hackberry, River Drive gaps
- 64<sup>th</sup> Ave Borrow Pit/Bison Meadows
- Rosewood
- Estimated \$46,000,000 in Stormwater Lift Station Improvements

#### Moorhead

- North Moorhead
- Moorhead Center Mall Sanitary Lift Station #2
- 1<sup>st</sup> Avenue North Levee
- Riverview Circle
- Estimated \$48,000,000 in Stormwater Lift Station Improvements

#### 4.2 CUMULATIVE POTENTIAL EFFECTS

The 2016 Final EIS included the following environmental impact categories for the CPE evaluation:

- Fish Passage and Biological Connectivity
- Cultural Resources
- Socioeconomics
- Stream Stability

- Wildlife Resources
- Hydrology and Hydraulics
- Wetlands

These environmental impact categories represent environmental effects from the proposed Project that may have interacted with environmental effects from the five reasonably foreseeable projects identified in the 2016 Final EIS. The interaction of CPE between the previously-proposed Project and the Wolverton Creek Restoration project is different than the interaction of CPE between Plan B and the Wolverton Creek. The previously-proposed Project had the Red River Control Structure (RRS) downstream of the confluence of Wolverton Creek and the Red River. This would have resulted in portions of the Wolverton Creek being inundated during Project operations. Plan B proposes the RRS upstream of the Red River/Wolverton Creek confluence and the Project also includes an Eastern Tieback Embankment from the RRS that would prevent Red River flood water from flowing overland into the bottom several miles of Wolverton Creek. The Eastern Tieback Embankment also intersects Wolverton Creek where a non-gated culvert structure is proposed to allow flows from Wolverton Creek to enter the Benefitted Area.

The change in proposed Project interaction with the Wolverton Project and the addition of J.D. No. 1 Improvement Project require another assessment of environmental impact categories from Plan B that could interact with these two reasonably foreseeable projects. The nature of these water resource restoration and drainage improvement projects would likely have environmental effects associated with fish passage and biological connectivity, stream stability, wildlife resources, hydrology and hydraulics, and wetlands. For this SEIS, the environmental categories of fish passage and biological connectivity, stream stability and wildlife resources have been combined into one category called Aquatic and Terrestrial Resources.

The Wild Rice River Structure (WRRS) and the Wolverton Creek non-gated culvert structure create a cumulative potential effect to fish passage and biological connectivity for these water courses. As identified in Chapter 3, the estimated velocities through these structures at flood events below 21,000 cfs have the potential to limit or prevent upstream passage. There are also existing road crossings near the proposed structures that have increased velocities, which would be estimated to increase after Project construction. An approximate 8,000-foot section of the Wild Rice River would have the I-29 crossing, the WRRS and the Section 10/11 township road crossing all with estimated water velocities over 2.5 ft/second during a 10-year flood event. An approximate 10,000-foot section of Wolverton Creek would have the 170<sup>th</sup> Avenue crossing, Wolverton box culverts (Eastern Tieback Embankment) and 180<sup>th</sup> Avenue crossing all with estimated water velocities over 3 ft/second during a 10-year flood event. The combined effect of these features could create multiple difficulties for fish passage and biological connectivity for each of these water courses.

#### 4.2.1 Aquatic and Terrestrial Resources

Plan B would have long term impacts to aquatic habitat, stream stability, fish passage and biological connectivity. The Wolverton Project may have short, negative impacts to these same resources during project construction, however the timing of the Wolverton Project is such that all construction would be complete before any Plan B impacts begin. After construction, it is anticipated that the Wolverton Project would be beneficial to aquatic habitat, stream stability, fish passage and biological connectivity. As such, it is unlikely these benefits would combine with Plan B impacts to either exacerbate or alleviate impacts. The portions of the Wolverton Project upstream of the Eastern Tieback Embankment could receive additional flood inundation during project operations, which would result in additional

sedimentation within Wolverton Creek. The placement of the Plan B non-gated culvert structure in Wolverton Creek could undermine some of the aquatic habitat, stream stability, fish passage and biological connectivity benefits of the Wolverton Project.

The J.D. No. 1 Improvement Project is not anticipated to result in direct impacts to aquatic habitat, stream stability, fish passage or biological connectivity.

#### 4.2.2 Hydrology and Hydraulics

Plan B operations would significantly change the hydrology and hydraulics of flood events in the Project Area. The Wolverton Project is not anticipated to result in any changes to hydraulics or hydrology during flood events when Plan B would operate. Smaller flood events may be see a change in hydrology because the Wolverton Project would create additional riparian buffers and other features to slow the discharge of water to Wolverton Creek. The J.D. No.1 Improvement Project would expand drainage from its stretch of the landscape into Wolverton Creek. This could change hydrology in Wolverton Creek. The degree of change would not likely be significant, especially when compared to the degree of change that would occur during Plan B operation. The J.D. No. 1 Improvement Project could result in additional water entering the Plan B Benefitted Area during project operation. The In-town Flood Risk Reduction Projects include construction or enhancement of levees that would affect the hydraulics of floodwaters through town. For purposes of this Supplemental EIS, those areas were assumed to have emergency measures in place, so the hydraulics analyzed are not materially different than would be the case with these in-town projects in place.

#### 4.2.3 Wetlands

Plan B would result in a direct impact to hundreds of acres of wetland and potential additional indirect wetland impacts due to inundation from project operation. The Wolverton Project is not anticipated to have negative long-term wetland impacts. The J.D. No. 1 Improvement Project could result in direct and indirect wetland impacts from construction and draining of wetlands near its project area. The potential wetland impact from the J.D. No. 1 Improvement Project would be very small compared to the Plan B wetland impacts. It is not anticipated that wetland impacts from the combined Plan B and J.D. No. 1 Improvement Project would be any more exacerbated than the Plan B impacts alone.

#### 4.2.4 Socioeconomics

In-town Flood Risk Reduction Projects would involve land acquisition to allow a flood stage of 37 feet through town. One hundred-eleven (111) properties would need to be acquired within the Cities of Fargo and Moorhead. These landowners would receive fair-market value for their property, but there could be some limited economic impact depending on the existing use of the property. The social impact of losing property is probably the larger portion of the impact for these projects.

#### 4.3 SUMMARY

The size, scale and magnitude of Plan B is such that environmental impacts from other reasonably foreseeable projects are minor in comparison. The addition of environmental effects from other projects combining with Plan B effects results in minor potential increases to the resources being affected. No potentially affected resources were identified as being particularly susceptible to the minor additional environmental effects from the other identified projects combining with Plan B effects.

| Page Intentionally Left Blank |
|-------------------------------|
|                               |
|                               |
|                               |
|                               |
|                               |
|                               |
|                               |
|                               |
|                               |
|                               |
|                               |

# 5.0 Comparison of Alternatives

This chapter compares the impacts and/or benefits of the No Action Alternative (with Emergency Measures) to the previously-proposed Project and Plan B. These three alternatives were selected to provide a more consolidated description of differences between current conditions (i.e., the No Action Alternative (with Emergency Measures)), the previously-proposed Project and Plan B. More importantly, these three alternatives were selected to assist with the 2018 permit application decision.

The DNR is not required to name a "preferred alternative" in this document. Rather, the purpose of environmental review is to provide information to the public and units of government on the environmental impacts of a project before approvals or necessary permits can be issued. After projects are completed, unanticipated environmental impacts can be costly to undo, and environmentally-sensitive areas can be impossible to restore. Environmental review creates the opportunity to anticipate and correct these problems before projects are built (EQB, 2015). While the EIS must be used as a guide, the summary information presented in this chapter will add utility to the document as a guide in issuing, amending, and denying permits and carrying out other governmental responsibilities to avoid or minimize adverse environmental effects and to restore and enhance environmental quality.

The Comparison of Alternatives (Table 5-1) also serves the purposes of Minnesota Statutes 2008, section 116D.04, subdivision 6 that states:

"Subdivision 6. Prohibitions. No state action significantly affecting the quality of the environment shall be allowed, nor shall any permit for natural resources management and development be granted, where such action or permit has caused or is likely to cause pollution, impairment, or destruction of the air, water, land or other natural resources located within the state, so long as there is a feasible and prudent alternative consistent with the reasonable requirements of the public health, safety, and welfare and the state's paramount concern for the protection of its air, water, land and other natural resources from pollution, impairment, or destruction. Economic considerations alone shall not justify such conduct."

Permitting authorities can use Table 5-1 to get a general sense of which alternative poses fewer environmental consequences and greater social and/or economic benefit. Details of bulleted items in Table 5-1 can be referenced and reviewed in Chapter 3 (both the FEIS and SEIS) under the respective topic subsection (Chapter 3 subsections listed under each topic name in the table). When weighing information, Minnesota Statute directs that economic considerations alone shall not be used a basis to deny or grant a permit. Similarly, environmental impacts should be taken in context when making the judgment of which alternative to permit. When considering permit conditions, permittees should also reference Chapter 6—Effectiveness of Proposed Mitigation Measures, which identifies additional proposed mitigation measures that could reasonably eliminate or minimize environmental impacts of Plan B.

#### 5.1 COMPARISON NOTE

Table 5-1 presents data using two different hydrologic models. A SEIS is intended to supplement data included in a previous Final EIS, so the data presented below for the previously-proposed Project presents impact numbers obtained from the 2016 Final EIS, which relied on the Expert Opinion Elicitation Panel (EOEP) hydrology. Data presented for the No Action Alternative (with Emergency Measures) and Plan B relied on the updated Period of Record (POR) hydrology. Using the POR hydrology is a lower 100-year event that what was used to evaluate the previously-proposed Project in the 2016 Final EIS.

Since the 2016 permit application for the previously-proposed Project was denied, DNR determined those impacts did not require updating. Thus, comparisons of impacts should be understood as estimated and be used as a general guide only. For the purposes of the pending 2018 permit application decision, DNR would only compare Plan B to other reasonable alternatives, which given the lack of other reasonable alternatives (see Chapter 2 and Appendix B for reasoning), would be the No Action Alternative (with Emergency Measures). The previously-proposed Project is not evaluated in this SEIS and only included for informational purposes.

Table 5-1 Summary of Environmental and Socioeconomic Effects for previously-proposed Project, Plan B and No Action Alternative (with

**Emergency Measures)** 

| Topic   | Previously-proposed Project (based on EOEP hydrology, 100-year flood, unless otherwise noted)  | Plan B (based on POR hydrology, 100-year flood, unless otherwise noted)   | No Action Alternative (with Emergency Measures) (based on POR hydrology, 100-year flood)  |
|---|--|---|---|
| Hydrology and<br>Hydraulics<br>(see Section 3.2)                  | <ul> <li>118,513 total inundated acres in Project Area (includes base flooding).</li> <li>20,461 acres newly-inundated in Project Area, 100-year flood.</li> <li>72,924 acres protected from inundation in Project Area.</li> <li>Flows through town to River Stage (RS)35.</li> </ul>   | Similar to previously-proposed Project, with the following differences:  123,954 total inundated acres in Project Acres (includes base flooding).  12,049 acres newly-inundated in Project Area (3,677 acres in MN and 8,372 acres in ND).  56,882 acres protected from inundation in Project Area.  A non-gated culvert structure crossing Wolverton Creek.  Increased flows through town from RS35 to RS37. | <ul> <li>168,786 total acres inundated in Project Area.</li> <li>No new dams, aqueducts, channel abandonments, or culverts.</li> <li>No flood risk transfer.</li> </ul> |
| FEMA Regulations<br>and the CLOMR<br>Process<br>(see Section 3.3) | <ul> <li>Areal extent of 100-year flood inundation required for Project operation in the staging area would be mapped as floodway. Any additional flood inundation area beyond the staging area but within the FEMA revision reach would be mapped as floodplain.</li> <li>A FEMA-approved Conditional Letter of Map Revision (CLOMR) would be required.</li> <li>After Project completion, a Letter of Map Revision (LOMR) would be submitted.</li> </ul> | Same as under Proposed Project, with the following difference:     Comstock would not need their maps revised.  | No Existing FEMA mapped<br>flood risk would apply.<br>Additional flood damage<br>reduction projects or flood<br>assessments could result in<br>FEMA map revisions.      |

| Topic                         | Previously-proposed Project (based on EOEP hydrology, 100-year flood, unless otherwise  | Plan B (based on POR hydrology, 100-year   | No Action Alternative (with<br>Emergency Measures)  |
|-------------------------------|---|--|---|
|                               | noted)  | flood, unless otherwise noted)   | (based on POR hydrology, 100-year<br>flood)   |
| Wetlands<br>(see Section 3.4) | <ul> <li>1,820 wetland acres directly impacted from diversion channel, connecting channel, excavated material berms, shallow drainage ditches outside berms, tieback embankments, roads, control structures, and OHB ring levee (1,820 acres; mostly seasonally flooded basin types).</li> <li>Direct Wetland Impact from Comstock Levee (estimated to be less than 5 acres).</li> <li>Direct wetland impact from Drayton Dam Mitigation Project (0.5 acres).</li> <li>Indirect and temporary impacts to 151 (estimated) acres in inundated areas.</li> <li>Indirect impact by changing wetland function/type from Rush/Lower Rush River bisect.</li> </ul> | <ul> <li>Similar to previously-proposed Project, with the following differences:         <ul> <li>1,716 acres of direct wetland impact.</li> <li>The estimate for wetland impact from the diversion channel was reduced by 2 acres due to a change in the method of calculation.</li> <li>Wetland impacts from Dam/Southern Embankment 244 acres (about 36 acres reduction).</li> <li>Indirect wetland impact of 253 acres (about 100 more; difference may be influenced by different methodology for estimation).</li> <li>Forest impacts and mitigation have been removed from wetlands impact and mitigation. Addressed separately.</li> <li>No Comstock Ring Levee needed, therefore, those acres would not be impacted.</li> <li>Impacts from Drayton Dam are uncertain, as that piece of mitigation is not committed.</li> </ul> </li> </ul> | Emergency measures could result in some indirect wetland impact from additional inundation. |

| Topic   | Previously-proposed Project (based on EOEP hydrology, 100-year flood, unless otherwise noted)  | Plan B<br>(based on POR hydrology, 100-year<br>flood, unless otherwise noted)   | No Action Alternative (with<br>Emergency Measures)<br>(based on POR hydrology, 100-year<br>flood) |
|---|--|---|---|
| Aquatic and Terrestrial Resources (see Section 3.5) | <ul> <li>Inundation Area: direct impact by increased depth and duration of flooding. Increased duration could reduce soil bank strength and be more prone to collapse. Increased sedimentation would occur incrementally over decades. If flood inundation extends into the growing season, plants are likely to be stressed, which could make them susceptible to disease and insect infestations.</li> <li>Rush/Lower Rush Rivers: potential aggradation from sediment in abandoned river sections.</li> <li>Control Structures: Increases potential for bed and channel scour.</li> <li>Aquatic Habitat Impact: 49 acres.</li> <li>Direct loss of river channel to Rush and Lower Rush Rivers: 2.3 and 2.7 miles, respectively.</li> <li>Direct impact: 62 acres forested wetland.</li> <li>Direct impact: 70 acres upland forest.</li> </ul> | <ul> <li>Similar to previously-proposed Project, with the following differences:         <ul> <li>Limiting operation to flows above 21,000 cfs reduces potential for stream stability impacts.</li> <li>Limiting operation to flows above 21,000 cfs reduces potential fish passage impacts due to hydrology alteration.</li> <li>A non-gated culvert structure increases potential impact to biological connectivity due to high velocities.</li> <li>Aquatic Habitat Impact decreases to 44.1 acres.</li> <li>Direct impact to all forests decreases to 124 acres.</li> </ul> </li> </ul> | Aquatic and Terrestrial<br>Resources would remain<br>similar to existing conditions.              |
| Cultural Resources<br>(see Section 3.6)             | Upstream Inundation Area—11 cemeteries with varying level of impact.   | <ul> <li>Upstream Inundation Area—5         cemeteries with varying level of         impact.</li> <li>The extent of inundation would         result in different impacts.</li> </ul>  | Upstream Inundation Area—     7 cemeteries with varying level of impact.                          |

| Topic                               | Previously-proposed Project (based on EOEP hydrology, 100-year flood, unless otherwise noted)  | Plan B<br>(based on POR hydrology, 100-year<br>flood, unless otherwise noted)   | No Action Alternative (with<br>Emergency Measures)<br>(based on POR hydrology, 100-year<br>flood) |
|-------------------------------------|--|---|---|
| Infrastructure<br>(see Section 3.7) | <ul> <li>Impacts to infrastructure include severed roadways by the diversion channel, roadway alterations, reconstruction, and rerouting, and raised roadways to higher elevations to provide access during flooding, as well as potential detours and rerouting of existing service routes.</li> <li>The Western Tieback in North Dakota would impact four roads.</li> <li>The tieback embankment in Minnesota would impact five roads.</li> <li>Traffic patterns, primarily within the staging area, would permanently change.</li> <li>Interstate Highway 29 and United States (U.S.) Highway 75 would be elevated to maintain traffic routes during high flows while in operation. The BNSF Moorhead Subdivision Rail Line would also be raised to a higher elevation. Except for OHB and Comstock ring levee access roads, all other roadways in the inundation areas would be allowed to flood.</li> <li>Flood impacts to BNSF mainline operations through the Benefited Area would be minimized.</li> <li>OHB Levee construction would impact Cass County Highway 81, Cass County road 18, and Cass County Highway 25.</li> <li>Comstock Levee would require Clay County Highway 2 to be raised to a higher elevation.</li> </ul> | <ul> <li>Similar to previously-proposed Project, with the following differences:</li> <li>Comstock Ring Levee is not required, thus no impact to Clay County Highway 2.</li> <li>U.S. Highway 75 would not need to be raised.</li> <li>BNSF Railroad would not need to be raised.</li> <li>6 additional roads would be impacted in Clay and Cass Counties.</li> <li>Cass Rural Water Users District water treatment plant (near St. Benedict's) would be impacted.</li> </ul> | Infrastructure impacts would remain similar to existing conditions.                               |

| Topic   | Previously-proposed Project (based on EOEP hydrology, 100-year flood, unless otherwise noted)   | Plan B<br>(based on POR hydrology, 100-year<br>flood, unless otherwise noted)  | No Action Alternative (with<br>Emergency Measures)<br>(based on POR hydrology, 100-year<br>flood) |
|---|---|--|---|
| Land Use Plans and<br>Regulations<br>(see Section 3.8)                                      | <ul> <li>Under Project conditions, upstream flooding would discourage development in inundated areas.</li> <li>The Project may not be consistent with Comprehensive Plan goals to facilitate traffic movement for the Townships of Mapleton, Pleasant or Warren.</li> <li>The Project may not be consistent with Pleasant Township's zoning ordinance to "protect public health, safety, morals, comfort, convenience, prosperity and general welfare."</li> <li>The Project may not be consistent with Holy Cross Township's interim ordinance establishing a moratorium on water impoundment projects.</li> <li>Project construction and operation may require various LGU approvals, Conditional Use Permits, review of floodplain maps, and zoning amendments.</li> </ul> | <ul> <li>Similar to previously-proposed<br/>Project, with the following<br/>differences:         <ul> <li>Less inundation impact to<br/>potential land uses in Richland<br/>and Wilkin Counties.</li> <li>Reduced protection of<br/>undeveloped floodplain in the<br/>benefitted area.</li> </ul> </li> </ul>                        | Land uses proposed would<br>need to comply with existing<br>floodplain regulations.               |
| Minnesota Dam Safety and Work in Public Waters Regulations and Permitting (see Section 3.9) | Dam Safety and Work in Public Waters permits required.  | <ul> <li>Similar to previously-proposed         Project impacts, with the         following differences:         <ul> <li>A non-gated culvert structure                 would be included in the                 permit decision.</li> <li>Potential Dam breach would                 affect different areas.</li> </ul> </li> </ul> | No high hazard dam. No permits required.  |

# Socioeconomics (see Section 3.10)

- Estimated cost \$1.79 billion.
- 828 Damaged Structures, 100-year: 511 (62%) in ND and 317 (38%) in MN.
- 230 parcels impacted, 100-year: 163 (71%) in ND and 67 (19%) in MN.
- Estimated average residual annual damage: \$10 million, a reduction over Base No Action in ND and MN of 84% and 38%, respectively.
- Estimated Cost of Land Acquisition and Damages: \$265,022,680.
- Average annual disruption cost from loss of building function to ND and MN are \$1 million and \$0 million, respectively.
- Average annual relocation costs to ND and MN are \$8 and \$1 million, respectively.
- Flood insurance costs reduced by 17,714 structures in F-M urban area.
- Average annual business losses in ND and MN are \$183 million and \$18 million, respectively.
- Social disruptions in the upstream inundation area.
- Potentially reduced tax revenue, student populations and property tax base in upstream inundation areas.
- Buyouts, relocations and non-structural measures could cause stress for those residents.
- Property owners in inundated areas could experience loss of income and property value.
- Temporary construction disruptions for residents behind community ring levees (e.g., OHB ring levee).
- Indirect impact to residents regarding perception of living behind a community levee.
- Due to the additional flood risk of the Project,
   Comstock residents would be expected to experience higher levels of stress and anxiety than they do under the baseline condition.
- Flooding could reduce the economic vitality of Comstock as businesses might relocate to other areas not prone to flooding.

- Similar to previously-proposed Project impacts, with the following differences:
  - Economic and costs were not reevaluated for Plan B.
  - 698 Damaged Structures, 100-year: 519 (74%) in ND and 179 (26%) in MN.
  - 405 parcels impacted, 100year: 284 (70%) in ND and 121 (30%) in MN.
  - Approximately 474 acres of inundation to organic farms (between 2 organic farms; represents about 11% of the total organic farm acreage) impacted by Project.
  - Comstock would not need a ring levee.
  - Under a 100-year event for Plan B, Minnesota experiences 27% of the inundation and North Dakota experiences 73%.

- 539 Damaged Structures, 100-year: 413 (77%) in ND and 126 (23%) in MN.
- 411 parcels impacted, 100year: 283 (69%) in ND and 128 (31%) in MN.
- 516 acres of inundated organic farmland (represents about 12% of the total organic farm acreage)
- Under a 100-year event, Minnesota experiences 23% of the inundation and North Dakota experiences 77%.

| Topic | Previously-proposed Project (based on EOEP hydrology, 100-year flood, unless otherwise                 | Plan B<br>(based on POR hydrology, 100-year | No Action Alternative (with<br>Emergency Measures) |
|-------|--|---|--|
|       | noted)   | flood, unless otherwise noted)              | (based on POR hydrology, 100-year flood)           |
|       | The Comstock ring levee may restrict future  |   |  |
|       | development due to the increased flood risk in and   |   |  |
|       | around the area. Fiscal requirements and resources   |   |  |
|       | of school districts would be both positively and negatively affected by the Project.                   |   |  |
|       | Construction and operation could impact drinking   |   |  |
|       | water wells.   |   |  |
|       | Construction and operation could impact newly  |   |  |
|       | inundated septic systems with a modification cost of   |   |  |
|       | \$15-20,000 each (residential).  |   |  |
|       | Construction of new insurable structures in FEMA   |   |  |
|       | Revision Reach would be limited.   |   |  |
|       | <ul> <li>Existing farm buildings in staging area and FEMA</li> </ul>                                   |   |  |
|       | Revision Reach would not be compatible with  |   |  |
|       | flooding.  |   |  |
|       | Potential for grain and livestock feed spoilage in   |   |  |
|       | inundated areas.   |   |  |
|       | Approximately 2,200 acres of inundation to organic forms: (hotuson 4 organic forms: about 50% overall) |   |  |
|       | farms (between 4 organic farms; about 50% overall organic farm land) impacted by Project.              |   |  |
|       | Construction and operation would reduce stress and   |   |  |
|       | threats to life/safety associated with flood fighting in   |   |  |
|       | protected and mitigated areas.   |   |  |
|       | MN is affected socially and economically by flooding   |   |  |
|       | in Fargo (loss of employment or income).   |   |  |
|       | Operation and maintenance of the Project is  |   |  |
|       | expected to provide employment opportunities.  |   |  |
|       | Flooding in the staging area has the potential to limit  |   |  |
|       | or affect access to emergency services to those in the   |   |  |
|       | area.  |   |  |

Page Intentionally Left Blank

# 6.0 Proposed and Recommended Mitigation and Monitoring

Minnesota Rules, part 4410.2300 states that the Environmental Impact Statement (EIS) must include mitigation measures that could reasonably eliminate or minimize any adverse environmental, economic, employment, or socioeconomic effects of the Project. The mitigation and monitoring proposed by the USACE and Diversion Authority was evaluated in the Diversion Authority's 2016 permit application. The findings of fact for the 2016 permit application identified insufficient mitigation as a reason, among others, for the permit application denial. The 2018 permit application proposes different mitigation and monitoring (see Appendices F and G). Proposed mitigation would be a combination of USACE and Diversion Authority responsibilities. The environmental mitigation and monitoring is located within the USACE's Adaptive Management and Monitoring Plan (Appendix G). Other proposed mitigation can be found in the Diversion Authority's Property Rights Acquisition and Mitigation Plan (Appendix F).

This chapter includes a description of major differences between the 2016 and 2018 Mitigation and Monitoring plans and proposals, and an evaluation of updated mitigation and monitoring sufficiency. Where needed, additional mitigation and monitoring measures were developed by technical and subject matter experts and are provided for consideration by the Diversion Authority, USACE and regulators. This comparison can help regulators determine if previous concerns about mitigation sufficiency have been addressed with the new proposals.

Table 6-1, below, organized by impact area, summarizes the major differences between the 2016 and 2018 Mitigation and Monitoring plans and proposals and provided recommended additional mitigation and monitoring identified during the development of this SEIS.

Table 6-1 Mitigation and Monitoring; Major Differences Between the 2016 and 2018 Proposals, and SEIS Recommendations

| Impact                                  | 2016 Proposed Mitigation and Monitoring   | 2018 Proposed Mitigation or Monitoring  | SEIS Recommended Mitigation and Monitoring   |
|---|---|---|--|
| Structure Impacts up to 100-year        | Based on depth and location: acquisition, relocation, or evaluated for non-structural measures.   | No Change.  | No additional recommendations or requirements at this time.  |
| Structure Impacts greater than 100-year | The FEMA/USACE Coordination Plan did not address mitigation above the 100-year flood event  | The Diversion Authority proposes to obtain property rights up to the maximum pool elevation (i.e., above the 100-year). (PRAM Plan, Appendix F)                             | Rights or interests would need to be acquired prior to impactful activities.   |
| Land Impacts greater than 100-year      | The FEMA/USACE Coordination Plan did not address mitigation above the 100-year flood event.   | The Diversion Authority proposes to obtain property rights up to the maximum pool elevation (i.e., above the 100-year). (PRAM Plan, Appendix F)                             | Rights or interests would need to be acquired prior to impactful activities.  Zone 5 Mitigation in MN must follow State Takings Law. |
| Land Impacts up to 100-<br>year         | The FEMA/USACE Coordination Plan did not address mitigation above the 100-year flood event. EIS Recommendations at the time included providing supplemental crop insurance, providing private land debris clean-up assistance, early-buy out options, and considering "loss of going concerns". | The 2018 Plan includes a supplemental crop insurance plan, provides for private land debris clean-up assistance, and includes early buy-out options. (PRAM Plan, Appendix F | Flowage easements must consider "Going Concerns" for Minnesota businesses per Minnesota Constitution.                                |
| Organic Farms                           | In the 2016 Plan, the FEMA/USACE<br>Coordination Plan proposed flowage<br>easements.  | The 2018 Plan includes an Organic Farm Acquisition Program. (PRAM Plan, Appendix F)   | No additional recommendations or requirements at this time.  |

| Impact           | 2016 Proposed Mitigation and Monitoring  | 2018 Proposed Mitigation or Monitoring  | SEIS Recommended Mitigation and Monitoring   |
|------------------|--|---|--|
| Cemeteries       | The 2016 Plan did not commit to proposed cemetery mitigation measures beyond federal requirements for flowage easements in the staging area.   | The 2018 Plan extends flowage easements to cemeteries outside the staging area and within the property rights area. The Diversion Authority will also provide post-operation clean-up assistance for cemeteries, and pending future discussions, would commit to additional non-structural measures. (PRAM Plan, Appendix F)                              | No additional recommendations or requirements at this time.  |
| Aquatic Habitat  | The 2016 Plan proposed stream restoration and construction of habitat features in constructed channels.  | No specific mitigation commitment. The 2018 Plan identified potential mitigation options including restoration of Bois de Sioux River, Lower Otter Tail River, or Sheyenne River. Various fish passage project and habitat features in constructed channels. (AMMP, Appendix G). Mitigation quantity based on IBI assessment of aquatic habitat impacted. | More robust assessment of habitat impacted to ensure mitigation is suitable. Adopt an alternative method to guide stream habitat mitigation that does not rely upon site specific IBI scores. Commitment to specific mitigation project. |
| Stream Stability | The 2016 Plan relied heavily on stream monitoring and conceptual mitigations (but did not commit). EIS recommendations at the time strongly encouraged more detail and committed language. | The 2018 Plan has not materially changed due to project operations being limited to flood event discharges over 21,000 cfs, which will help reduce stream stability impacts. (AMMP, Appendix G).  | AMMP needs more detail on triggers for action based on monitoring results and identification of adaptations that could be implemented. Wolverton Creek would need to be added to the monitoring program.                                 |

| Impact                                      | 2016 Proposed Mitigation and Monitoring  | 2018 Proposed Mitigation or Monitoring   | SEIS Recommended Mitigation and Monitoring  |
|---|--|--|---|
| Wetland Impacts                             | The 2016 Plan called for 2:1 ratio for floodplain forest impacts. There was no proposed mitigation or monitoring for indirect wetland impacts. EIS recommendations at the time called for a more robust wetland monitoring.  | The 2018 Plan proposes mitigation of direct impacts from diversion channel and OHB levee as required by permit approvals. Wetland bank mitigation or wetland restoration within Clay County is proposed for direct impacts from the Southern Embankment in Minnesota. Monitoring proposed for wetlands indirectly impacted by inundation. (AMMP, Appendix G) | Identify wetlands most likely to be impacted by increased inundation and develop mitigation for acreages and functions of that subset of wetlands.  |
| Fish Passage and<br>Biological Connectivity | The 2016 plan included monitoring fish, macroinvertebrates, and habitat.  Mitigation included removal of the Wild Rice River dam, constructing Drayton Dam fish passage, and creating a sinuous channel in the diversion. EIS recommendations at the time called for greater and more robust monitoring, construction avoidance periods, and considering ways to operate less. | The 2018 Plan removes all of the previous-proposed mitigation for biological connectivity, including Drayton dam fish passage project (due to project operations being limited to flood discharges over 21,000 cfs). This mitigation was replaced with monitoring. (AMMP, Appendix G)  | Maintain Drayton Dam fish passage to mitigate all impacts to fish passage and biological connectivity. Drayton Dam modification should occur prior to or at a minimum concurrent with the Red River Control Structure construction. |
| Public and Private Land<br>Debris           | The 2016 Plan did not provide mitigation for post-operation debris clean-up on private or public lands (e.g., roads, culverts, ditches)  | The Diversion Authority proposes a Debris Clean-up and Repair program for public lands, which allows for reimbursement of clean-up costs. Private land clean-up would include pick-up, but not reimbursement. (PRAM Plan, Appendix F)  | No additional recommendations or requirements at this time.   |

| Impact                  | 2016 Proposed Mitigation and Monitoring   | 2018 Proposed Mitigation or Monitoring | SEIS Recommended Mitigation and Monitoring  |
|-------------------------|---|--|---|
| Permits and Regulations | The USACE has indicated regulations would be followed as required by federal law, and would continue to work with state and local entities for Project implementation. EIS recommendations at the time included "no build zones" downstream of the dam. | No Change.                             | Enhanced land use controls (e.g., "no build zones") downstream of the dam in the benefited area (e.g., the hydrologic shadow of the dam). |

#### 6.1 RECOMMENDED MITIGATION

This section provides additional mitigation and monitoring measures that were developed by technical and subject matter experts and are provided for consideration to the Diversion Authority, USACE and regulators.

#### 6.1.1 Environmental Mitigation

#### 6.1.1.1 Realignment of the Eastern Tieback/Wolverton Creek Crossing

During development of the Draft SEIS, DNR attended an Agency Meeting on September 13, 2018, comprised of representatives from North Dakota Game and Fish, USACE, Diversion Authority, U.S. Geological Survey (USGS), North Dakota State Water Commission (NDSWC), Natural Resources Conservation Service (NRCS), North Dakota Department of Health (NDDoH). The purpose of the meeting was to discuss mitigation and monitoring for the FM Project. During this meeting, it was suggested that the Eastern Tieback Embankment coincide with the alignment of 180<sup>th</sup> Ave at the crossing with Wolverton Creek. As currently proposed, the Eastern Tieback Embankment and culvert at Wolverton Creek are located just north of this road crossing. Due to the restriction in the Creek and associated increased velocities through the culvert, the Eastern Tieback Embankment poses a significant potential impact to fish and aquatic organism passage. This proposed alignment presents additional stressors to aquatic organisms already experiencing passage difficulties with other road crossings. The proximity of the proposed Eastern Tieback Embankment to the road crossing at 180th Avenue is of particular concern for cumulative impacts to biological connectivity and fish passage. Fish may be able to pass high velocities for short bursts, but tire quickly and fail to pass for longer durations of high velocities. The close proximity of approximately 500 feet between the two structures could result in a cumulative effect of eliminating fish migration through this section of stream. Aligning the Eastern Tieback Embankment at Wolverton Creek with 180th Avenue could reduce the cumulative impacts to fish and aquatic organisms on Wolverton Creek by consolidating impacts from the Eastern Tieback Embankment and the roadway into one unified crossing.

This adjustment of the Eastern Tieback Embankment would involve extending the Southern Embankment tie-in approximately 500 feet southward to reach 180<sup>th</sup> Avenue. The Eastern Tieback Embankment would have limited additional impacts to wetlands or other resource features.

Conversations with the Diversion Authority about this modification have indicated they are amenable, and are prepared to work with the road authority.

#### **6.1.1.2** Aquatic Habitat Mitigation Project

In the AMMP, there are two potential projects identified as mitigation for aquatic habitat: the Bois de Sioux and the Lower Otter Tail. An upstream dam affects the Bois de Sioux River; and therefore, restoration potential would be limited. Thus, DNR favors restoration of the Lower Otter Tail River.

#### 6.1.2 Land Use Mitigation

#### **6.1.2.1.1** Development Restrictions

The Diversion Authority maintains that a primary purpose of the proposed project is public safety. DNR agrees with this need. As such, potential threats to safety, particularly downstream of the proposed embankment and within the Benefitted Area, should be mitigated by limiting development in certain areas. As shown in the Dam Safety report, there are some areas downstream of the proposed Southern Embankment that could receive impact greater than 7 ft²/sec in the event of a breach. This area of potential impact should be extrapolated and averaged from the Dam Safety report, and any areas with the potential to receive greater than 7 ft²/sec impact should be set aside as "no build zones."

Additionally, there are some areas within the benefited Benefited Area that currently flood, such as the land between the Red and Wild Rice Rivers, and other land identified in the Southwest Area Storm Sewer Master Plan. These areas should be reevaluated for impacts of the Project change to RS37. Once determined, these areas should be allowed to continue to flood and be set aside as land with restricted development.

Finally, for any areas set aside as "no build" there must be a deed restriction that would forever restrict development in that area.

## 7.0 Consultation and Coordination

#### 7.1 COORDINATION

State and federal agencies have participated in the preparation of the Draft Supplemental Environmental Impact Statement (Draft SEIS). The Minnesota Environmental Policy Act (MEPA) governs the process for evaluating potential environmental and socioeconomic impacts, and mitigation options, proposed for Plan B and its alternatives. Agency representatives relied on MEPA for developing the scope for the Draft SEIS. Following is a description of the core agencies involved.

#### 7.1.1 Minnesota Department of Natural Resources

Staff in the DNR Divisions of Ecological and Water Resources and Fish and Wildlife were involved with the preparation of the Draft SEIS. DNR Division of Ecological and Water Resources provided project management support for the Draft SEIS process which included review and approval of work plans, analyses, impact assessments, and technical reports/memoranda.

#### 7.1.2 Diversion Authority

The Project Proposer is the Flood Diversion Board of Authority (Diversion Authority). The Diversion Authority and its members worked with the USACE on the Fargo-Moorhead Metropolitan Flood Risk Management Plan B. The Diversion Authority, as the Project Proposer, provided data and information used in this Draft SEIS.

#### 7.1.3 United States Army Corps of Engineers

The USACE is working with the Diversion Authority to design and construct Plan B. USACE is also a collaborative partner with DNR in the implementation of MEPA in addition to acting as the lead agency in implementing NEPA requirements for the Project. The USACE assisted in gathering information used in this Draft SEIS.

#### 7.2 PUBLIC INVOLVEMENT

The SEIS scoping process included public notifications and opportunities for the public to learn about and comment on the Plan B Project. On May 21, 2018, the DNR published the SEIS Preparation Notice in the *EQB Monitor*, initiating a 20-day public comment period, the purpose for which was identifying potentially significant environmental effects and determining what issues and alternatives to address in the SEIS. The comment period ended on June 11, 2018. Comments received were considered when making revisions to the issues identified in the Preparation Notice for evaluation of the Draft SEIS.

The Draft SEIS was published on August 27, 2018 and circulated in accordance with the rules and requirements of Minnesota Rules Chapter 4410. The Draft SEIS was distributed to allow for a 30-day public comment period. Written comments were accepted through September 27, 2018. A public information meeting was held on September 13, 2018 at the Courtyard Marriott in Moorhead, Minnesota. Comments received at the public meeting and during the Draft SEIS comment period were considered, and all substantive comments are responded to in Final SEIS Appendix A.

The Final SEIS was published and circulated in accordance with the rules and requirements of Minnesota Rules Chapter 4410. The Final SEIS was distributed to allow for a 10-day public comment period. Comments received on the Final SEIS will be considered in assessing the adequacy of the Final SEIS.

# 8.0 List of Preparers

**Table 8-1 List of Preparers** 

#### 8.1 DEPARTMENT OF NATURAL RESOURCES

| Name           | Environmental Impact Statement (EIS) Role/Area of Expertise and Qualifications  |
|----------------|---|
| Jason Boyle    | State Dam Safety Engineer B.S. University of North Dakota, Civil Engineering; Master of Engineering University of North Dakota, Environmental/Water Resources 18 years of experience  |
| Randall Doneen | Environmental Review Unit Supervisor<br>B.S. Environmental Biology, Humboldt State University<br>25 years of experience   |
| Kate Fairman   | Environmental Review Planning Director B.S. University of Minnesota—Twin Cities in Environmental Science, Emphasis in Soil and Wetland Sciences M.P.A. Minnesota State University – Mankato 11 years environmental permitting and planning experience |
| Kelsey Forward | Floodplain Hydrologist B.S. North Dakota State University, Geology; M.S. University of North Dakota, Geology; Graduate Certificate University of North Dakota, Geographic Information Science 5 years of experience                                   |
| Neil Haugerud  | River Ecologist  B.A. Gustavus Adolphus College, Biology; M.S. South Dakota State University, Wildlife and Fisheries Sciences  12 years of experience   |
| Suzanne Jiwani | Floodplain Mapping Engineer B.S. University of Minnesota, Twin Cities, Civil Engineering; M.S. Colorado State University, Fort Collins, Civil Engineering (Water Resource Engineering) 42 years of experience   |
| Lisa Joyal     | Endangered Species Review Coordinator B.S. University of Montana, Wildlife Biology; B.S. University Montana, Zoology; M.S. University of Maine, Orono, Wildlife Ecology 18 years of experience  |

| Name                | Environmental Impact Statement (EIS) Role/Area of Expertise and Qualifications  |
|---------------------|---|
| Cynthia Novak-Krebs | Environmental Review Intermediate Planner University of Wisconsin-Madison: B.S. Community and Environmental Sociology; M.S. Water Resources Management; |
|                     | M.S. Urban and Regional Planning  1 year environmental review experience  |
|                     | Floodplain Hydrologist  |
| Mary Presnail       | B.S. University of Minnesota, Environmental Science Policy and Management; M.S. University of Minnesota, Natural Resource Science and Management        |
|                     | 6 years of experience   |
|                     | Environmental Assessment Ecologist  |
| Jaimé Thibodeaux    | B.S. University of Wisconsin-Madison, Wildlife Ecology  |
|                     | M.S. Bemidji State University, Biology  |
|                     | 15 years of experience  |
|                     | Project Manager   |
|                     | B.E.D. University of Minnesota—Twin Cities, Landscape   |
| Jill Townley        | Architecture; M.U.R.P University of Minnesota—Humphrey  |
| ,                   | Institute, Urban and Regional Planning (Environmental   |
|                     | Planning)   |
|                     | 12 years of experience  |
|                     | Floodplain Action Hydrologist   |
| Rita Weaver         | B.C.E., University of Minnesota – Twin Cities, Civil Engineering  |
|                     | Certified Floodplain Manager (CFM)  |
|                     | 16 years of experience  |
|                     | Red River Fisheries Biologist   |
| Jamison Wendel      | B.S. North Dakota State University; M.S. University of North Dakota   |
|                     |   |
|                     | 16 years of experience  |

# 8.2 U.S. ARMY CORPS OF ENGINEERS

| Name             | Environmental Impact Statement (EIS) Role/Area of Expertise and Qualifications   |
|------------------|--|
| Aaron W. Buesing | Hydraulic Engineer B.S. and post-graduate study University of Minnesota, Civil Engineering 27 years of experience  |
| Kevin Denn       | Hydraulic Engineer  B.S. University of Wisconsin Platteville, Civil Engineering  M.S. University of Iowa, Civil & Environmental Engineering  9 years of experience |

| Name                 | Environmental Impact Statement (EIS) Role/Area of Expertise and Qualifications  |
|----------------------|---|
| Elliott L. Stefanik  | Biologist, Chief Environmental Planning Section B.S. University of Wisconsin Platteville, Biology (emphasis in Field Biology): M.S. University of Wisconsin La Crosse, Biology (emphasis in Fisheries) 21 years professional experience |
| Craig Evans          | Planner, Chief Plan Formulation Section B.C.E. University of MN, Twin Cities, Civil Engineering; M.A. Hamline University, Public Administration 28 years professional experience  |
| Derek Ingvalson      | Biologist B.S. University of Minnesota – Duluth, Biology; M.S. University of Minnesota, Natural Resources Science and Management 9 years of experience  |
| Rebecca Seal-Soileau | Geologist  B.S. University of Minnesota – Institute of Technology, Physics; PhD University of Minnesota, Geology: 26 years of experience  |
| Susan Malin-Boyce    | Archaeologist, Environmental Planning Section B.A. Mary Washington College, M.A., M.Phil., Ph.D. New York University, Anthropology, 31 years professional experience  |
| Terry Williams       | Program Manager/Chief of Project Management Branch A B. S University of North Dakota, Civil Engineering 32 years of experience  |

### **Diversion Authority**

| Name            | Environmental Impact Statement (EIS) Role/Area of Expertise and Qualifications |
|-----------------|--|
| Nathan Boerboom | Division Engineer  |
|                 | City of Fargo  |
|                 | B.S. North Dakota State University, Civil Engineering                          |
|                 | 14 years of experience   |
| Erik Nelson     | GIS Analyst II   |
|                 | Houston Moore Group  |
|                 | B.S. University of North Dakota, Geography/GIS                                 |
|                 | 10 years of experience   |

| Name               | Environmental Impact Statement (EIS) Role/Area of Expertise  |
|--------------------|--|
| Name               | and Qualifications   |
|                    | Senior Project Manager                                       |
|                    | Houston Moore Group  |
| Lyndon Peace       | B.S. South Dakota School of Mines and Technology, Civil      |
| Lyndon Pease       | Engineering  |
|                    | M.S. North Dakota State University, Civil Engineering        |
|                    | 11 years of experience                                       |
|                    | Senior Project Manager                                       |
| Gregg Thielman     | Houston Moore Group  |
| Gregg Tillelillali | B.S. North Dakota State University, Civil Engineering        |
|                    | 28 years of experience                                       |
|                    | Project Manager  |
| Greg Thompson      | Houston Moore Group  |
| Greg mompson       | B.S. North Dakota State University, Civil Engineering        |
|                    | 15 years of experience                                       |
|                    | GIS Group Leader   |
| Kyle Volk          | Houston Moore Group  |
| Kyle Volk          | B.S. North Dakota State University, Civil Engineering        |
|                    | 13 years of experience                                       |
|                    | City Engineer  |
|                    | City of Moorhead   |
| Robert Zimmerman   | B.S. North Dakota State University, Civil Engineering        |
| Robert Zimmerman   | M.S. North Dakota State University, Civil Engineering        |
|                    | Ph.D. North Dakota State University, Engineering             |
|                    | 29 years of experience                                       |
|                    | Program Manager  |
|                    | Advanced Engineering and Environmental Services, Inc. (AE2S) |
| Eric Dodds         | B.S. Civil Engineering, North Dakota State University        |
|                    | M.S. Civil Engineering, North Dakota State University        |
|                    | 17 years of experience                                       |

## 9.0 References

- Aadland, Luther P. 1993. Stream habitat types: their fish assemblages and relationship to flow. North American Journal of Fisheries Management 13 (4): 790-805.
- Aadland, Luther P. 2010. Reconnecting River: Natural Channel Design in Dam Removal and Fish Passage. 1<sup>st</sup> Edition. Minnesota Department of Natural Resources.
- Aadland, Luther P., Koel, T.M., Franzin, W.G., Stewart, K.W., and Nelson, P. 2005. Changes in fish assemblage structure of the Red River of the North. Amer Fish. Soc. Symp., 45, 293–321.
- American Society for Testing and Materials (ASTM). 2013. Standard Practice for Environmental Site Assessments: Phase I Environmental Site Assessment Process E 1527-13, West Conshohocken, PA.
- Bangsund, Shaik, Saxowsky, and Hodur. 2015. Initial Assessment of the Agricultural Risk of Temporary Water Storage for FM Diversion. Department of Agribusiness and Applied Economics, North Dakota State University, Fargo.
- Bhowmik, P.C. 1997. Weed biology: importance to weed management. Weed Science 45:349-356.
- Cowardin, L. M., V. Carter, F. C. Golet, E. T. LaRoe. 1979. Classification of wetlands and deepwater habitats of the United States. U.S. Department of the Interior, Fish and Wildlife Service, Washington, D.C.
- Diversion Authority. 2015. Ag Impacts Mitigation Plan. January 8, 2015.
- Dolin, Melissa M. 2014. Final Report for the Fargo-Moorhead Metro Flood Risk Management Project, Cass County, North Dakota: Results of 2014 Phase I Cultural Resources Investigations for the Wild Rice Dam Fish Passage Mitigation Project. Prepared for the Diversion Authority and the USACE. August 29, 2014.
- Donaldson, Susan G. 1997. Flood-borne Noxious Weeds: Impacts to Riparian Areas and Wetlands.
  University of Nevada Cooperative Extension. California Exotic Pest Plant Council: 1997
  Symposium Proceedings.
- Eggers and Reed. 1997. Wetland Plants and Plant Communities of Minnesota and Wisconsin, USACE, St. Paul District, 1997.
- Epstein, E.J., E.J. Judziewicz, and E.A. Spencer. 2002. Wisconsin Natural Community Abstracts.

  Department of Natural Resources, Bureau of Endangered Resources, Madison, WI.
- EQB, 2015. The ABC'S of the Environmental Review Process: A Fact Sheet for Citizens with Instructions for Filing a Citizens' Petition. Available online at:

- https://www.eqb.state.mn.us/sites/default/files/documents/EnvironmentalReviewProcess.1.06 .pdf
- FEMA/USACE. 2012. Joint Memorandum: Federal Emergency Management Agency / U.S. Army Corps of Engineers Joint Actions on Planning for Flood Risk Management Projects. June 20, 2012. Accessed online, August 12, 2015: http://planning.usace.army.mil/toolbox/library/MemosandLetters/12Jun-JointUSACE-FEMA.pdf
- Ferris, Kade M. 2011. A Traditional Cultural Property Survey of the Fargo-Moorhead Metro Area Flood Risk Management Project, Cass County, North Dakota and Clay County, Minnesota. Prepared for the City of Fargo and the USACE, St. Paul. August 29, 2011.
- Hagen, Sandra K., Patrick T. Isakson, and Steve R. Dyuke. 2005. North Dakota Comprehensive Wildlife Strategy. North Dakota Game and Fish Department. Bismarck, ND.
- Harris, K. L., Moran, S.R., and Clayton, Lee. 1974. Late Quaternary stratigraphic nomenclature, Red River Valley, North Dakota and Minnesota: North Dakota Geological Survey Miscellaneous Series 52, 47 pp.
- Harris, K. L. 2003. Riverbank Collapse in northwestern Minnesota: an overview of vulnerable earth materials, University of Minnesota, Minnesota Geological Society, Paper.
- HDR Engineering, Inc. 2013a. In-Town Levees Project Phase I Environmental Site Assessment, Case Plaza Property 117 Northern Pacific Avenue, Fargo, North Dakota. Prepared for the Fargo-Moorhead Diversion Authority. July 2013.
- HDR Engineering, Inc. 2013b. In-Town Levees Project Phase I Environmental Site Assessment, City Hall Parking Lot Property 200 2<sup>nd</sup> Street North, Fargo, North Dakota. Prepared for the Fargo-Moorhead Diversion Authority. July 2013.
- HDR Engineering, Inc. 2013c. In-Town Levees Project Phase I Environmental Site Assessment, Fargo Public Schools Property 414 3<sup>rd</sup> Street North, Fargo, North Dakota. Prepared for the Fargo-Moorhead Diversion Authority. July 2013.
- HDR Engineering, Inc. 2013d. In-Town Levees Project Phase I Environmental Site Assessment, Feder Realty Property 203 4<sup>th</sup> Avenue North, Fargo, North Dakota. Prepared for the Fargo-Moorhead Diversion Authority. July 2013.
- HDR Engineering, Inc. 2013e. In-Town Levees Project Phase I Environmental Site Assessment, Howard Johnson Property 301 3<sup>rd</sup> Avenue North, Fargo, North Dakota. Prepared for the Fargo-Moorhead Diversion Authority. July 2013.
- HDR Engineering, Inc. 2013f. In-Town Levees Project Phase I Environmental Site Assessment, Park East Apartments 1 2<sup>nd</sup> Street South, Fargo, North Dakota. Prepared for the Fargo-Moorhead Diversion Authority. July 2013.
- Houston-Moore Group (HMG) 2011. Red River Diversion Fargo Moorhead Metro Flood Risk Management Project, Feasibility Study, Phase 4. Prepared for USACE and Cities of Fargo, ND and Moorhead, MN. April 19, 2011.

- HMG. 2012. Final Technical Memorandum: FM Diversion Post-Feasibility Southern Alignment Analysis: VE-13, North of Wild Rice River, South of Oxbow. October 10, 2012.
- HMG. 2012a (Relocation Plans 1 through 3). Fargo-Moorhead Metro Diversion Project: Utility Relocation Plans Reaches 1 through 3. August 8, 2012.
- HMG. 2012b (Relocation Plans 4 through 7). Fargo-Moorhead Metro Diversion Project: Utility Relocation Plans Reaches 4 through 7. August 27, 2012.
- HMG. 2015a. Fargo-Moorhead Area Diversion Project Socio Economics Technical Report In Support of Minnesota EIS. April 27, 2015.
- HMG. 2015b. Final Technical Memorandum: Opinion of Probably Construction Cost to Support MN/DNR EIS Northern Alignment Evaluation. January 9, 2015.
- Indiana Department of Natural Resources (IDNR). 2002. The General Guidelines for the Hydrologic-Hydraulic Assessment of Floodplains in Indiana. December 5, 2002.
- Jones, Rhiannon, Katherine Shillinglaw. 2013. Archaeological Testing To Verify A Reported Grave Site (32CSC362) at the Sheyenne River Crossing of the Fargo-Moorhead Metro Flood Risk Management Project, Cass County, North Dakota. Prepared for the USACE, St. Paul. October 2013.
- Jones, R., et. al. 2013. Report of Investigation 811: Phase II Evaluation of Archeological Sites 32SC0201 & 32SCX384 Reaches 1 and 4, of the Fargo-Moorhead Metro Flood Risk Management Diversion Channel Alignment, Cass County, North Dakota. Prepared for the USACE, St. Paul. March 2013.
- Jones, R., et. al. 2014. Phase II Evaluation of Thirteen Archeological Sites Fargo-Moorhead Metro Flood Risk Management Diversion Channel Alignment, Cass County, North Dakota. Prepared for the USACE, St. Paul. March 2014.
- Kadrmas Lee and Jackson (KLJ) and HMG. 2012. North Diversion Master Transportation Plan Fargo-Moorhead Metropolitan Area: Final Report. March 2012.
- KLJ and HMG. 2013. South Diversion Master Transportation Master Plan-Final Report. October 2013.
- Kost, M.A., D.A. Albert, J.G. Cohen, B.S. Slaughter, R.K. Schillo, C.R. Weber, and K.A. Chapman. 2007. Natural Communities of Michigan: Classification and Description. Michigan Natural Features Inventory, Report No. 2007-21, Lansing, MI.
- Larsen, Aaron. 2013. An Ecological Assessment of Perennial, Wadeable Streams in the Red River Basin North Dakota. North Dakota Department of Health Division of Water Quality.
- Lovell, Sabrina J., Susan F. Stone. 2005. The Economic Impact of Aquatic Invasive Species: A Review of the Literature. National Center for Environmental Economics. U.S. EPA. Working Paper # 05-02, January 2005.

- McCarthy, Melinda M. 2015a. The Fargo-Moorhead Metro Flood Risk Management Project, Cass County, North Dakota: Results of Phase I Cultural Resources Investigations at 32CS4278, 32CS4292, 32CS4294, 32CS4296, 32CS4298, and 32CS4300 for the Mickelson Field Levee Extension Phase I. Prepared for the Diversion Authority and USACE, St. Paul. June 2015.
- McCarthy, Melinda M. 2015b. The Fargo-Moorhead Metro Flood Risk Management Project, Cass County, North Dakota: Results of Phase I Cultural Resources Investigations for the Mickelson Field Levee Extension—Indirect APE. Prepared for the Diversion Authority and USACE, St. Paul. July 2015.
- McCarthy, Melinda M., et. al. 2014. Final Report for the Fargo-Moorhead Metro Flood Risk Management Project, Cass County, North Dakota and Clay County, Minnesota: Results of 2013-2014 Phase I Cultural Resources Investigations for the In-Town Levee and Floodwall, El Zagal Phase 2, and Reaches 1-6 of the North Dakota Diversion. Prepared for the Diversion Authority and USACE, St. Paul. November 17, 2014.
- Meier, Marcia, et. al. 2013. Final Report: The Fargo-Moorhead Flood Risk Management Project, Cass County, North Dakota and Clay County, Minnesota: Results Phase I Cultural Resources Investigations, 2012. Prepared for the Diversion Authority and USACE, St. Paul. July 2013.
- Meier, Marcia, et. al. 2014. Draft Report for the Fargo-Moorhead Metro Flood Risk Management Project, Cass County, North Dakota: Results of 2013 Phase I Cultural Resources Investigations for the Oxbow-Hickson-Bakke Ring Levee. Prepared for the Diversion Authority and USACE, St. Paul. March 2014.
- Minnesota Board of Water & Soil Resources (BWSR). 2009. MNRAM methodology to assess existing wetland functions. Available online at: http://www.bwsr.state.mn.us/wetlands/mnram/index.html
- Minnesota Department of Agriculture (MDA). 2014a. Noxious Weeds. Available online at: <a href="http://www.mda.state.mn.us/plants/badplants/noxiousweeds.aspx">http://www.mda.state.mn.us/plants/badplants/noxiousweeds.aspx</a>. Accessed April 2014.
- MDA. 2014b. State Prohibited Noxious Weeds. Available online at: <a href="http://www.mda.state.mn.us/plants/badplants/noxiouslist.aspx">http://www.mda.state.mn.us/plants/badplants/noxiouslist.aspx</a>. Accessed April 2014.
- MDA. 2014c. "Directory of Minnesota Organic Farms."

  <a href="https://www.mda.state.mn.us/~/media/Files/food/organicgrowing/organicdirectory.ashx">https://www.mda.state.mn.us/~/media/Files/food/organicgrowing/organicdirectory.ashx</a>
  Accessed March 7, 2014.
- Minnesota Department of Natural Resources (DNR). 1997. Minnesota Wetlands Conservation Plan, Version 1.02. 1997, Minnesota Department of Natural Resources, St. Paul, Minnesota.
- DNR. 2004. How to Use Native Plants for Landscaping and Restoration in Minnesota. Available online at: <a href="http://files.dnr.state.mn.us/assistance/backyard/gardens/native\_plant/nativelandscaping.pdf">http://files.dnr.state.mn.us/assistance/backyard/gardens/native\_plant/nativelandscaping.pdf</a>. Accessed April 2014.
- DNR. 2006. Tomorrow's Habitat for the Wild and Rare: An Action Plan for Minnesota Wildlife, Comprehensive Wildlife Conservation Strategy. Division of Ecological Services, Minnesota Department of Natural Resources.

- DNR. 2012b. Review and Comments on Geomorphology Study of Fargo, ND and Moorhead, MN Flood Risk Management Project Prepared by USACE. October 25, 2012.
- DNR. 2013 (SEAW). Scoping Environmental Assessment Worksheet. April 2013.
- DNR. 2013a. Invasive Species of Minnesota: 2013 Annual Report. Available online at:

  <a href="http://files.dnr.state.mn.us/natural\_resources/invasives/2013-ais-annual-report.pdf">http://files.dnr.state.mn.us/natural\_resources/invasives/2013-ais-annual-report.pdf</a>. Accessed May 2014.
- DNR. 2013b. Designation of Infested Waters, December 16, 2013. Available online at: http://files.dnr.state.mn.us/eco/invasives/infested waters.pdf. Accessed April 2014.
- DNR. 2013c. Best Management Practices for Preventing the Spread of Aquatic Invasive Species. Available online at:

  <a href="http://files.dnr.state.mn.us/publications/ewr/invasives/ais/best\_practices\_for\_prevention\_ais.p\_df">http://files.dnr.state.mn.us/publications/ewr/invasives/ais/best\_practices\_for\_prevention\_ais.p\_df</a>. Accessed April 2014. Accessed May 2014.
- DNR. 2013d. Fargo-Moorhead Metropolitan Area Flood Risk Management Project. DNR Comment 12 Physical Impacts on Water Resources. February 20, 2013.
- DNR. 2013e. Minnesota's List of Endangered, Threatened, and Special Concern Species. Available online at: http://files.dnr.state.mn.us/natural resources/ets/endlist.pdf. Accessed May 2014.
- DNR. 2014. Fargo-Moorhead Flood Risk Management Project Final Scoping Decision Document. February 2014.

Available online at:

http://www.dnr.state.mn.us/input/environmentalreview/fm\_flood\_risk/scopi.

- DNR. 2014a. Endangered Species Permits. Available online at : <a href="http://www.dnr.state.mn.us/nhnrp/endangered">http://www.dnr.state.mn.us/nhnrp/endangered</a> permits.html. Accessed May 2014.
- DNR. 2014b. Zebra mussel (*Dreissena polymorpha*). Available online at:
  <a href="http://www.dnr.state.mn.us/invasives/aquaticanimals/zebramussel/index.html">http://www.dnr.state.mn.us/invasives/aquaticanimals/zebramussel/index.html</a>. Accessed May 2014.
- DNR. 2014c. Endangered Species Guide for Bald Eagle, Lake Sturgeon, Burrowing Owl, Black Sandshell and Garita Skipper. Available online at: <a href="http://www.dnr.state.mn.us/rsg/index.html">http://www.dnr.state.mn.us/rsg/index.html</a>. Accessed May 2014.
- DNR. 2014d. Bighead and silver carp (*Hypophthalmichthys nobilis & H. molitrix*). Available online at: <a href="http://www.dnr.state.mn.us/invasives/aquaticanimals/asiancarp/index.html">http://www.dnr.state.mn.us/invasives/aquaticanimals/asiancarp/index.html</a>. Accessed May 2014.

- DNR. 2015. Distributed Storage Alternative Screening Analysis. February 17, 2015.
- DNR. 2016. Draft Adaptive Management and Monitoring Plan, Version 2 Final EIS Version. May 2016.
- DNR. 2016a. Fargo-Moorhead EIS Hydrologic Methodology Review, February 19, 2016.
- DNR. 2016b. Purpose & Need and Alternative Rescreen Report, Final EIS Version, March 20, 2016.
- DNR. 2016c. Responses to Public Comments on the Draft EIS, April 2016.
- DNR. 2016d. Takings, Flowage Easements and Acquisition Processes, Final EIS Version, March 28, 2016.
- Minnesota Pollution Control Agency. 2006. State of the Red River of the North: Assessment of the 2003 and 2004 Water Quality Data for the Red River and its Major Minnesota Tributaries. April 2006.
- North Dakota Department of Agriculture (NDDA). 2013. North Dakota Noxious Weed Law Enforcement Procedures July 2013. Available online at: <a href="http://www.nd.gov/ndda/files/resource/2013EnforcementManual.pdf">http://www.nd.gov/ndda/files/resource/2013EnforcementManual.pdf</a>. Accessed April 2014.
- NDDA. 2013a. Noxious Weed Program and Species List. Available online: http://www.nd.gov/ndda/program/noxious-weeds. Accessed April 2014.
- NDDA. 2013b. North Dakota County and City Listed Noxious Weeds. Available online:

  <a href="http://www.nd.gov/ndda/files/resource/CountyandCityListedNoxiousWeedsSeptember2013.pd">http://www.nd.gov/ndda/files/resource/CountyandCityListedNoxiousWeedsSeptember2013.pd</a>
  <a href="fig.4">f. Accessed April 2014</a>.
- North Dakota Game and Fish Department (NDGF). 2012. Infested Waters of North Dakota: Zebra Mussel Infestation. Available online at: <a href="http://gf.nd.gov/ans/infested-waters-north-dakota">http://gf.nd.gov/ans/infested-waters-north-dakota</a>. Accessed April 2014.
- Pysek, P. and K. Prach. 1994. How important are rivers for supporting plant invasions? Pages 19 26 in deWaal, L.C., L.E. Child, P.M. Wade and J.H. Brock, editors. Ecology and Management of Invasive Riverside Plants. John Wiley & Sons Ltd., New York.
- Rosgen, David L., 1996. Applied River Morphology. Wildland Hydrology, Pagosa Springs, CO.
- Rosgen, David L. 2001: A Practical Method of Computing Streambank Erosion Rate. Wildland Hydrology, Pagosa Springs, CO.
- Rosgen, David L., 2006. Watershed Assessment of River Stability and Sediment Supply (WARSSS). Wildland Hydrology, Fort Collins, CO.
- Sandberg, John. 2014. IBI (Index of Biotic Integrity) Minnesota's Lakes and Streams. Minnesota Pollution Agency. Minnesota Department of Natural Resources.
- Shaw, S. and C.G. Fredine. 1971 (Circular 39). Wetlands of the United States. Circular 39. U.S. Department of Fish and Wildlife Service, Washington, D.C. 67 pp.

- Simons, Li and Associates. 1982. Engineering Analysis of Fluvial Systems. Fort Collins, Colorado.
- Sobiech, Jonathan. 2014. USACE St. Paul District, April 7, 2014 meeting.
- Stanley Consultants, Inc. 2010a. Phase I Environmental Site Assessment, Moorhead Metro Feasibility Study HTRW, Clay County, Minnesota. Prepared for the USACE. November 2010
- Stanley Consultants, Inc. 2010b. Phase I Environmental Site Assessment, Moorhead Metro Feasibility Study HTRW, Moorhead, Minnesota. Prepared for the USACE. November 2010
- Stoner, J., Lorenz, D., Wiche, G., and Goldstein, R., 1993. Red River of the North Basin, Minnesota, North Dakota, and South Dakota. Journal of the American Water Resources Association 29(4): 575-615.
- Thorne, C., 1982. Processes and Mechanisms of River Bank Erosion. Pages 227-271 in R. D. Hey, J.C. Bathurst, and C.R. Thorne, editors. Gravel-Bed Rivers: Fluvial Processes, Engineering and Management. John Wiley & Sons Ltd., New York, NY.
- Tucker, Gordon C. et al. 2012. The Fargo-Moorhead Flood Risk Management Project, Cass County, North Dakota and Clay County, Minnesota: Results of Phase I Cultural Resources Investigations, 2010-2011. Prepared for the City of Fargo and the USACE, St. Paul. September 2012.
- United States Army Corps of Engineers (USACE). 1987. Wetlands Delineation Manual.
- USACE. 1988. National List of Plant Species that Occur in Wetlands Region 3.
- USACE. 2005. The U.S. Army Corps of Engineers' Guidance for Compensatory Mitigation and Mitigation Banking in the Omaha District. August 2005.
- USACE. 2011 (FFREIS). Final Feasibility Report and Environmental Impact Statement Fargo-Moorhead Metropolitan Area Flood Risk. July 2011.
- USACE. 2011a (Programmatic Agreement). Programmatic Agreement Among the U.S. Army Corps of Engineers, St. Paul District, the North Dakota State Historic Preservation Officer, and the Minnesota State Historic Preservation Officer Regarding the Fargo-Moorhead Metro Flood Risk Management Project, Cass County, North Dakota and Clay County, Minnesota. 2011.
- USACE, 2011b. Chief's Report: CECW-MVD (1105-2-10a). Department of the Army, Office of the Chief of Engineers, Washington, D.C. December 19, 2011.
- USACE. 2011c. Engineering and Design Safety of Dams: Policy and Procedures (ER110-2-1156).

  Department of the Army, U.S. Army Corps of Engineers, Washington, D.C., October 28, 2011.
- USACE. 2012a. St. Paul. Draft Environmental Assessment Drayton Dam Fish Passage Mitigation Project, Pembina County, North Dakota, and Kittson County, Minnesota. 3, 2012
- USACE. 2012b. St. Louis. Fargo-Moorhead Metropolitan Area Flood Risk Management Project, Phase I Environmental Site Assessment (ESA) 2012 Supplement. Prepared for the USACE St. Paul District. September 2012

- USACE. 2013a. FMM Geomorphology Meeting with Minnesota DNR Agenda and Notes. January 25, 2013.
- USACE. 2013b. Guidelines for Reach 1 Planting Plan of the Fargo Moorhead Diversion Channel. May 6, 2013.
- USACE. 2013c (Supplemental EA). Supplemental Environmental Assessment Design Modifications to the Fargo Moorhead Metropolitan Area Flood Risk Management Project. September 2013.
- USACE. 2013d. Status Summary of Follow up Items tasked to USACE from December 10, 2012 Geomorphology Technical Meeting for the Fargo Moorhead Metro Flood Risk Management Project EIS Meeting. January 25, 2013.
- USACE. 2014a. Development of Conceptual Designs for the Prevention of Ice Formation in the Proposed Maple River Agueduct, July 2014.
- USACE, 2014b. St. Paul. *Phase-I Environmental Site Assessment Report, Oxbow-Hickson-Bakke, North Dakota, Flood Risk Reduction Project*, prepared for the USACE St. Paul District, by the USACE St. Paul District and dated August 15, 2014.
- USACE, 2014c. Fargo-Moorhead Metropolitan Area Flood Risk Management Project Draft Operation Plan. December 2014.
- USACE, 2015. St. Paul. *FEMA/USACE Coordination Plan*, prepared for the USACE St. Paul District, by the USACE St. Paul District and dated April 15, 2015.
- USACE, 2015b. Fargo-Moorhead Metro Area Flood Risk Management Project Cemetery Mitigation Plan: Draft Report. Prepared by the USACE St. Paul District and dated June, 2015.
- United States Geological Survey (USGS). 2014a. Nonindigenous Aquatic Species: *Hypophthalmichthys molitrix* (Silver Carp) Geospatial distribution . Available online at: http://nas2.er.usgs.gov/viewer/omap.aspx?SpeciesID=549. Accessed April 2014.
- USGS. 2014b. Nonindigenous Aquatic Species: *Hypophthalmichthys nobilis* (Bighead Carp) Geospatial distribution. Available online at: http://nas2.er.usgs.gov/viewer/omap.aspx?SpeciesID=551. Accessed April 2014.
- USGS. 2014c. Nonindigenous Aquatic Species: *Dreissena polymorpha* (Zebra mussel) Geospatial distribution. Available online at: http://nas2.er.usgs.gov/viewer/omap.aspx?SpeciesID=5. Accessed April 2014.
- United States. Federal Regulations. Executive Order 13112. Available online at: <a href="http://www.invasivespeciesinfo.gov/laws/execorder.shtml">http://www.invasivespeciesinfo.gov/laws/execorder.shtml</a> Accessed April 2014.
- United States Supreme Court. 2001. Solid Waste Agency of Northern Cook County, Petitioner v. United States Army Corps of Engineers, et al. January 9, 2001. https://www.law.cornell.edu/supct/html/99-1178.ZO.html

- United States Supreme Court. 2006. Rapanos et ux., et al. v. United States. Argued February 21, 2006 Decided June 19, 2006. <a href="https://www.law.cornell.edu/supct/html/04-1034.ZS.html">https://www.law.cornell.edu/supct/html/04-1034.ZS.html</a>
- URS Corporation. 2013. Evaluation of Fish, Benthic Invertebrates and Physical Habitat of Rivers
  Potentially Affected By the Fargo/Moorhead Flood Risk Management Project. Prepared for U.S.
  Army Corps of Engineers, St. Paul District. February 2013.
- Wenck Associates, Inc. 2012. Alternatives Screening Report Fargo-Moorhead Metropolitan Area Flood Risk Management Project. Prepared for Minnesota DNR. December 2012.
- Wenck Associates, Inc. 2014a. Technical Memorandum: Adequacy of Hydrology and Hydraulic Modeling Completed for the Fargo-Moorhead Flood Risk Management Project. May 16, 2014.
- Wenck Associates, Inc. 2014b. Distributed Storage Alternative Final Report. Prepared for Minnesota Department of Natural Resources. July 2014.
- Wenck Associates, Inc. 2015. Technical Memorandum: Fargo-Moorhead Flood Risk Management Project EIS Organic Farms Inventory. May 4, 2015.
- WEST Consultants, Inc. 2012. Geomorphology Study of Fargo, ND and Moorhead, MN Flood Risk Management Project. Prepared for USACE. October 25, 2012.
- Zimdahl, R.L. 1993. Fundamentals of Weed Science. Academic Press, Inc., San Diego, CA. 450 pp.

Page Intentionally Left Blank