

### Wetlands:

Temples of Biodiversity

#### What are Wetlands?

- Saturated or partially submerged soil
- One of the most productive types of ecosystems
- Crucial role in water cycle and flood control
- Highly sensitive and declining habitat











# **Problems Facing Wetlands:**

# Why are Wetlands Disappearing?

- Loss of Habitat
- Chemical pollution
- Erosion

#### **Thesis Statement:**

In response to the rapid rate of decline of wetland habitats, I intend to create a blueprint for a 'new' state park that will provide high-quality recreational opportunities while engaging in the reestablishment and restoration of deteriorating and sensitive deciduous wetlands.





#### **Thesis Statement:**

In response to the rapid rate of decline of wetland habitats, I intend to create a blueprint for a 'new' state park that will provide high-quality recreational opportunities while engaging in the reestablishment and restoration of deteriorating and sensitive deciduous wetlands.

#### Research Questions:

- Ecological Inventory
- Ecosystem Health
- Recreation Suitability







## Site Location:

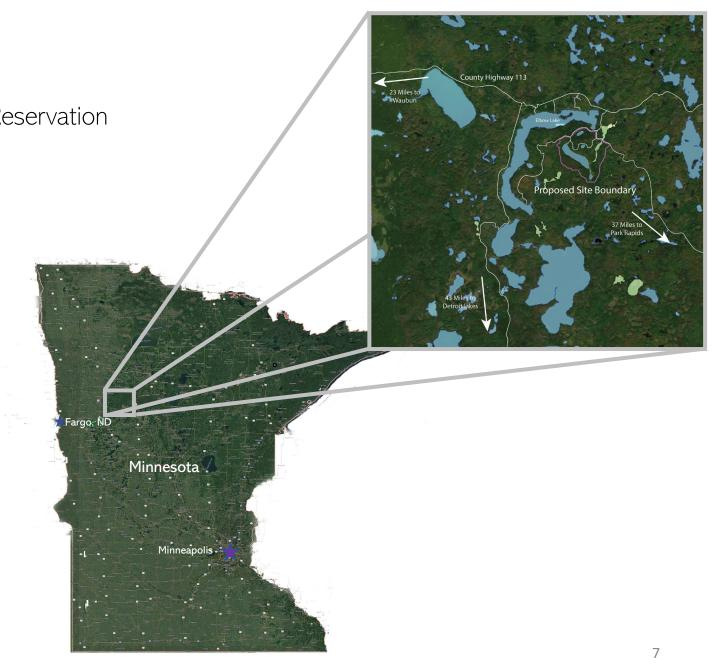
North-Central Becker County | White Earth Reservation

Next to Elbow Lake

• 4 miles S off Highway 113

Proposed Site Size: 767 Acres

• Northern Minnesota Lake Country



#### Site Introduction:

#### Initially chosen for desirable site features:

- Multiple ecotones
- Large wetland ecosystem
- 3 separate water bodies within site
- Riparian wetland east of Pike Lake

#### Local Context

- 23 miles southeast from Waubun
- 37 miles northwest from Park Rapids
- 43 miles north from Detroit Lakes



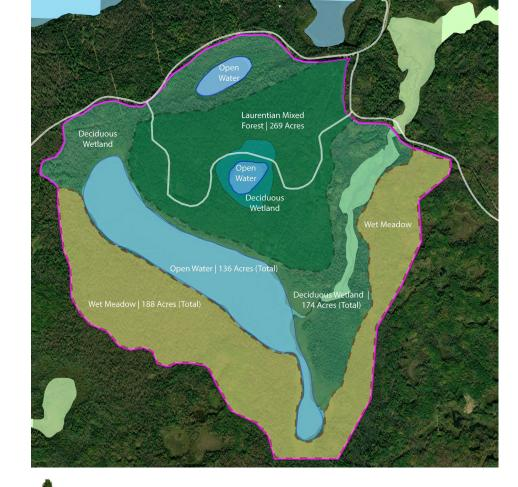


# Site Inventory:

#### Ecological Zones:

- Deciduous Forest | 269 acres
- Wet Prairie | 188 acres
- Wetland | 174 acres
- Open Water | 136 acres

I I ditti sand we control



#### **Deciduous Forest Plant List:**

• Red oak, Eastern White Pine, Quaking Aspen, Green Ash, Red Pine, Paper Birch, Northern Red Oak, American Elderberry

#### Wet Prairie Plant List:

 Mixed short grasses, herbaceous wetland plants, Red-Osier Dogwood, Common Chokecherry, Boxelder Maple, Cottonwood

#### Wet Prairie Plant List:

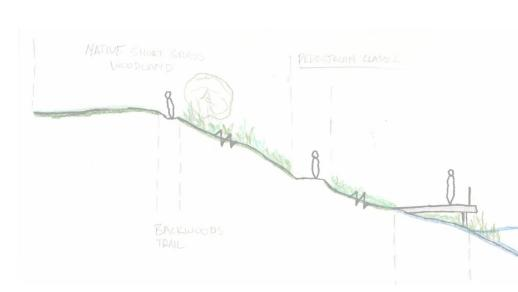
 American lotus, White Waterlily, River Bulrush, Joe-Pye Weed, Swamp White Oak, Black Ash, Black Spruce

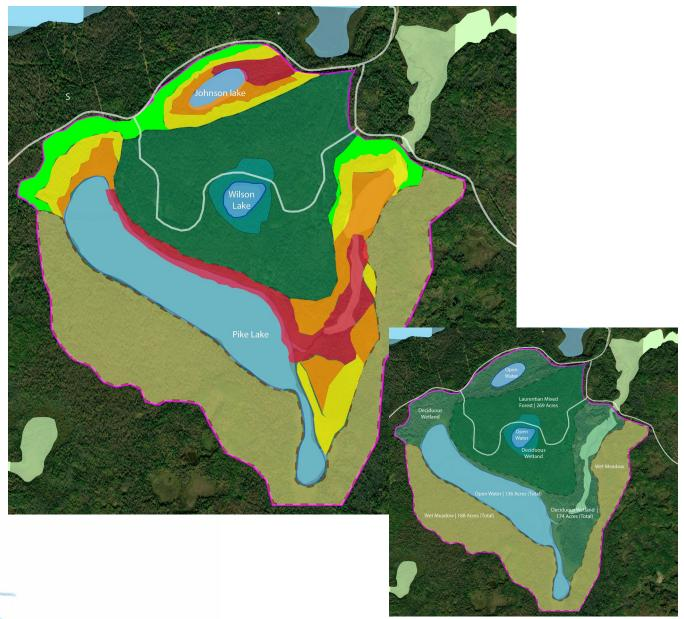
# Site Analysis:

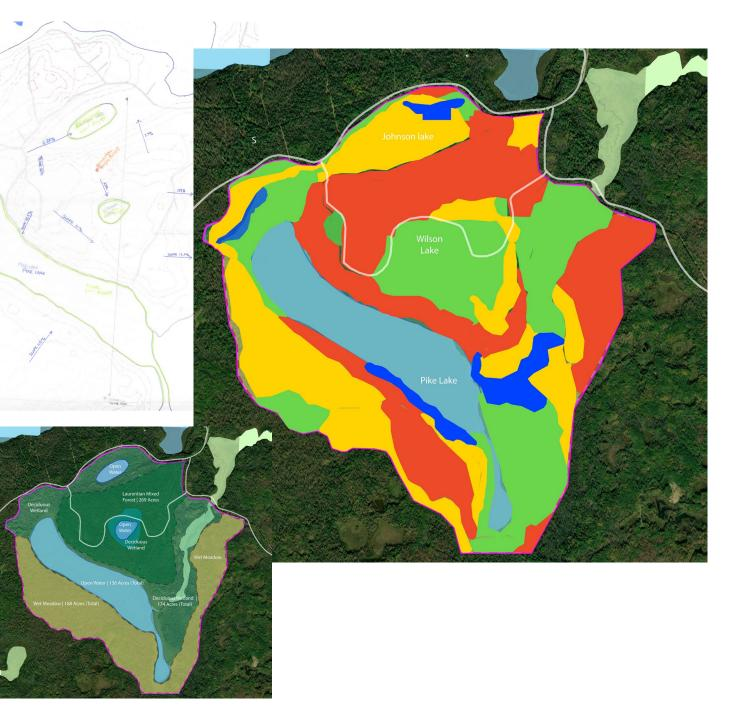
#### Ecological

Wetland areas were broken down according to degree of intervention required to reestablish the ecosystem

- Areas marked in green show signs of overall ecosystem health
- The yellow areas require minimum intervention
- Orange areas have lost significant vegetative material
- Areas marked in red have poor ecosystem health and require significant intervention for reestablishment





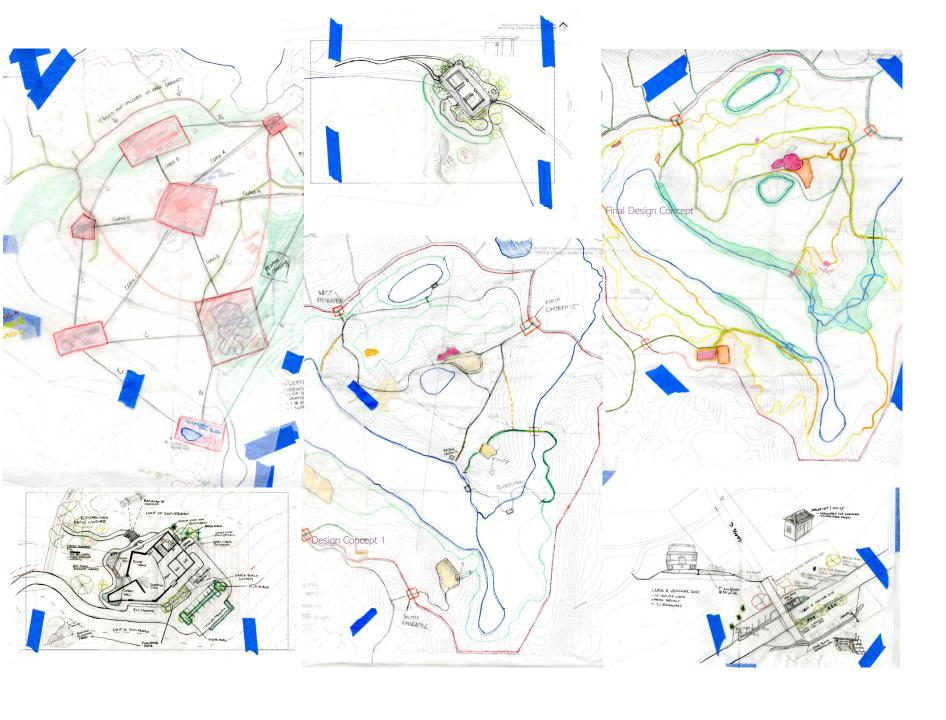


# Site Analysis:

#### Recreational

The site was analyzed and graded on topography and sensitivity in order to determine suitability for recreational activities

- The green sections of the site have a low average slope, indicating a higher suitability for walking + skiing trails
- Yellow areas have moderate slopes and terrain suitable for hiking/walking + biking trails
- Areas with a high average slope (depicted in red) offer high suitability for mountain biking and advanced hiking trails
- Blue zones show ecological suitability + aesthetic appeal for wetland boardwalk systems.



# Design Development

Masterplanning

#### Process:

- Spatial hierarchy map
- Multiple design concepts
- Site development

# Masterplan

#### Major Elements

#### • Structures

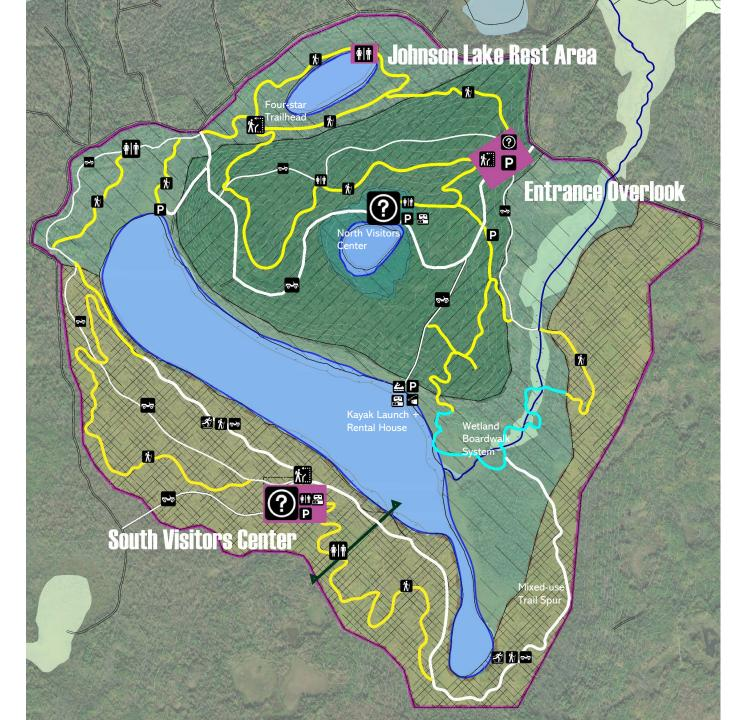
- o North Visitors Center | 3500 SF
- o South Visitors Center | 5500 SF
- o Johnson Lake Rest Area | 750 SF
- o Entry Gatehouse | 250 SF
- o Johnson Lake Rest Area | 750 SF
- o Trail Rest Area (Typ.) | 350 SF

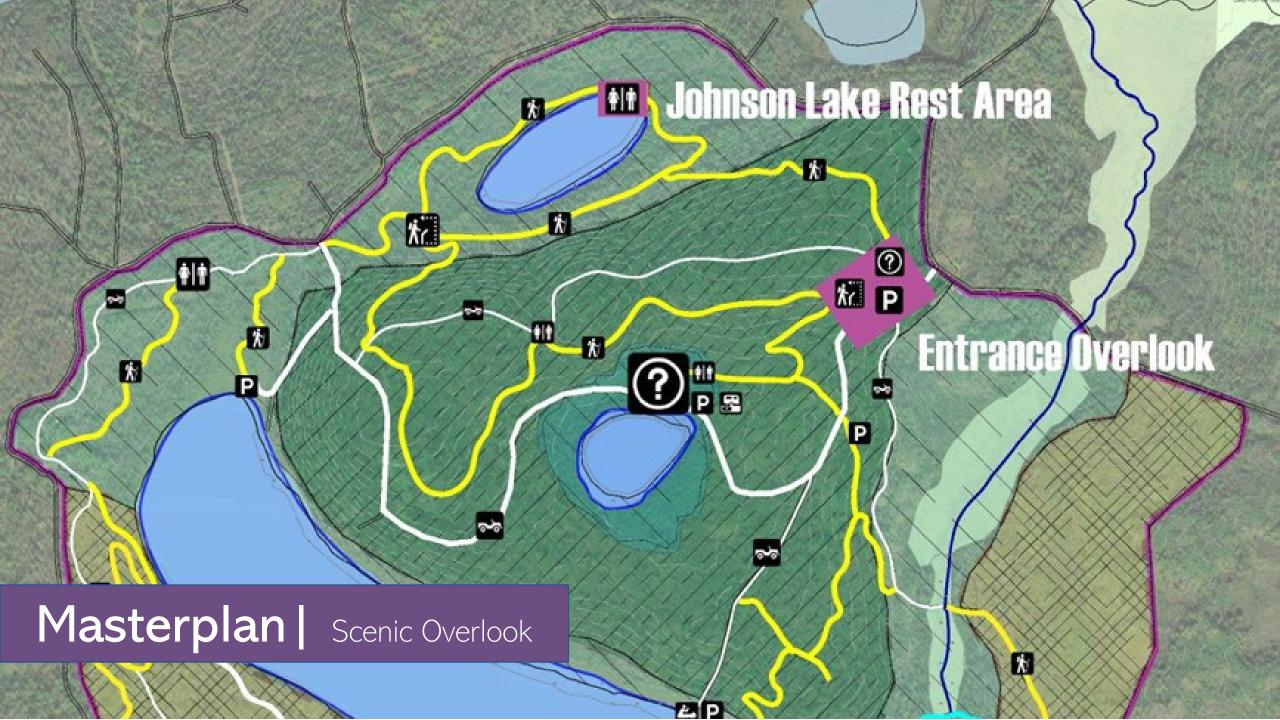
#### Vehicular Circulation

- o Class A | 1.4 miles
- o Class B | .39 miles
- o Class C | 3.2 miles

#### Pedestrian Circulation

- o Concrete Sidewalk | 1.1 miles
- o Class C | 3.4 miles
- o Backwoods Trail | 5.7 miles
- o Wetland Boardwalk | 1.06 miles









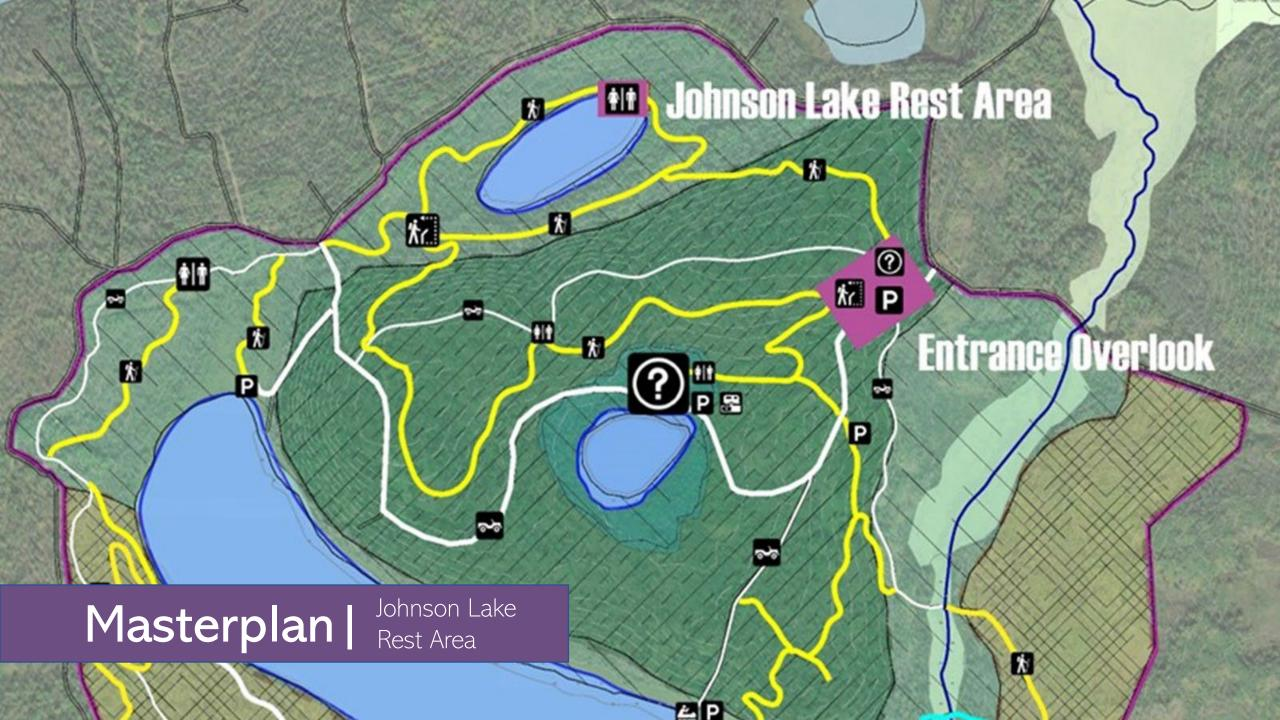
# Scenic Overlook +Entry Gatehouse

- 1 | Main road into park
- 2 | To Blazing Star trailhead
- 3 | Entry gatehouse
- 4 | Raised pedestrian crossing
- 5 | To Towering Pines trailhead
- 6 | Scenic overlook parking
- 7 | Park pass vehicular lane
- 8 | To County Highway 113

# Scenic Overlook | Overlook Parking Section Detail



- 1 | Bioretention Soil
- 2 | Techo Bloc Aquastorm
   Permeable Pavers
- 3 | 3" Permeable Aggregate backfill
- 4 | Compacted Subsoil
- 5 | Drainage Backfill
- 6 | Versa-Lok Brute Modular Concrete Units
- 7 | 6" Perforated PVC Pipe
- 8 | Compacted Granular Base
- 9 | Path to Blazing Star trailhead





# (6) P.3

# Johnson Lake Rest Area

- 1 | Lakeside trail spur; 1.1
   miles to trailhead
- 2 | Deciduous woodland
- 3 | Restrooms
- 4 | Lakeside Vista scenic seating area
- 5 | Woodland Patio
- 6 | Wet Meadow
- 7 | Emergent lake margin
- 8 | Backwoods Ramble trail
   spur; 1.3 miles to trailhead



# Johnson Lake Rest Area Wetland Boardwalk Detail



- 1 | Lakefront Vista scenic boardwalk
- 2 | Native emergent+ wetland plantings
- 3 | Boardwalk footings
- 4 | Helical metal piers
- 5 | Native wet meadow plantings
- 6 | Woodland Patio
- 7 | Native Laurentian woodlands







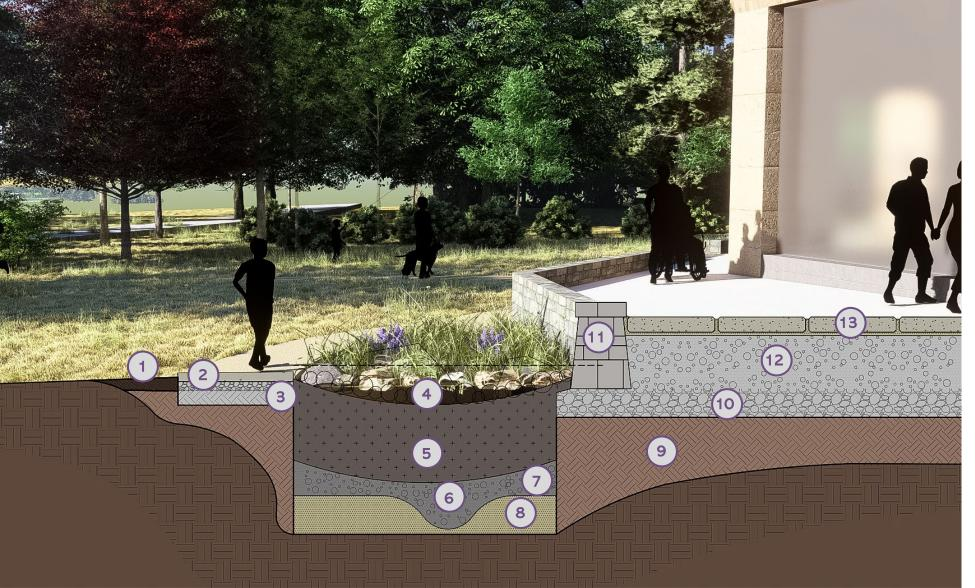
# P.1 7 (8)

# South Visitors Center

- 1 | To South Entrance
- 2 | Wetland Bioswale
- 3 | 0.3 miles to Fivestar

  Trailhead
- 4 | Event Patio
- 5 | Exhibit Hall
- 6 | Service Vehicle Entrance
- 7 | ADA-accessible Parking
- 8 | Permeable pavement parking lot

# South Visitors Center | Bioswale Detail



- **1** | Topsoil
- 2 | 4" concrete sidewalk
- 3 | 4" angular stone subbase
- 4 | Native bioswale rock garden
- 5 | Bioretention soil
- 6 | 6" Perforated PVC Pipe
- 7 | 6" Aggregate backfill
- 8 | 9" permeable sand backfill
- 9 | Compacted subsoil
- 10 | 3" permeable aggregate backfill
- 11 | Drystack modular retaining wall
- 12 | Compacted backfill
- 13 | County Materials Grand
   Discover Pavers



# Recap:

I set out to create a blueprint for a 'new' state park that provides high-quality recreational opportunities while engaging in the reestablishment and restoration of deteriorating and sensitive deciduous wetlands.

#### Conclusions

• Through evaluating this wetland region of the White Earth State Forest as the site for a potential state park, designing thoughtful, low-impact recreational activities in wetland ecosystems can create unique opportunities for conservation and education, as well as recreation.

