Distribution of Nitrate-N and Soluble Phosphorus in Displaced Wind Erosion Sediments in the Red River Valley

L.J. Cihacek Associate Professor Department of Soil Science

M.D. Sweeney

Associate Professor Department of Soil Science

E.J. Deibert Professor Department of Soil Science

Soil erosion by wind action is a serious problem in the Red River Valley. Most wind erosion occurs during the winter and spring months when crops are not growing and crop residue cover has been destroyed by excessive fall tillage or removed.

Soils in the Red River Valley are formed from fine and loamy sediments on a level glacial lake plain. Seasonal freezing and thawing, and wetting and drying interact with relatively high organic matter (4-5 percent or more) to form small sized (0.05 to 2.0 mm dia.) aggregates susceptible to wind displacement. Chepil (1945a, b, c) has reported on the processes by which aggregates of fine textured soils are transported.

The displaced sediments generally form dune-like deposits in road ditches, drainage ditches, field depressions and along banks of streams. We have previously reported on the characteristics of these sediments and relationships between sediment characteristics and their calcareousness (presence of free $CaCO_3$) as well as cropping in the field of origin (Cihacek et al., 1992).

The purpose of this report is to show the distribution of nitrate-nitrogen (NO_3-N) and bicarbonate soluble phosphorus (P) found in wind erosion sediments throughout the Red River Valley. Both NO_3-N and P can have an impact on surface and ground water quality in the area of deposition.

Materials and Methods

After several large wind erosion events, we collected sediment samples from dune piles in road or drainage ditches between 19 and 24 May 1988 from 34 sites throughout the Red River Valley. A 2 liter volume of sediment was collected to a depth of about 18 inches below the surface of the sediment pile. A portion of the sediment sample was analyzed for NO₂-N (Gelderman and Fixen, 1988) and soluble P (olsen et al., 1954; Watanabe and Olsen, 1965). Data were plotted by county to see if trends in the NO₂-N or P concentration in the sediments could be related to specific areas of the Red River Valley.

Results and Discussion

Due to drouth conditions across most of the northern Great Plains in 1988, displacement of wind erosion sediments into road and drainage ditches was one of the most severe in recent history (Figure 1). Sediment accumulation



Figure 1. Sediment displaced by wind erosion events fill road and drainage ditches, impede water flow and may impact water quality.

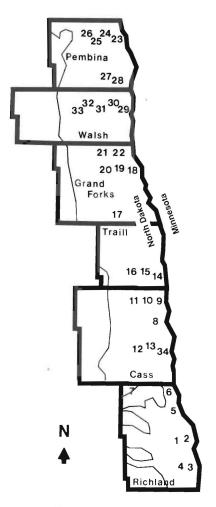


Figure 2. Sampling site locations.

ranged from several inches to several feet deep along the borders of entire fields.

Locations of the sampling sites are shown in Figure 2. The thin line passing through the western edges of the counties in Figure 2 and subsequent figures denotes the western boundary of the Red River Valley in relation to the sampling sites. The sediment textural classes ranged from fine sand to silty clay with silt loam and silty clay loam being the predominant textures (Table 1).

Table 1 also shows the corresponding sediment NO₃-N and P concentrations for each sampling site. Nitrate ranged from 14 to 343 ppm N (avg 105 ppm, standard deviation \pm 76 ppm) and P ranged from 5 to 51 ppm (avg 21 ppm, standard deviation \pm 9 ppm). Field samples were collected to a depth of 3

Site		Sediment		Soluble
No.	Soil Series	Texture	NO ₃ -N	Р
		0	p	pm
~	F	Cass County	70	07
8	Fargo/Hegne	Silty clay	79	27
9	Fargo/Hegne	Silty clay loam	72	51
10	Fargo/Hegne	Silty clay loam	45	5
11	Galchutt/Fargo	Clay loam	66	20
12	Fargo .	Silty clay loam	44	24
13 34	Fargo Fargo	Silty clay Silty clay	65 63	20 19
-				
17	Arvilla	Grand Forks County Fine sand	15	11
18	Bearden/Perella	Silty clay loam	44	18
19	Cashel	Silt loam	219	14
20	Bearden	Silt Ioam	343	14
20	Bearden	Silt Ioam	64	14
22	Bearden	Silt Ioam	111	22
		Pembina County		
23	Bearden	Silty clay loam	149	12
24	Bearden	Silt Ioam	150	19
25	Hegne/Fargo	Silty clay	92	34
26	Bearden/Glyndon	Very fine sandy loam	58	8
27	Hegne/Fargo	Silty clay loam	37	11
28	Hegne/Fargo	Silty clay loam	113	27
		Richland County		
1	Fargo	Silt loam	14	15
2	Ryan/Fargo	Silt loam	65	26
3	Bearden/Glyndon	Silt Ioam	64	11
4	Antler/Tonka	Silt loam	89	14
5	Fargo	Silty clay loam	38	25
6	Fargo/Hegne	Silty clay loam	100	23
7	Overly	Loam	150	30
		Traill County		
14	Fargo	Silty clay loam	149	35
15	Bearden/Lindaas	Silty clay	125	14
16	Bearden	Silty clay loam	101	21
		Walsh County		
29	Hegne/Fargo	Silty clay loam	171	19
30	Hegne/Fargo	Silty clay loam	52	19
31	Glyndon	Silt Ioam	279	19
32	Bearden	Silty clay loam	274	39
33	Overly/Bearden	Loam	66	28

Table 1. Site descriptions and the $\rm NO_3-N$ and P concentration of wind erosion sediment deposits.

inches (7.5 cm) from upwind locations with respect to the sediment sample collection. Enrichment ratios, calculated by dividing the sediment nutrient concentration by the field soil nutrient concentration, were 2.7 and 1.6 for NO_3 -N and P, respectively.

The distribution of the samples of NO_3 -N concentrations is shown in Figure 3. The lowest concentrations appeared most frequently in Cass and

Richland counties. Three counties had average sediment NO₃-N concentration greater than 100 ppm N and three had 100 ppm N or less (Figure 4). Cass, Pembina and Richland counties had county averages of 62, 100 and 74 ppm NO₃-N in the sediment, respectively while Grand Forks, Traill, and Walsh counties averaged 132, 125 and 168 ppm NO₃-N, respectively.

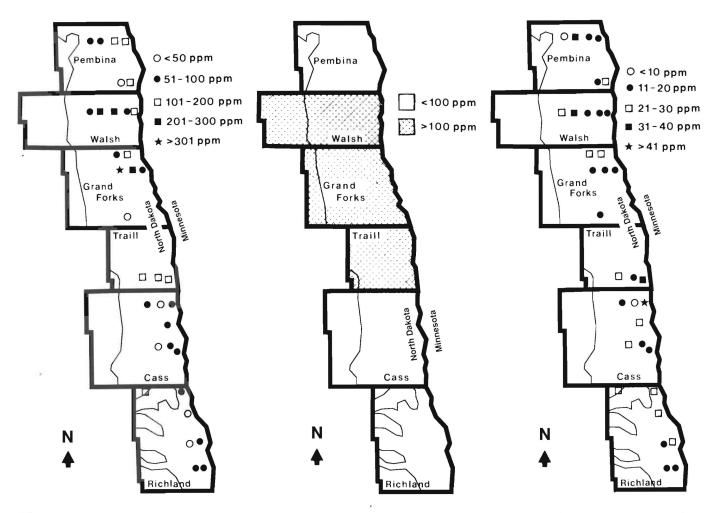


Figure 3. Nitrate-N concentrations in wind erosion sediments by site.

Figure 4. Counties with average NO_3 -N levels greater than 100 ppm.

Phosphorus concentration distributions in the sediments are shown in Figure 5. Phosphorus concentrations appeared to be relatively uniformly distributed throughout the six county area. Only Grand Forks and Pembina counties had average sediment concentrations of less than 20 ppm with 17 and 18 ppm, respectively (Figure 6). Cass, Richland, Traill and Walsh counties all had P averages of greater than 20 ppm with levels of 24, 21, 23 and 24 ppm P, respectively.

We previously reported significant differences in NO_3 -N and P between calcareous and non-calcareous sediments (Cihacek et al., 1992). We have also noted that sediments from sugarbeet and

small grain fields tend to be higher in NO_3 -N than soybean, edible bean or fallow fields and that sediments from small grain and edible bean fields tend to be higher in P. This indicates that soil fertility management may play a key in the amount of NO_3 -N or P that are found in wind displaced sediments.

Summary

Nitrate-N and P are found in greater quantities in wind displaced sediments than in field soils after a series of major wind erosion events. The impact of these enriched sediments on surface and ground water quality is not clear. However, these sediments do have a serious

Figure 5. Soluble P concentrations in wind erosion sediments by site.

impact on the filling of road and drainage ditches and require periodic cleaning of ditches by producers, counties or drainage districts.

If impacts on the quality of surface or subsurface water do occur, these impacts will depend on (a) the quality of the sediment displaced into drainageways; (b) the quantity of displaced sediment; (c) the frequency and quantity of precipitation following wind erosion events; (d) the volume and flow of drainage or stream water; (e) the amount of NO₃-N denitrification and P solubilization and utilization by vegetation in the drainageways; and (f) the rate of groundwater recharge.

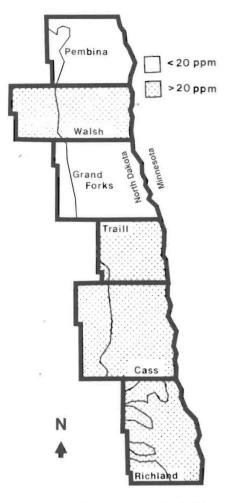


Figure 6. Counties with average soluble P levels greater than 20 ppm.

Acknowledgements

The authors thank Rodney Utter for assistance in sample collection and the NDSU Soil Testing Laboratory for assistance with chemical analyses.

References

- Chepil, W.D. 1945a. Dynamics of wind erosion. I. Nature of movement of soil by wind. Soil Sci. 60:305-320.
- Chepil, W.D. 1945b. Dynamics of wind erosion. II. Initiation of soil movement. Soil Sci. 60:397-411.
- Chepil, W.D. 1945c. Dynamics of wind erosion. III. The transport capacity of the wind. Soil Sci. 60:475-480.
- Cihacek, L.J., M.D. Sweeney, and E.J. Deibert. 1992. Characteristics of dune sediments displaced by wind erosion events in eastern North Dakota. p. 121-127. In Proceedings of the North Dakota Water Quality Symposium, Bismarck, ND. 25-26 March 1992. NDSU Extension Service.
- Gelderman, R.H. and P.E. Fixen. 1988. Recommended nitrate-N tests. p. 10-12. In W.C. Dahnke (ed.) Recommended soil test procedures for the North Central Region. North Central Regional Publication 221 (Revised). North Dakota Agricultural Experiment Station Bulletin 499 (Revised).
- Olsen, S.R., C.U. Cole, R.S. Watanabe, and L.A. Dean. 1954. Estimation of available phosphorus in soils by extraction with sodium bicarbonate. USDA Cir. 939:1-19.
- Watanabe, F.A. and S.R. Olsen. 1965. Test of an ascorbic acid method for determining phosphorus in water and NaHCO₃ extracts from the soil. Soil Sci. Soc. Amer. Proc. 29:677-678.

North Dakota State University is fully committed to equal opportunity in employment decisions and educational programs and activities, in compliance with all applicable federal and state laws and including appropriate affirmative action efforts for all individuals without regard to race, color, national origin, religion, sex, handicap, age, Vietnam Era Veterans status, or sexual orientation.

.

N.D. Farm Research Readership Survey

We are looking for ways to make *N.D. Farm Research* as useful as possible to readers, and we ask for your help. Please take a few minutes to complete this form and return it to us in its postage-free self-mailer. (Note: Postal requirements permit use of the self-mailer for domestic U.S. mail only.) Thank you for completing and returning the survey.

1.	 farm or ranch operation Economic and demographic changes and trends Issues of public concern (water quality, food safety, etc.) Biotechnology and other cutting-edge research 	 heck all that apply.) Environmental issues and research Rural social issues and research Ag processing and new product development Economic development Ag policy and international trade Family and youth issues Faculty profiles 			
2.	N.D. Farm Research articles are generally:	Difficult to read			
3.	 Which of the following, if any, would you like to see in <i>N.D. Farm Researce</i> More photographs News briefs about Experiment Station personnel, facilities, etc. Shorter articles 	 ch? Larger type/wider margins Brief summary statement at the beginning of each article 			
4.	Read at least half the articles in each issue	 earch? (Please check one.) Scan each issue; may read an article or two of special interest Rarely or never read any article 			
5.	 What do you do with N.D. Farm Research when you have finished reading it? Pass it on Throw it away Keep it a while, then throw it away File for future use 				
6.	 5. Please check each of the following statements with which you agree. I enjoy reading <i>N.D. Farm Research</i> and look forward to receiving each issue Most of the articles are of no interest to me Overall, the articles are relevant to my interests This publication helps me stay informed about agricultural research in North Dakota I like the report-type articles written by the researchers themselves I would prefer more popularized magazine-type features <i>N.D. Farm Research</i> helps me understand the breadth of research within the N.D. Agricultural Experiment Station 				
7.	7. What would you change about N.D. Farm Research?				
8.	8. If you could tell the editor one thing concerning this publication, what would it be?				
		couse C others (how many?)			
		50-64 65+ Zip code			
Additional comments?					